

# The Sizewell C Project

# 1.3 Navigation Document

Revision: 11.0

Applicable Regulation: Regulation 5(2)(q)

PINS Reference Number: EN010012

# June 2021

Planning Act 2008 Infrastructure Planning (Applications: Prescribed Forms and Procedure) Regulations 2009





### **NOT PROTECTIVELY MARKED**

### **CONTENTS**

1	Navigation Document	1
1.1	Introduction	1
1.2	Document Categories	1
TABL	LES CONTRACTOR OF THE CONTRACT	
Table	1.1: Book 1 Application Form	2
Table	1.2: Book 2 Plans	3
Table	e 1.3: Book 3 Draft Development Consent Order	3
Table	e 1.4: Book 4 Compulsory Acquisition Information	4
Table	1.5: Book 5 Reports	4
Table	1.6: Book 6 Environmental Statement	5
Table	e 1.7: Book 7 Additional Information	6
Table	e 1.8: Book 8 Other Documents	6
PLAT	TES	
Plate	1.1: Books forming the Sizewell C Project application for development consent	2

### **APPENDICES**

Appendix A: Master Documents List - Submissions made to the Planning Inspectorate



# 1 Navigation Document

### 1.1 Introduction

- 1.1.1 This Navigation Document summarises the structure of SZC Co.'s application for development consent for the Sizewell C Project. The application was submitted on 27 May 2020 to the Planning Inspectorate (on behalf of the Secretary of State for Business, Energy and Industrial Strategy) under the Planning Act 2008 for powers to construct, operate and maintain a nuclear power station in Suffolk, Sizewell C, and associated development in the vicinity necessary to facilitate the construction or operation of the power station or to mitigate its impacts ("the Application"). The Application was accepted for examination by the Planning Inspectorate on 24 June 2020.
- 1.1.2 Since submission, a number of the original Application documents have been proposed to be revised and new documents produced. This Navigation Document charts the submission of these documents and serves as a guide to understanding the structure of the Application and the principal contents within each 'Book' of documents.
- 1.1.3 This is a live document and will be updated throughout the examination period and submitted, when updated, for each deadline.

## 1.2 Document Categories

- 1.2.1 Due to the size and scale of the Application, the Application documents have been grouped to correspond with the Planning Inspectorate's suggested categories for application documents which have been grouped into Books. There are eight different books as shown in **Plate 1.1**.
- 1.2.2 Each Book has been colour-coded as shown in Plate 1.1 and the corresponding colour is displayed in Appendix A to convey which Book it sits within. The content of each Book is described in Tables 1.1 to 1.9. The tables list out the main documents which sit in each book. They do not list out addenda or appendices. The full list of application documents including additional submission documents can be found in Appendix A. For ease of reference, the table headings correspond to those shown in Plate 1.1. Plate 1.1 is intended to convey corresponding colours and the relative scales of documentation and is not an accurate description of the actual folder design.
- 1.2.3 The master document list can be found at **Appendix A** and provides a full list of all the documents submitted to date, indicating the latest proposed revision and when each new document was submitted.



Plate 1.1: Books forming the Sizewell C Project application for development consent



Table 1.1: Book 1 Application Form

### **Book 1: Application Form**

This Book contains the **Cover Letter** (Doc Ref. 1.1), the **Application Form** (Doc Ref. 1.2) and this **Navigation Document** (Doc Ref. 1.3(<u>J</u>+)).

There are four appendices to the Cover Letter: a List of the Application Documents (Doc Ref. 1.1a), the Section 55 Application Checklist (Doc Ref. 1.1b), copies of the Section 48 Newspaper Notices (Doc Ref. 1.1c) and a Glossary (Doc Ref.1.1d(A)) which sets out the terms used in the Application.



### NOT PROTECTIVELY MARKED

### Table 1.2: Book 2 Plans

### **Book 2: Plans**

This Book contains the various plans provided in support of the Application.

The Land Plans (Doc Ref. 2.1(A)), Crown Land Plans (Doc Ref. 2.2(B)), Work Plans (Doc Ref. 2.3(C) and Access/Rights of Way Plans (Doc Ref. 2.4(C)) would form part of the Development Consent Order itself. The plans identify the following:

- Land Plans: the Order Limits which define the area within which the authorised development may be constructed, operated and maintained and the individual plots SZC Co. intends to exercise its compulsory acquisition powers over.
- Crown Land Plans: the land owned by the Crown included in the Application.
- Work Plans: the location of the work for which development consent is sought as well as any limits of deviation.
- Access/Rights of Way Plans: the location of the existing public and private rights of way that would be stopped up or diverted and any new rights of way to be provided either during construction or operation.

The other plans (Doc Ref. 2.5(A) - 2.12) consist of a set of plans and drawings (including parameter plans where appropriate) for the main development site and the off-site associated development sites.

Further detail on the design of the Sizewell C Project can be found in the **Main Development Site Design and Access Statement** (Doc Ref. 8.1) and **Associated Development Design Principles** (Doc Ref. 8.3(A)) contained in **Book 8**.

## **Table 1.3: Book 3 Draft Development Consent Order**

### **Book 3: Draft Development Consent Order**

This Book contains the **Draft Development Consent Order** (Doc Ref. 3.1(C)), the **Explanatory Memorandum** (Doc Ref. 3.2(B)), the **DCO Validation Report** (Doc Ref. 3.3(B)), and the **Draft Development Consent Order Signposting Document** (Doc Ref 3.4(B)).

The **Draft Development Consent Order** includes the legal powers and rights being applied for in order to construct, operate and maintain the Sizewell C Project. Schedule 1 includes the individual work packages which comprise the construction of the Sizewell C Project and Schedule 2 sets out the requirements that would apply in the construction, operation and maintenance of the Sizewell C Project.

The **Explanatory Memorandum** explains the purpose and effect of each provision of the **Draft Development Consent Order**. The **DCO Validation Report** has been



### **Book 3: Draft Development Consent Order**

prepared and validated in the Government Statutory Instrument template. The **Draft Development Consent Order Signposting Document** provides information on the relationships between the Works listed within the Draft Development Consent Order, controls regulating parameters for these Works and where these Works are described and assessed within Book 6, Environmental Statement.

## **Table 1.4: Book 4 Compulsory Acquisition Information**

### **Book 4: Compulsory Acquisition Information**

This Book contains compulsory acquisition information comprising the **Statement of** Reasons (Doc Ref. 4.1), Funding Statement (Doc Ref. 4.2), Book of Reference (Doc Ref. 4.3(BA)), Land Changes Plans (Doc Ref. 4.4) and Land Plans showing Proposed Land Changes (Doc Ref. 4.5). Compulsory acquisition information is required because powers of compulsory acquisition are being sought.

The **Statement of Reasons** explains why the powers of compulsory acquisition sought in the Draft Development Consent Order are necessary in order to implement the Sizewell C Project, and why there is a compelling case in the public interest to grant those powers.

The Funding Statement explains how the proposed Sizewell C Project and compulsory acquisition is planned to be funded. The Book of Reference sets out those interests over which powers of compulsory acquisition are sought.

The Schedule of Changes to the Book of Reference (Doc Ref. 4.6(A)) lists any changes to land interests or where plots have been added, removed or changed in the **Book of Reference** since submission of the Application.

### Table 1.5: Book 5 Reports

### **Book 5: Reports**

This Book contains various reports and statements that are provided in support of the Application.

The **Consultation Report** (Doc Ref. 5.1) presents the consultation activities which SZC Co. has carried out in relation to its proposals for the Sizewell C Project, the responses received to those consultation activities and how the Sizewell C Project has evolved having regard to those responses.



### **NOT PROTECTIVELY MARKED**

### **Book 5: Reports**

The **Flood Risk Assessments** (Doc Ref. 5.2(A) to 5.9) for the main development site and off-site associated developments assess all of the potential sources of flood risk and present associated mitigation measures for the Sizewell C Project.

The **Shadow Habitats Regulations Assessment Report** (Doc Ref. 5.10) contains the information necessary for the relevant authority to carry out the appropriate assessment required under the applicable habitats legislation.

The **Schedule of Other Consents, Licences and Agreements** (Doc Ref. 5.11) lists the other consents, licences and agreements which do not form part of the development consent application and which SZC Co. will apply for separately.

The **Statement of Statutory Nuisances** (Doc Ref. 5.12) explains whether the Sizewell C Project would cause any statutory nuisances.

The **Community Impact Report** (Doc Ref. 5.13) describes the assessed impacts on the communities surrounding the Sizewell C Project.

The **Equality Statement** (Doc Ref. 5.14) assesses the impact of the new and revised policies, practices and services against the requirements of the public sector equality duty.

### **Table 1.6: Book 6 Environmental Statement**

### **Book 6: Environmental Statement**

This Book contains the **Environmental Statement** which sets out the assessment of the likely significant effects of the Sizewell C Project on the environment. The **Environmental Statement** comprises:

- A Non-Technical Summary (Doc Ref. 6.1).
- Volume 1 Introduction (Doc Ref. 6.2).
- **Volume 2** contains the assessment of the main development site (Doc Ref. 6.3).
- **Volumes 3** to **9** contain the assessment of the off-site associated developments (Doc Ref. 6.4 to 6.10).
- **Volume 10** contains the assessment on project-wide, cumulative and transboundary effects (Doc Ref. 6.11).

Each volume is divided into chapters, with each covering a different topic of the assessment contained within that volume. The figures showing relevant nature



### **Book 6: Environmental Statement**

conservation and historic environment features, and accompanying assessments, can be found within the relevant topic chapters of the **Environmental Statement**.

Reports referenced in the **Environmental Statement** are provided at Doc Ref. 6.12. Additional ecology baseline survey reports are provided at Doc Ref. 6.13. An **Environmental Statement Addendum** is provided at Doc Ref. 6.14.

An illustrative view of the proposed change to the SSSI Crossing from a Western viewpoint is provided at Doc Ref. 6.15.

An Environmental Statement Signposting Document (Doc Ref. PDB-2(A)) explains how the Environmental Statement has been supplemented and changed since it was submitted in May 2020.

### Table 1.7: Book 7 Additional Information

### **Book 7: Additional Information**

This Book contains the Grid Connection Statement (Doc Ref. 7.1) and the Regulation 6 Additional Information (Doc Ref 7.2).

The **Grid Connection Statement** explains who would be responsible for designing and building the connection of the Sizewell C power station to the national electricity network. The **Regulation 6 Additional Information** identifies where the information specified in Regulation 6 of the Infrastructure Planning (Applications: Prescribed Forms and Procedure) Regulations 2009 relating to railway and highway development, harbour facilities and hazardous waste facilities can be found within the Application material. Even though the Regulation itself does not strictly apply, SZC Co. recognises that it may be helpful to the Planning Inspectorate to identify where this information can be found.

### **Table 1.8: Book 8 Other Documents**

### **Book 8: Other Documents**

This Book contains additional documents which SZC Co. is submitting in support of the Application.

The Sizewell C Project design is contained in the Main Development Site Design and Access Statement (Doc Ref. 8.1), the Outline Landscape and Ecology Management Plan (Doc Ref. 8.2(A)) and the Associated Development Design **Principles** (Doc Ref. 8.3(A)). These documents set out the design vision, principles and concepts for the Sizewell C Project as a whole and its various components.



### NOT PROTECTIVELY MARKED

### **Book 8: Other Documents**

The **Planning Statement** (Doc Ref. 8.4) explains the rationale for the Sizewell C Project and sets this in the context of the national, regional and local planning policy to enable the decision maker to form a judgement on the overall planning balance, including a consideration of the benefits of the Sizewell C Project verses its expected impacts.

The **Transport Assessment (Consolidated)** (Doc Ref. 8.5(B)) describes the process SZC Co. has followed to identify impacts on transport of the Sizewell C Project and identifies the proposed measures for managing the anticipated impacts.

The following plans provide information regarding workers and traffic:

- Traffic Incident Management Plan (Doc Ref. 8.6(A)).
- Construction Traffic Management Plan (Doc Ref. 8.7(A)).
- Construction Worker Travel Plan (Doc Ref. 8.8(A)).

The **Economic Statement** (Doc Ref. 8.9) sets out the proposed strategy for delivering the economic benefits to the local area. The appendices include the **Employment**, **Skills**, **Education and Training Strategy** (Doc Ref. 8.9A) and the **Supply Chain Engagement Strategy** (Doc Ref. 8.9B).

The **Accommodation Strategy** (Doc Ref. 8.10) sets out the proposed approach to securing accommodation in the local area for non-home-based construction workers. It sets out the demand for accommodation from non-home-based workers, the accommodation proposed as part of the associated development, the potential for worker use of existing local accommodation and measures to avoid or reduce significant effects on households and the operation of the housing markets.

The **Code of Construction Practice** (Doc Ref. 8.11(B)) details the strategies, measures and standards of work that SZC Co. and its contractors would adhere to when carrying out the construction of the Sizewell C Project. Part A relates to the whole Sizewell C Project, Part B relates to the main development site and Part C relates to the off-site associated development.

The **Mitigation Route Map** (Doc Ref. 8.12(B)) identifies the mitigation measures which are proposed and where they would be secured.

The **Sustainability Statement** (Doc Ref. 8.13) presents the overall sustainability strategy for the Sizewell C Project.



### **Book 8: Other Documents**

The Water Framework Directive Compliance Assessment Report (Doc Ref 8.14) explains how the Sizewell C Project adheres to the European Water Framework Directive.

The Combined Heat and Power Feasibility Study (Doc Ref. 8.15) determines whether combined heat and power would be technically feasible at the main development site and/or offer economic benefit to SZC Co.

The Community Safety Management Plan (Doc Ref. 8.16) presents SZC Co.'s strategy to promote community safety and cohesion throughout the Sizewell C Project.

The **Draft Deed of Obligation** (Doc Ref. 8.17(DC)) is a working draft document and sets out the draft development consent obligations. The Draft Deed of Obligation **Explanatory Memorandum** (Doc Ref. 8.20(CB)) explains the purpose and legal under-pinning of the provisions of the **Draft Deed of Obligation**.

The **Freight Management Strategy** (Doc Ref. 8.18) sets out SZC Co.'s strategy for the management of freight.

Part 1: Proposed Changes to the DCO Application – January 2021 (Doc Ref. 8.19) relates to the proposed changes that were accepted for examination on 21 April 2021.

### **Table 1.9: Examination documents**

### **Book 9: Examination Documents**

This Book contains the documents submitted by SZC Co. as part of the Examination process.



### **NOT PROTECTIVELY MARKED**

# APPENDIX A: MASTER DOCUMENTS LIST – SUBMISSIONS MADE TO THE PLANNING INSPECTORATE



Appendix A - Master Documents List - Submissions made as part of the DCO Application

		Master D	Document List - Submissions	Made to	the Planning In	spectorate	
Document No.	PINS Ref.	Document Title		Versio n	Status	Submission Date	Changes to Plans (where applicable)
Book 1: App	APP-			1	Latest	27 May 2020	
1.1	001 APP-	Cover Letter		1	Latest	27 May 2020	
1.1a	002	List of Application Docume	nts			-	
1.1b	<u>APP-</u> 003	Section 55 Application Che	ecklist	1	Latest	27 May 2020	
1.1c	<u>APP-</u> 004	Newspaper Notices		1	Latest	27 May 2020	
1.1d	APP- 005			1	Superseded	27 May 2020	
	AS-	Glossary		2	Latest	12 January 202	21
1.1d(A)	<u>106</u> <u>APP-</u>	Glossary		1	Latest	27 May 2020	
1.2	006 APP-	Application Form		1			
1.3	007	Navigation Document		·	Superseded	27 May 2020	
1.3(A)	<u>AS-</u> 008	Navigation Document		2	Superseded	16 November 2	2020
1.3(B)	<u>AS-</u> 032	Navigation Document		3	Superseded	08 December 2	2020
1.3(C)	AS- 054	Navigation Document		4	Superseded	8 January 202	
	AS-	Navigation Document		5			
1.3(D)	107 AS-	Navigation Document		6	Superseded	12 January 202	21
1.3(E)	283 PDA-	Navigation Document		7	Superseded	04 February 20	)21
1.3(F)	002 PDB-			8	Superseded	10 March 2021	
1.3(G)	002	Navigation Document			Superseded	7 April 2021	
1.3(H)	REP 1-002	Navigation Document		9	Superseded	12 May 2021	
1.3(I)	REP 2-002	Navigation Document		10	Superseded	2 June 2021	
1.3(J)	-	Navigation Document		<u>11</u>	Latest	24 June 2021	
Book 2: Plan  2.1 Land Pl							
Z. i Zara i				1	Superseded	27 May 2020	
2.1	<u>APP-</u> 008	Land Plans					
	AS-	SZC/LP/KEY_PLAN_OV	Land Plans Key Plan	2	Latest	12 January	Reflect updates to Order Limits
	<u>108</u>	ERVIEW	Overview			2021	
2.1(A)							
	<u>AS-</u> 108	SZC/LP/KEY_PLAN_1	Land Plans Key Plan 1	2	Latest	12 January 2021	Reflect updates to Order Limits
2.1(A)	100					2021	
( <i>r</i> .)	AS-	SZC/LP/KEY_PLAN_2	Land Plans Key Plan 2	2	Latest	12 January	Reflect updates to Order Limits
0.4(4)	<u>108</u>					2021	
2.1(A)	AS-	SZC/LP/KEY_PLAN_3	Land Plans Key Plan 3	1	Latest	12 January	Reflect updates to Order Limits
	<u>108</u>					2021	
2.1(A)	AS-	SZC/LP/01	Main Development Site And	2	Latest	12 January	Update sheet number to out of 28
	108		Rail	_		2021	, 12211
2.1(A)			Land Plans Sheet 1 of 28				
	<u>AS-</u> 108	SZC/LP/02	Main Development Site And Rail	2	Latest	12 January 2021	Reduction / increase to Order Limits
	100		Land Plans			2021	Littino
		SZC/LP/03	Sheet 2 of 28  Main Development Site And	2	Latest	12 January	Increase to Order Limits
2.1(A)	AS-				i	_	-
2.1(A)	<u>AS-</u> 108		Rail			2021	
2.1(A) 2.1(A)		SZC/LP/04	Rail Land Plans Sheet 3 of 28 Main Development Site And	2	Latest	2021 12 January	Update sheet number to out of 28

Building better energy together





	DUM		ter Document List - Submissions				Changes to Plans (where
Document No.	PINS Ref.	Document Title		Versio n	Status	Submission Date	applicable)
			Land Plans Sheet 4 of 28				
	<u>AS-</u> 108	SZC/LP/05	Main Development Site And Rail Land Plans	2	Latest	12 January 2021	Reduction to Order Limits
2.1(A)	AS-	SZC/LP/06	Sheet 5 of 28  Main Development Site And	2	Latest	12 January	Update sheet number to out of 2
2.1(A)	<u>108</u>	32C/LF/00	Rail Land Plans Sheet 6 of 28	2	Latest	2021	Opdate sheet number to out of 2
	<u>AS-</u> 108	SZC/LP/07	Main Development Site And Rail Land Plans	2	Latest	12 January 2021	Update sheet number to out of 2
2.1(A)	<u>AS-</u> 108	SZC/LP/08	Sheet 7 of 28  Main Development Site And Rail	2	Latest	12 January 2021	Update sheet number to out of 2
2.1(A)	AS-	SZC/LP/09	Land Plans Sheet 8 of 28 Main Development Site And	2	Latest	12 January	Update sheet number to out of 2
2.1(A)	108	070# 5/40	Rail Land Plans Sheet 9 of 28			2021	
0.4(4)	<u>AS-</u> 108	SZC/LP/10	Main Development Site And Rail Land Plans	2	Latest	12 January 2021	Reduction to Order Limits
2.1(A)	<u>AS-</u> 108	SZC/LP/11	Sheet 10 of 28 Sports Facilities Land Plans Sheet 11 of 28	2	Latest	12 January 2021	Update sheet number to out of 2
2.1(A) 2.1(A)	<u>AS-</u> 108	SZC/LP/12	Fen Meadow (Halesworth) Land Plans Sheet 12 of 28	2	Latest	12 January 2021	Increase to Order Limits
2.1(A)	<u>AS-</u> 108	SZC/LP/13	Fen Meadow (Benhall) Land Plans Sheet 13 of 28	2	Latest	12 January 2021	Increase to Order Limits
2.1(A)	<u>AS-</u> 108	SZC/LP/14	Marsh Harrier Habitat Land Plans Sheet 14 of 28	2	Latest	12 January 2021	Increase to Order Limits
2.1(A)	<u>AS-</u> 108	SZC/LP/15	Northern Park and Ride Land Plans Sheet 15 of 28	2	Latest	12 January 2021	Reduction to Order Limits
2.1(A)	<u>AS-</u> 108	SZC/LP/16	Southern Park and Ride Land Plans Sheet 16 of 28	2	Latest	12 January 2021	Reduction to Order Limits
2.1(A)	<u>AS-</u> 108	SZC/LP/17	Two Village Bypass Land Plans Sheet 17 of 28	2	Latest	12 January 2021	Increase to Order Limits
2.1(A)	<u>AS-</u> 108	SZC/LP/18	Two Village Bypass Land Plans Sheet 18 of 28	2	Latest	12 January 2021	Increase to Order Limits
2.1(A)	<u>AS-</u> 108	SZC/LP/19	Sizewell Link Road Land Plans Sheet 19 of 28	2	Latest	12 January 2021	Increase to Order Limits
2.1(A)	<u>AS-</u> 108	SZC/LP/20	Sizewell Link Road Land Plans Sheet 20 of 28	2	Latest	12 January 2021	Increase to Order Limits
2.1(A)	<u>AS-</u> 108	SZC/LP/21	Sizewell Link Road Land Plans Sheet 21 of 28	2	Latest	12 January 2021	Reduction / increase to Order Limits
2.1(A)	<u>AS-</u> 108	SZC/LP/22	Sizewell Link Road Land Plans Sheet 22 of 28	2	Latest	12 January 2021	Reduction / increase to Order Limits
(/ \/	<u>AS-</u> 108	SZC/LP/23	Freight Management Facility Land Plans	2	Latest	12 January 2021	Update sheet number to out of 2
2.1(A)	<u>AS-</u> 108	SZC/LP/24	Sheet 23 of 28  Yoxford Roundabout Land Plans	2	Latest	12 January 2021	Reduction to Order Limits
2.1(A)	AS- 108	SZC/LP/25	Sheet 24 of 28 A12/B1119 Junction at Saxmundham	2	Latest	12 January 2021	Reduction to Order Limits

Building better energy together



		Mastor F	Oocument List - Submissions	Made to	the Planning In	spoctorato	
Document	PINS	Master L	ocument List - Submissions	Versio	me Flamming in	Submission	Changes to Plans (where applicable)
No.	Ref.	Document Title		n	Status	Date	
2.1(A)	<u>AS-</u> 108	SZC/LP/26	A1094/B1069 South of Knodishall Land Plans Sheet 26 of 28	2	Latest	12 January 2021	Reduction to Order Limits
2.1(A)	<u>AS-</u> 108	SZC/LP/27	A12/A144 South of Bramfield Land Plans Sheet 27 of 28	2	Latest	12 January 2021	Update sheet number to out of 28
2.1(A)	<u>AS-</u> 108	SZC/LP/28	Fen Meadow (Pakenham) Land Plans Sheet 28 of 28	1	Latest	12 January 2021	New Scheme
2.2 Crown	Land P	lans					
2.2	<u>APP-</u> 009	Crown Land Plans		1	Superseded	27 May 2020	
2.2(A)	<u>AS-</u> 109	Crown Land Plans		1	Superseded	27 May 2020	
2.2(B)	REP 2-003	SZC/CP/KEY_PLAN	Crown Land Plans – Key Plan	3	Latest	2 June 2021	Reflect updates to Order Limits
. ,	REP		Crown Land Plans – Sheet		Latest		
2.2(B)	<u>2-003</u>	SZC/CP/01	1 of 5	3		2 June 2021	Sheet number amendment
2.2(B)	<u>REP</u> 2-003	SZC/CP/02	Crown Land Plans – Sheet 2 of 5	3	Latest	2 June 2021	Sheet number amendment
2.2(B)	<u>REP</u> 2-003	SZC/CP/03	Crown Land Plans – Sheet 3 of 5	3	Latest	2 June 2021	Sheet number amendment
2.2(B)	<u>REP</u> 2-003	SZC/CP/04	Crown Land Plans – Sheet 4 of 5	3	Latest	2 June 2021	Sheet number amendment
2.2(B)	REP 2-003	SZC/CP/05	Crown Land Plans – Sheet 5 of 5	3	Latest	2 June 2021	Sheet number amendment
2.3 Works			0 0 0			2 04110 2021	
2.3	<u>APP-</u> 010	Works Plans – Part 1 of 3		1	Superseded	27 May 2020	
2.3(A)	<u>AS-</u> 110	Works Plans – Part 1 of 3		2	Superseded	12 January 2021	
2.3(B)	<u>AS-</u> 284	Works Plans – Part 1 of 3		3	Superseded	4 February 2021	
2.3(C)	REP 2-004 REP	SZC-SZ0204-XX-000- DRW-100479 SZC-SZ0204-XX-000-	Works Plans Overview	2	Latest Latest	12 January 2021 12 January	Reflect updates to Order Limits  Reflect updates to Order Limits
2.3(C)	2-004 REP	DRW-100480 SZC-SZ0204-XX-000-	Works Plans Key Plan 1	2	Latest	2021 12 January	Reflect updates to Order Limits
2.3(C)	2-004 REP	DRW-100481 SZC-SZ0204-XX-000-	Works Plans Key Plan 2	2	Latest	2021 27 May 2020	Reflect updates to Order Limits
2.3(C)	2-004	DRW-100514	Works Plans Key Plan 3	1			
2.3 Works	Plans P	Part 2					
2.3	<u>APP-</u> 011	Works Plans - Part 2 of 3		1	Superseded	27 May 2020	
2.3(A)	<u>AS-</u> 111	Works Plans - Part 2 of 3		2	Superseded	12 January 2021	
2.3(B)	AS- 285	Works Plans - Part 2 of 3		3	Superseded	4 February 2021	
2.3(C)	REP 2-005	SZ/WP/01	Main Development Site & Rail Works Plans - Key Plan	3	Latest	2 June 2021	Updated to include corrections to Work Areas 1B and 4B so they align with design plans for approval
2.3(C)	REP 2-005	SZ/WP/02	Main Development Site & Rail Works Plans - Key Plan	2	Latest	12 January 2021	No change
	REP 2-005		Main Development Site & Rail Works Plans - Sheet 1		Latest		Updated to include corrections to Work Areas 1B and 4B so they align with design plans for
2.3(C)	REP 2-005	SZ/WP/03	of 28  Main Development Site & Rail Works Plans - Sheet 2	4	Latest	2 June 2021	approval Updated to include corrections to Work Areas 1B and 4B so they
2.3(C)		SZ/WP/04	of 28	4		2 June 2021	edfeneray com

Building better energy together



# NOT PROTECTIVELY MARKED

		Master [	Oocument List - Submissions	Made to	the Planning In	spectorate	
		Widster L	ocument List - Submissions		ine Flamming in		Changes to Plans (where
Document No.	PINS Ref.	Document Title		Versio	Status	Submission Date	applicable)
NO.	Kei.	Document Title		n	Status	Date	align with design plans for
							approval
	REP		Main Davelanment Site 9		Latest	4 February	No change
	<u>2-005</u>		Main Development Site & Rail Works Plans - Sheet 3			2021	
2.3(C)	REP	SZ/WP/05	of 28	3	Latest	4 February	No change
	2-005		Main Development Site & Rail Works Plans - Sheet 4		Latest	2021	No change
2.3(C)		SZ/WP/06	of 28	3			
	<u>REP</u> 2-005		Main Development Site &		Latest	12 January 2021	No change
2.3(C)		SZ/WP/07	Rail Works Plans - Sheet 5 of 28	2			
	REP		Main Development Site &		Latest	12 January	No change
0.0(0)	<u>2-005</u>	07/MD/00	Rail Works Plans - Sheet 6	0		2021	
2.3(C)	REP	SZ/WP/08	of 28	2	Latest	4 February	No change
	2-005		Main Development Site & Rail Works Plans - Sheet 7			2021	
2.3(C)	REP	SZ/WP/09	of 28	3	Latest	2 June 2021	Updated to include corrections to
	2-005		Main Development Site &		Latest	2 34116 2021	Work Areas 1B and 4B so they
2.3(C)		SZ/WP/10	Rail Works Plans - Sheet 8 of 28	4			align with design plans for approval
	REP		Main Development Site &		Latest	12 January	No change
0.0(0)	<u>2-005</u>	07/1/0/10	Rail Works Plans - Sheet 9			2021	
2.3(C)	REP	SZ/WP/12	of 28	2	Latest	12 January	No change
	<u>2-005</u>		Main Development Site & Rail Works Plans - Sheet 10			2021	
2.3(C)	DED	SZ/WP/13	of 28	2	Latast	40 Januari	No change
2.3(C)	<u>REP</u> 2-005	SZ/WP/14	Sports Facilities Works Plans - Sheet 11 of 28	2	Latest	12 January 2021	No change
	REP		Fen Meadow - Halesworth	_	Latest	12 January	No change
0.0(0)	<u>2-005</u>	07/MD/45	Works Plans - Sheet 12 of	0		2021	
2.3(C)	REP	SZ/WP/15	5 an Maradawa Bankall	2	Latest	12 January	No change
	<u>2-005</u>		Fen Meadow - Benhall Works Plans - Sheet 13 of			2021	
2.3(C)	REP	SZ/WP/16	28	2	Latest	12 January	No change
	2-005		Marsh Harrier Habitat Works Plans - Sheet 14 of		Latest	2021	TWO change
2.3(C)		SZ/WP/17	28	2			
2.3 Works	Plans P	Part 3 □		1	Superseded	27 May 2020	
	APP-			'	Caperocaca	27 Way 2020	
2.3	012	Works Plans - Part 3 of 3		_	Comment	40.1-	
	40			2	Superseded	12 January 2021	
2.3(A)	<u>AS-</u> 112	Works Plans - Part 3 of 3					
				3	Superseded	4 February 2021	
2.3(B)	<u>AS-</u> 286	Works Plans - Part 3 of 3				2021	
2.0(D)	REP	Tono Fiano Faito oi o	Northern Park and Ride		Latest	4 February	No change
0.0(0)	<u>2-006</u>	SZC-SZ0204-XX-000-	Works Plans - Sheet 15 of	_		2021	
2.3(C)	REP	DRW-100250	Southown Dodg And Dide	3	Latest	4 February	No change
	2-006	SZC-SZ0204-XX-000-	Southern Park And Ride Works Plans - Sheet 16 of			2021	
2.3(C)	REP	DRW-100251	28	3	Latest	4 February	No change
	<u>2-006</u>	SZC-SZ0204-XX-000-	Two Village Bypass Works		Laiesi	2021	I NO Griange
2.3(C)		DRW-100252	Plans - Sheet 17 of 28	3			
	<u>REP</u> 2-006				Latest	4 February 2021	No change
2.3(C)		SZC-SZ0204-XX-000- DRW-100462	Two Village Bypass Works Plans - Sheet 18 of 28	3			
2.5(0)	1	DIXVV-10040Z	1 Ialis - Olicet 10 01 20	<u> </u>	l	1	1

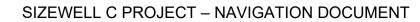
Building better energy together



# NOT PROTECTIVELY MARKED

		Master D	ocument List - Submissions	Made to t	he Planning In	spectorate	
Document	PINS		ocument List - oubilissions	Versio		Submission	Changes to Plans (where applicable)
No.	Ref.	Document Title		n	Status Latest	Date 4 February	No change
2.3(C)	2-006	SZC-SZ0204-XX-000- DRW-100253	Sizewell Link Road Works Plans - Sheet 19 of 28	3	Lutot	2021	The change
	REP 2-006	SZC-SZ0204-XX-000-	Sizewell Link Road Works		Latest	4 February 2021	No change
2.3(C)		DRW-100254	Plans - Sheet 20 of 28	3			
2.3(C)	<u>REP</u> <u>2-006</u>	SZC-SZ0204-XX-000- DRW-100255	Sizewell Link Road Works Plans - Sheet 21 of 28	3	Latest	4 February 2021	No change
2 3(C)	REP 2-006	SZC-SZ0204-XX-000- DRW-100484	Sizewell Link Road Works Plans - Sheet 22 of 28	3	Latest	4 February 2021	No change
2.3(C)	REP 2-006	SZC-SZ0204-XX-000-	Fright Management Facility	3	Latest	4 February 2021	No change
2.3(C)	<u>REP</u> 2-006	DRW-100261	Works Plan Sheet 23 of 28	3	Latest	4 February 2021	No change
2.3(C)		SZC-SZ0204-XX-000- DRW-100256	Yoxford roundabout Works Plan- Sheet 24 of 28	3			
0.0(0)	<u>REP</u> 2-006	SZC-SZ0204-XX-000-	A12 / B1119 Junction at Saxmundham Works Plans		Latest	12 January 2021	No change
2.3(C)	REP 2-006	DRW-100260	- Sheet 25 of 28	2	Latest	12 January 2021	No change
2.3(C)	<u>2-006</u>	SZC-SZ0204-XX-000- DRW-100258	A1094 / B1069 Junction South Of Knodishall Works Plans - Sheet 26 of 28	2		2021	
	<u>REP</u> 2-006	SZC-SZ0204-XX-000-	A12 / A144 Junction South Of Bramfield Works Plans -		Latest	4 February 2021	No change
2.3(C)	<u>REP</u> 2-006	DRW-100259	Sheet 27 of 28  Fen Meadow - Pakenham	3	Latest	4 February 2021	Removed new or altered points of access
2.3(C)		SZ/WP/18	Works Plans - Sheet 28 of 28	3			
, ,	of Way	and Access Plans					
2.4	<u>APP-</u> 013	Access and Rights of Way	Plans	1	Superseded	27 May 2020	
2.4(A)	AS- 013	Access and Rights of Way		2	Superseded	16 November 2020	
2.4(B)	AS- 113	Access and Rights of Way		3	Superseded	12 January 2021	
2.4(C)	<u>REP</u> 2-007	SZC-SZ0204-XX-000- DRW-100471	Rights of Way Plans Overview	2	Latest	12 January 2021	Reflect updates to Order Limits
2.4(C)	REP 2-007	SZC-SZ0204-XX-000- DRW-100485	Rights of Way Key Plan 1	2	Latest	12 January 2021	Reflect updates to Order Limits
2.4(C)	REP 2-007	SZC-SZ0204-XX-000- DRW-100486	Rights of Way Key Plan 2	2	Latest	12 January 2021	Reflect updates to Order Limits
2.4(C)	REP 2-007	SZC-SZ0704-XX-000- DRW-100513	Rights of Way Key Plan 3	1	Latest	12 January 2021	New Plan
2.4(C)	<u>REP</u> 2-007		Main Development Site and		Latest	12 January 2021	Reflect updates to Order Limits  Clarification on footpath status
2.4(C)	REP	SZC-SZ0204-XX-000- DRW-100342	Rail Rights of Way Plans - Sheet 1 of 28	2	Latest	12 January	Reflect updates to Order Limits
2.4(0)	<u>2-007</u>				Latest	12 January 2021	Clarification on footpath status
			Main Development Site and				Inclusion of new footpath link between Aldhurst Farm and Kenton Hills
		SZC-SZ0204-XX-000- DRW-100344	Rail Rights of Way Plans - Sheet 2 of 28	3			

Building better energy together





			Document List - Submissions		nspectorate	Changes to Plans (where	
Document	PINS			Versio	01.1	Submission	applicable)
No. 2.4(C)	Ref. REP	Document Title		n	Status Latest	Date 12 January	Reflect updates to Order Limits
2.1(0)	2-007	SZC-SZ0204-XX-000-	Main Development Site and Rail Rights of Way Plans -		Zatoot	2021	Clarification on footpath status
		DRW-100346	Sheet 3 of 28	2			
2.4(C)	REP				Latest	12 January	Reflect updates to Order Limits
	<u>2-007</u>	SZC-SZ0204-XX-000- DRW-100343	Main Development Site and Rail Rights of Way Plans - Sheet 4 of 28	2		2021	Clarification on footpath status
2.4(C)	REP	D11111-1000-10	Check 4 of 20		Latest	12 January	Reflect updates to Order Limits
. ,	2-007	SZC-SZ0204-XX-000- DRW-100347	Main Development Site and Rail Rights of Way Plans - Sheet 5 of 28	2		2021	Clarification on footpath status
2.4(C)	REP				Latest	2 June 2021	Updated key
	2-007	SZC-SZ0204-XX-000- DRW-100345	Main Development Site and Rail Rights of Way Plans - Sheet 6 of 28	3			
2.4(C)	REP				Latest	12 January	Reflect updates to Order Limits
	<u>2-007</u>	SZC-SZ0204-XX-000- DRW-100357	Main Development Site and Rail Rights of Way Plans - Sheet 7 of 28			2021	Clarification on footpath status
2.4(C)	REP	DRW-100357	Sheet 7 of 26	2	Latest	12 January	Reflect updates to Order Limits
(0)	2-007	SZC-SZ0204-XX-000-	Main Development Site and Rail Rights of Way Plans -			2021	Clarification on footpath status
2.4(C)	REP	DRW-100358	Sheet 8 of 28	2	Latest	12 January	Reflect updates to Order Limits
2. 1(0)	2-007	SZC-SZ0204-XX-000-	Main Development Site and Rail Rights of Way Plans -		Latoot	2021	Clarification on footpath status
2.4(C)	REP	DRW-100359	Sheet 9 of 28	2	Latest	12 January	Reflect updates to Order Limits
2.4(0)	2-007	SZC-SZ0204-XX-000- DRW-100360	Main Development Site and Rail Rights of Way Plans - Sheet 10 of 28	2	Latest	2021	Clarification on footpath status
2.4(C)	<u>REP</u> 2-007	SZC-SZ0204-XX-000- DRW-100418	Sports Facilities Rights of Way Plans - Sheet 11 of 28	2	Latest	12 January 2021	Update drawing number to out of 28
2.4(C)	<u>REP</u> 2-007	SZC-SZ0204-XX-000-	Fen Meadow (Halesworth) Rights of Way Plans - Sheet		Latest	12 January 2021	Update drawing number to out o
		DRW-100483	12 of 28	2			28
2.4(C)	REP 2-007		Fen Meadow (Benhall)		Latest	12 January 2021	
		SZC-SZ0204-XX-000- DRW-100417	Rights of Way Plans - Sheet 13 of 28	2			Update drawing number to out of 28
2.4(C)	REP 2-007	SZC-SZ0204-XX-000- DRW-100419	Marsh Harrier Habitat Rights of Way Plans - Sheet 14 of 28	2	Latest	12 January 2021	Update drawing number to out of 28
2.4(C)	REP 2-007				Latest	12 January 2021	<ul> <li>Minor reduction to the Order Limits due to a mapping/boundary discrepancy and design refinement.</li> </ul>
		SZC-SZ0204-XX-000- DRW-100334	Northern Park and Ride Rights of Way Plans - Sheet 15 of 28	2			Update drawing numbe to out of 28     Clarification on footpath status
2.4(C)	<u>REP</u> 2-007		Southern Park and Ride		Latest	12 January 2021	<ul> <li>Reduction due to review of landowership boundaries and design development.</li> <li>Update drawing numbe to out of 28</li> </ul>
		SZC-SZ0204-XX-000- DRW-100335	Rights of Way Plans - Sheet 16 of 28	2			<ul> <li>Clarification on footpath status</li> </ul>



# NOT PROTECTIVELY MARKED

		Master	Document List - Submissions	Made to	the Planning In	spectorate	
Document No.	PINS Ref.	Document Title		Versio	Status	Submission Date	Changes to Plans (where applicable)
2.4(C)	REP	Document Title	Two Village Bypass Rights	n	Latest	2 June 2021	
, ,	<u>2-007</u>	SZC-SZ0204-XX-000-	of Way Plans - Sheet 17 of				
2.4(C)	REP	DRW-100336	28	3	Latest	12 January	Rectify an error in the legend  • Change in Order Limits to
2. <del>4</del> (U)	2-007	SZC-SZ0204-XX-000- DRW-100337	Two Village Bypass Rights of Way Plans - Sheet 18 of 28	3	Latest	2021	<ul> <li>Change in Order Limits to reflect latest design</li> <li>Clarification on footpath status</li> <li>Update drawing number to out of 28</li> <li>Inclusion of footpath diversion around Walk Barn Farm</li> </ul>
2.4(C)	REP				Latest	12 January	Change in Order Limits to
	2-007	SZC-SZ0204-XX-000- DRW-100338	Sizewell Link Road Rights of Way Plans - Sheet 19 of 28	2		2021	reflect latest design  Clarification on private means of access  Clarification on footpath status  Update drawing number to out of 28  Change to permanent footpath diversions to reflect latest design
2.4(C)	REP				Latest	12 January	Change in Order Limits to
	2-007	SZC-SZ0204-XX-000-	Sizewell Link Road Rights of Way Plans - Sheet 20 of			2021	reflect latest design  Clarification on footpath status  Update drawing number to out of 28  Change to permanent footpath diversions to
2.4(C)	REP	DRW-100339	28	3	Latest	12 January	reflect latest design
2.4(C)	2-007	SZC-SZ0204-XX-000- DRW-100340	Sizewell Link Road Rights of Way Plans - Sheet 21 of 28	3		12 January 2021	<ul> <li>Change in Order Limits to reflect latest design</li> <li>Clarification on private means of access</li> <li>Clarification on footpath status</li> <li>Update drawing number to out of 28</li> <li>Change to permanent footpath diversions to reflect latest design</li> </ul>
2.4(C)	<u>REP</u> 2-007	SZC-SZ0204-XX-000- DRW-100341	Sizewell Link Road Rights of Way Plans - Sheet 22 of 28	3	Latest	12 January 2021	<ul> <li>Change in Order Limits to reflect latest design</li> <li>Inclusion of permanent footpath diversion on northern side of Sizewell Link Road east of Moat Road</li> <li>Clarification on footpath status</li> <li>Update drawing number to out of 28</li> <li>Change to permanent footpath diversions to reflect latest design</li> </ul>
2.4(C)	REP				Latest	12 January	No change to Order
	<u>2-007</u>	SZC-SZ0204-XX-000- DRW-100354	Freight Management Facility Rights of Way Plans - Sheet 23 of 28	2		2021	Limits.  Update drawing number to out of 28
2.4(C)	REP 2-007		Yoxford Roundabout Rights		Latest	12 January 2021	<ul> <li>Reduction due to landownership boundaries.</li> <li>Update drawing number to out of 28</li> </ul>
		SZC-SZ0204-XX-000- DRW-100348	of Way Plans - Sheet 24 of 28	2			Clarification on footpath status



		Master I	Document List - Submissions	Made to	the Planning In	snectorate	
Document No.	PINS Ref.	Document Title	occument List - Submissions	Versio	Status	Submission Date	Changes to Plans (where applicable)
2.4(C)	REP 2-007	SZC-SZ0204-XX-000- DRW-100353	A12/B1119 Junction at Saxmundham Rights of Way Plans - Sheet 25 of 28	2	Latest	12 January 2021	<ul> <li>Minor reduction to the Order Limits due to a mapping/ boundary discrepancy.</li> <li>Update drawing number to out of 28</li> </ul>
2.4(C)	REP 2-007	SZC-SZ0204-XX-000- DRW-100350	A1094/B1069 Junction South of Knodishall Rights of Way Plans - Sheet 26 of 28	2	Latest	12 January 2021	<ul> <li>Minor reduction to the         Order Limits due to a             mapping/boundary             discrepancy.     </li> <li>Update drawing number         to out of 28     </li> </ul>
2.4(C)	REP 2-007	SZC-SZ0204-XX-000- DRW-100352	A12 / A144 Junction South of Bramfield Rights of Way Plans - Sheet 27 of 28	2	Latest	12 January 2021	<ul> <li>No change to Order Limits.</li> <li>Update drawing number to out of 28</li> </ul>
2.4(C)	<u>REP</u> 2-007	SZC-SZ0704-XX-000- DRW-100355	Pakenham Fen Meadow Rights of Way Plans - Sheet 28 of 28	1	Latest	12 January 2021	New Scheme
2.5 Main D	evelopr APP-	nent Site Rail Plans – Pl ∣	ans For Approval	1	Superseded	27 May 2020	
2.5	016	Main Development Site Ra	il Plans For Approval	·	·	•	
2.5(A)	<u>AS-</u> 121	Main Development Site Ra		2	Superseded	12 January 2021	Corrected the titles of the discussion
2.5(B)	<u>REP</u> 2-010	SZC-SZ0100-XX-000- DRW-100102	Main Development Site Temporary Construction Area Key Plan	3	Latest	2 June 2021	Corrected the titles of the drawing to provide clarity.
2.5(B)	<u>REP</u> 2-010	SZC-EW0103-XX-000- DRW-100017	Main Development Site Temporary Construction Area Proposed General Arrangement Sheet 1 of 4	3	Latest	2 June 2021	Corrected the titles of the drawing to provide clarity.
2.5(B)	<u>REP</u> 2-010	SZC-EW0103-XX-000- DRW-100018	Main Development Site Temporary Construction Area Proposed General Arrangement Sheet 2 of 4	3	Latest	2 June 2021	Corrected the titles of the drawing to provide clarity.
2.5(B)	<u>REP</u> 2-010	SZC-EW0103-XX-000- DRW-100019	Main Development Site Temporary Construction Area Proposed General Arrangement Sheet 3 of 4	3	Latest	2 June 2021	Corrected the titles of the drawing to provide clarity.
2.5(B)	REP 2-010	SZC-EW0103-XX-000- DRW-100020	Main Development Site Temporary Construction Area Proposed General Arrangement Sheet 4 of 4	3	Latest	2 June 2021	Corrected the titles of the drawing to provide clarity.
2.5(B)	REP 2-010	SZC-EW0103-XX-000- DRW-100021	Land East of Eastlands Industrial Estate - Proposed General Arrangement	3	Latest	2 June 2021	Corrected the titles of the drawing to provide clarity.
` '		nent Site Highway Plans	for approval				
2.5	<u>APP-</u> 014	Main Development Site High		1	Superseded	27 May 2020	
2.5(A)	AS- 119 AS-	SZC-SZ0204-XX-000- DRW-100504	Main Development Site Highway Works - Key Plan Main Development Site	2	Latest Latest	12 January 2021 12 January	Reflect updates to Order Limits
2.5(A)	119	SZC-SZ0204-XX-000- DRW-100000	Highway Works Proposed General Arrangement - Sheet 1 of 9	2		2021	Adjustment to highway/ visibility splays
2.5(A)	<u>AS-</u> 119	SZC-SZ0204-XX-000- DRW-100104	Main Development Site Highway Works Proposed General Arrangement - Sheet 2 of 9	2	Latest	12 January 2021	Adjustment to highway/ visibility splays
2.5(A)	<u>AS-</u> 119	SZC-SZ0204-XX-000- DRW-100105	Main Development Site Highway Works Proposed General Arrangement - Sheet 3 of 9	2	Latest	12 January 2021	Reflect updates to Order Limits / adjustments to recycle centre access
2.5(A)	<u>APP-</u> 014	SZC-SZ0204-XX-000- DRW-100106	Main Development Site Highway Works Proposed General Arrangement - Sheet 4 of 9	1	Latest	27 May 2020	No change
	<u>APP-</u> 014	SZC-SZ0204-XX-000-	Main Development Site Highway Works Proposed General Arrangement -	·	Latest	27 May 2020	
2.5(A)		DRW-100110	Sheet 5 of 9	1			No change edfenergy.com

Building better energy together



# NOT PROTECTIVELY MARKED

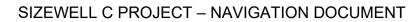
		Master	Document List - Submissions	Made to	the Planning In	snectorate	
		Waster	Document List - Subinissions				Changes to Plans (where
Document	PINS	D		Versio	01-1	Submission	applicable)
No.	Ref.	Document Title	Main Development Site	n	Status Latest	Date	
			Highway Works Proposed		Latest		Reflect updates to Order Limits /
	AS-	SZC-SZ0204-XX-000-	General Arrangement -			12 January	adjustments to bridleway
2.5(A)	<u>119</u>	DRW-100111	Sheet 6 of 9	2		2021	crossings
			Main Development Site		Latest		
	APP-	SZC-SZ0204-XX-000-	Highway Works Proposed General Arrangement -				
2.5(A)	014	DRW-100114	Sheet 7 of 9	1		27 May 2020	No change
			Main Development Site		Latest		
			Highway Works Proposed				
2.5(4)	<u>AS-</u>	SZC-SZ0204-XX-000-	General Arrangement -			12 January	Reflect updates to Order Limits /
2.5(A)	<u>119</u>	DRW-100160	Sheet 8 of 9  Main Development Site	2	Latest	2021	footpath widening
			Highway Works Proposed		Latest		
	APP-	SZC-SZ0204-XX-000-	General Arrangement -				
2.5(A)	014	DRW-100158	Sheet 9 of 9	1		27 May 2020	No change
2.5 Main D	evelopi	ment Site Highway Plan	s not for approval				
		T					
	APP-	Main Development Site H	ighway Plans - Plans For	1	Superseded	27 May 2020	
2.5	<u>015</u>	Approval					Definition 1 C 1 1 1 1 1 1 1 1 1 1 1 1 1 1 1 1 1
	٨٥	SZC-SZ0204-XX-000-	Main Davidonment Site		Latest	12 January	Reflect updates to Order Limits /
2.5(A)	<u>AS-</u> 116	DRW-100497	Main Development Site - Key Plan	2		12 January 2021	adjustments to recycle centre access
2.0(/ ()	110	D1444 100-101	Main Development Site		Latest	2021	40000
			Main Site Access				
	APP-	SZC-SZ0204-XX-000-	Roundabout Existing Site				
2.5(A)	<u>015</u>	DRW-100487	Plan - Sheet 1 of 22	1		27 May 2020	No change
	<u>AS-</u> 116		Main Development Site Main Site Access		Latest	12 January 2021	Reflect updates to Order Limits.
	110	SZC-SZ0204-XX-000-	Roundabout Drainage Plan			2021	Adjustment to highway/
2.5(A)		DRW-100488	- Sheet 2 of 22	2			visibility splays
	AS-		Main Development Site		Latest	12 January	, , ,
	<u>116</u>		Main Site Access			2021	
		SZC-SZ0204-XX-000-	Roundabout Proposed Lighting Plan - Sheet 3 of				Reflect updates to Order Limits. Adjustment to highway/
2.5(A)		DRW-100489	22	2			visibility splays
2.0(/ t/	APP-	21111 100100	Main Development Site	_	Latest	27 May 2020	The same of the sa
	015		Main Site Access			-	
		070 070004 VV 000	Roundabout Existing				
2.5(A)		SZC-SZ0204-XX-000- DRW-100002	Utilities Layout and Diversions - Sheet 4 of 22	1			No change
2.3(A)	APP-	DKVV-100002	Main Development Site	1	Latest	27 May 2020	No change
	015		Main Site Access		24.001		
			Roundabout Proposed				
0.5(4)		SZC-SZ0204-XX-000-	Vertical Profiles - Sheet 5 of				
2.5(A)	APP-	DRW-100001	22 Main Development Site	1	Latest	27 May 2020	No change
	015	SZC-SZ0204-XX-000-	Lover's Lane Existing Site		Latest	27 May 2020	
2.5(A)	2.0	DRW-100495	Plan - Sheet 6 of 22	1			No change
, ,	AS-		Main Development Site		Latest	12 January	
	<u>116</u>	070 070004 \04 000	Lover's Lane Proposed			2021	Reflect updates to Order Limits /
2.5(A)		SZC-SZ0204-XX-000- DRW-100498	Drainage Plan - Sheet 7 of 22	2			adjustment to recycle centre
2.5(A)	AS-	DIXVV-100430	Main Development Site		Latest	12 January	access
	116		Lover's Lane Proposed		Latoot	2021	Reflect updates to Order Limits /
		SZC-SZ0204-XX-000-	Lighting Plan - Sheet 8 of				adjustment to recycle centre
2.5(A)		DRW-100501	22	2		40.1	access
	AS-		Main Development Site		Latest	12 January	Pofloat undates to Order Limite /
	<u>116</u>	SZC-SZ0204-XX-000-	Lover's Lane Existing Utilities Layout and			2021	Reflect updates to Order Limits / adjustment to recycle centre
2.5(A)		DRW-100107	Diversions - Sheet 9 of 22	2			access
` '	AS-		Main Development Site		Latest		
	<u>116</u>		Lover's Lane Recycle				Definition of the second
		\$7C_\$70204 VV 000	Centre Left Turn Lane and			12 Januari	Reflect updates to Order Limits /
2.5(A)		SZC-SZ0204-XX-000- DRW-100112	Pegasus Crossing - Sheet 10 of 22	2		12 January 2021	adjustment to recycle centre access
2.0(八)		51111 100112	Main Development Site		Latest	2021	433300
			Sandy Lane Temporary				
			Road Proposed General				
0.5/4\	<u>APP-</u>	SZC-SZ0204-XX-000-	Arrangement - Sheet 11 of			27 May 2000	No change
2.5(A)	<u>015</u>	DRW-100472	22	1		27 May 2020	No change

Building better energy together



		Mactor I	Document List - Submissions	Mado to	the Planning In	snectorate	
Document No.	PINS Ref.	Document Title	Socument List - Submissions	Versio	Status	Submission Date	Changes to Plans (where applicable)
NO.	Kel.	Document Title	Main Development Site	n	Latest	Date	
			Lover's Lane Highway				
0.5(4)	AS-	SZC-SZ0204-XX-000-	Works Cross Sections, Key			12 January	
2.5(A)	116 APP-	DRW-100496	Plan - Sheet 12 of 22  Main Development Site	2	Latest	2021 27 May 2020	Reflect updates to Order Limits
	015		Lover's Lane Highway		Latest	27 Way 2020	
		SZC-SZ0204-XX-000-	Works Cross Sections -				
2.5(A)	ADD	DRW-100171	Sheet 13 of 22	1	Latast	27 May 2020	No change
	<u>APP-</u> 015		Main Development Site Lover's Lane Highway		Latest	27 May 2020	
	010	SZC-SZ0204-XX-000-	Works Cross Sections -				
2.5(A)		DRW-100172	Sheet 14 of 22	1			No change
	APP-		Main Development Site		Latest	27 May 2020	
	<u>015</u>	SZC-SZ0204-XX-000-	Lover's Lane Highway Works Cross Sections -				
2.5(A)		DRW-100173	Sheet 15 of 22	1			No change
	APP-		Main Development Site		Latest	27 May 2020	
	<u>015</u>	SZC-SZ0204-XX-000-	Valley Road Proposed				
2.5(A)		DRW-100508	Access Existing Site Plan - Sheet 16 of 22	1			No change
,,	APP-		Main Development Site	<u> </u>	Latest	27 May 2020	
	015	070 0700	Valley Road Proposed			_	
2.5(4)		SZC-SZ0204-XX-000-	Access Drainage Plan - Sheet 17 of 22	1			No shange
2.5(A)		DRW-100509	Main Development Site	1	Latest		No change
			Valley Road Proposed				
			Access Existing Utilities				
2.5(A)	<u>AS-</u> 116	SZC-SZ0204-XX-000- DRW-100163	Layout and Diversions - Sheet 18 of 22	2		12 January 2021	Reflect updates to Order Limits / footpath widening
2.5(A)	APP-	DRW-100163	Main Development Site		Latest	27 May 2020	Tootpatri wideriing
	015		King George's Avenue			2	
			Proposed Site Access				
2.5(4)		SZC-SZ0204-XX-000- DRW-100505	Existing Site Plan- Sheet 19 of 22	1			No shange
2.5(A)	APP-	DRW-100505	Main Development Site	1	Latest	27 May 2020	No change
	015		King George's Avenue		Latoot	27 May 2020	
			Proposed Site Access				
2.5(4)		SZC-SZ0204-XX-000- DRW-100506	Propsoed Drainage Plan - Sheet 20 of 22	_			No shange
2.5(A)	APP-	DRW-100300	Main Development Site	1	Latest	27 May 2020	No change
	015		King George's Avenue				
			Proposed Site Access				
2.5(A)		SZC-SZ0204-XX-000- DRW-100507	Proposed Lighting Plan - Sheet 21 of 22	1			No change
2.5(A)	APP-	DIXVV-100307	Main Development Site	1	Latest	27 May 2020	No change
	015		King George's Avenue				
		070 07000 1 101 555	Proposed Site access				
2.5(A)		SZC-SZ0204-XX-000- DRW-100159	Existing Utilities and Diversions - Sheet 22 of 22	1			No change
	evelon		Proposed General Arrange	ement (O	perational) Pl	ans for appro	·
2.5 Mail D		S.to mani i latioilli	Main Development Site		Latest	and for appro-	
			Main Platform Proposed				
0.5	<u>APP-</u>	SZC-SZ0100-XX-100-	General Arrangement			97 May 9999	No shangs
2.5	017	DRW-100089	(Operational) arameter Plans for approva	_ 1		27 May 2020	No change
Z.5 WIAIII DO	APP-	-	erational Parameter Plans –	1	Superseded	27 May 2020	
2.5	018	Plans For Approval					
	AS-		perational Parameter Plans –	2	Superseded	12 January	
2.5(A)	118 REP	Plans For Approval	Main Development Site		1 044	2021 2 June 2021	Delete Zone 1M, which is no
	2-009	SZC-SZ0100-XX-100-	Operational Parameter Plan		Latest	∠ Julie ∠U∠ I	longer required as part of the
2.5(B)		DRW-100050	- Key Plan	3			proposals.
	REP		Main Development Site		Latest	2 June 2021	Delete Zone 1M, which is no
	<u>2-009</u>	SZC-SZ0100-XX-100-	Operational Platform				longer required as part of the
2.5(B)		DRW-100043	- Operational Platform - Sheet 1 of 4	3			proposals.
2.5(5)	REP	21 100010	5.1001 1 01 1		Latest	2 June 2021	Delete Zone 1M, which is no
	2-009						longer required as part of the
			Main Development Site				proposals.
			Operational Parameter Plan - Upper Abbey Farm and				
		SZC-SZ0100-XX-100-	surrounding area - Sheet 2				
2.5(B)		DRW-100047	of 4	3			
			<del></del>				edfenergy.com

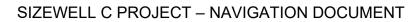
Building better energy together





		Master	Document List - Submissions	Made to	the Planning In	spectorate ———	Changes to Blane (when
Document	PINS	Decument Title		Versio	Status	Submission	Changes to Plans (where applicable)
No.	Ref.	Document Title	Main Development Site	n	Status Latest	Date 12 January	Reflect updates to Order Limits /
	<u>2-009</u>		Operational Parameter Plan			2021	change to operation parameter
		SZC-SZ0100-XX-100-	- SZB Relocated Facilties & National Grid Land - Sheet				zones
2.5(B)		DRW-100048	3 of 4	2			
	REP		Main Development Site		Latest	12 January	New parameter for Bat Barn, Ne
2.5(B)	<u>2-009</u>	SZC-SZ0100-XX-100- DRW-100127	Operational Parameter Plan - Bat Barn - Sheet 4 of 4	1		2021	Plan
	evelopr	nent Site Pylons Plans					
	APP-	SZC-SZ0701-XX-000-	Pylon Arrangement - Plan &		Latest		
2.5	019	DRW-100128	Elevations	1		27 May 2020	
2.5 Main D		nent Site Landscape P	lans for approval				
0.5	APP-	Main Development Site L	andscape Plans - Plans	1	Superseded	27 May 2020	
2.5	020 AS-	For Approval	Main Development Site		Latest	12 January	Reflect updates to Order Limits
	120	SZC-SZ0701-XX-000-	Landscape Retention Plan -		Latest	2021	Thereof apartes to Graci Elimis
2.5(A)		DRW-100133	Key Plan	2			
	<u>AS-</u> 120	SZC-SZ0701-XX-000-	Main Development Site Landscape Retention Plan		Latest	12 January 2021	Change in location of retention /
2.5(A)	120	DRW-100148	- Sheet 1 of 4	2		2021	clearance of landscaping
	AS-		Main Development Site		Latest	12 January	
0.5(4)	<u>120</u>	SZC-SZ0701-XX-000-	Landscape Retention Plan			2021	Change in location of retention /
2.5(A)	AS-	DRW-100149	<ul><li>Sheet 2 of 4</li><li>Main Development Site</li></ul>	2	Latest	12 January	clearance of landscaping  Reflect updates to Order Limits
	120	SZC-SZ0701-XX-000-	Landscape Retention Plan		Latest	2021	Therees appeared to Order Elimits
2.5(A)		DRW-100150	- Sheet 3 of 4	2			
	<u>AS-</u>	C7C C70704 VV 000	Main Development Site		Latest	12 January	Reflect updates to Order Limits
2.5(A)	<u>120</u>	SZC-SZ0701-XX-000- DRW-100151	Landscape Retention Plan  – Sheet 4 of 4	2		2021	
2.0(/ 1/	AS-	SZC-SZ0701-XX-000-	Main Development Site	_	Latest	12 January	Reflect updates to Order Limits
2.5(A)	<u>120</u>	DRW-100134	Clearance Plan - Key Plan	2		2021	·
	<u>AS-</u>		Main Development Site		Latest	12 January 2021	
( )	<u>120</u>	SZC-SZ0701-XX-000-	Clearance Plan - Sheet 1 of			2021	Change in location of retention /
2.5(A)	AS-	DRW-100152	4	2	Latest	12 January	clearance of landscaping
	120		Main Development Site		Latest	2021	
2.5(A)		SZC-SZ0701-XX-000- DRW-100153	Clearance Plan - Sheet 2 of 4	2			Change in location of retention / clearance of landscaping
2.5(A)	AS-	DIXW-100133			Latest	12 January	Reflect updates to Order Limits
	120	SZC-SZ0701-XX-000-	Main Development Site Clearance Plan - Sheet 3 of			2021	·
2.5(A)		DRW-100154	4	2			
. ,	AS-		Main Development Site		Latest	12 January	Reflect updates to Order Limits
	<u>120</u>	SZC-SZ0701-XX-000-	Clearance Plan - Sheet 4 of			2021	
2.5(A)		DRW-100155	4	2			
	<u>AS-</u>				Latest	12 January 2021	Reflect updates to Order Limits
	<u>120</u>		Main Development Site			2021	
0.5(4)		SZC-SZ0701-XX-000-	Important Hedgerow				
2.5(A)	AS-	DRW-100145	Removal - Key Plan	2	Latest	12 January	
	<u>120</u>		1		Latest	2021	
		SZC-SZ0701-XX-000-	Main Development SiteImportant Hedgerow				Change in location of retention /
2.5(A)		DRW-100156	Removal - Sheet 1 of 4	2			clearance of landscaping
- 11	AS-		1.2.2.2.2.2.		Latest	12 January	p <b>y</b>
	<u>120</u>		Main Development Site			2021	
		SZC-SZ0701-XX-000-	Important Hedgerow				Change in location of retention /
2.5(A)		DRW-100157	Removal - Sheet 2 of 4	2			clearance of landscaping
	<u>AS-</u>				Latest	12 January	Reflect updates to Order Limits
	<u>120</u>		Main Development Site			2021	
0.5(4)		SZC-SZ0701-XX-000-	Important Hedgerow	_			
2.5(A)	AS-	DRW-100158	Removal - Sheet 3 of 4	2	Latest	12 January	Reflect updates to Order Limits
	120				Latest	2021	Trender appeares to Order Limits
		670 670704 VV 000	Main Development Site				
2.5(A)		SZC-SZ0701-XX-000- DRW-100159	Important Hedgerow Removal - Sheet 4 of 4	2			
	evelopr		Plans not for approval		<u> </u>	<u> </u>	1
	APP-	Main Development Site F		1	Latest	27 May 2020	
2.5	021	Not For Approval					

Building better energy together





		Master [	Oocument List - Submissions	Made to	the Planning In	spectorate	
Document No.	PINS Ref.	Document Title	occument List Cashingsions	Versio	Status	Submission Date	Changes to Plans (where applicable)
2.5 Main D	evelopr	nent Site Construction F	Parameter Plans for approv	/al			
2.5	<u>APP-</u> 022	Main Development Site Co Plans For Approval	nstruction Parameter Plans -	1	Superseded	27 May 2020	
2.5(A)	<u>AS-</u> <u>122</u>	Main Development Site Co Plans For Approval	nstruction Parameter Plans -	2	Superseded	12 January 2021	
2.5(B)	<u>AS-</u> <u>287</u>	Main Development Site Co Plans For Approval	nstruction Parameter Plans -	3	Superseded	04 February 2021	
2.5(C)	PDA- 003	Main Development Site Co Plans For Approval	nstruction Parameter Plans -	4	Superseded	10 March 2021	
2.5(D)	<u>REP</u> 2-008	SZC-SZ0100-XX-100- DRW-100046	Main Development Site Construction Parameter Plan - Key Plan	5	Latest	2 June 2021	Included the approximate location of the CHP plant.
2.5(D)	<u>REP</u> 2-008	SZC-SZ0100-XX-100- DRW-100092	Main Development Site Construction Parameter Plan – Sheet 1 of 4	4	Latest	2 June 2021	Included the approximate location of the CHP plant.
2.5(D)	<u>REP</u> 2-008	SZC-SZ0100-XX-100- DRW-100093	Main Development Site Construction Parameter Plan – Sheet 2 of 4	4	Latest	10 March 2021	Correction of minor error
2.5(D)	REP 2-008	SZC-SZ0100-XX-100- DRW-100094	Main Development Site Construction Parameter Plan – Sheet 3 of 4	3	Latest	04 February 2021	Minor drafting amendments to the key
2.5(D)	REP 2-008	SZC-SZ0100-XX-100- DRW-100095	Main Development Site Construction Parameter Plan – Sheet 4 of 4	4	Latest	10 March 2021	Correction of minor error
, ,	evelopr	nent Site Sections Plans					,
2.5	APP- 023	SZC-SZ0701-XX-000- DRW-100129	Permanent Development Site - Sections A-A B-B C-C D-D	1	Latest	27 May 2020	No change
2.5	<u>APP-</u> 023	SZC-SZ0701-XX-000- DRW-100130	Permanent Development Site - Sections E-E F-F G-G H-H	1	Latest	27 May 2020	No change
2.5 Main D	evelopr	nent Site Sizewell B Rel	ocated Facilities plans for	approva	ı		
2.5	<u>APP-</u> 024	SZC-RF0000-XX-000- DRW-100002	Proposed Site Layout Plan	1	Latest	27 May 2020	No change
2.5	<u>APP-</u> 024	SZC-RF0000-XX-000- DRW-100005	Proposed Outage Store Block Plan	1	Latest	27 May 2020	No change
2.5	<u>APP-</u> 024	SZC-RF0000-XX-000- DRW-100011	Proposed Outage Store Roof Plan	1	Latest	27 May 2020	No change
2.5	<u>APP-</u> 024	SZC-RF0000-XX-000- DRW-100014	Proposed Outage Store North Elevation	1	Latest	27 May 2020	No change
2.5	<u>APP-</u> 024	SZC-RF0000-XX-000- DRW-100015	Proposed Outage Store South Elevation	1	Latest	27 May 2020	No change
2.5	<u>APP-</u> 024	SZC-RF0000-XX-000- DRW-100016	Proposed Outage Store East Elevation	1	Latest	27 May 2020	No change
2.5	<u>APP-</u> 024	SZC-RF0000-XX-000- DRW-100017	Proposed Outage Store West Elevation	1	Latest	27 May 2020	No change
2.5	<u>APP-</u> 024	SZC-RF0000-XX-000- DRW-100018	Proposed Training Centre Block Plan	1	Latest	27 May 2020	No change
2.5	<u>APP-</u> 024	SZC-RF0000-XX-000- DRW-100022	Proposed Training Centre Roof Plan	1	Latest	27 May 2020	No change
2.5	<u>APP-</u> 024	SZC-RF0000-XX-000- DRW-100024	Proposed Training Centre North & South Elevations	1	Latest	27 May 2020	No change
2.5	<u>APP-</u> 024	SZC-RF0000-XX-000- DRW-100025	Proposed Training Centre East & West Elevations	1	Latest	27 May 2020	No change
2.5	<u>APP-</u> 024	SZC-RF0000-XX-000- DRW-100026	Coronation Wood Development Area Existing Site Plan	1	Latest	27 May 2020	No change
2.5	<u>APP-</u> <u>024</u>	SZC-RF0000-XX-000- DRW-100027	Coronation Wood Development Area Proposed Site Plan	1	Latest	27 May 2020	No change
2.5	<u>APP-</u> 024	SZC-RF0000-XX-000- DRW-100028	Coronation Wood Development Area Yardman's Office	1	Latest	27 May 2020	No change
2.5	<u>APP-</u> 024	SZC-RF0000-XX-000- DRW-100029	Proposed Outage Car Park Existing Site Plan	1	Latest	27 May 2020	No change

Building better energy together



# NOT PROTECTIVELY MARKED

		Master_	Document List - Submissions	Made to	the Planning In	spectorate	
Document No.	PINS Ref.	Document Title		Versio n	Status	Submission Date	Changes to Plans (where applicable)
110.	APP-	Document Title			Latest	27 May 2020	
2.5	024	SZC-RF0000-XX-000- DRW-100030	Proposed Outage Car Park Proposed Site Plan	1			No change
	<u>APP-</u> 024	SZC-RF0000-XX-000-	Pillbox Field Proposed Outage Car Park		Latest	27 May 2020	
2.5		DRW-100040	Landscape Plan	1			No change
2.5 Main D			ocated Facilities Plans not	for appr		27 May 2020	T
2.5	<u>APP-</u> 025	SZC-RF0000-XX-000- DRW-100006	Proposed Outage Store Basement Plan	1	Latest	27 May 2020	No change
2.5	<u>APP-</u> 025	SZC-RF0000-XX-000- DRW-100007	Proposed Outage Store Ground Floor Plan	1	Latest	27 May 2020	No change
2.5	<u>APP-</u> 025	SZC-RF0000-XX-000- DRW-100008	Proposed Outage Store First Floor Plan	1	Latest	27 May 2020	No change
2.5	<u>APP-</u> 025	SZC-RF0000-XX-000- DRW-100009	Proposed Outage Store Second Floor Plan	1	Latest	27 May 2020	No change
2.5	<u>APP-</u> 025	SZC-RF0000-XX-000- DRW-100010	Proposed Outage Store Third Floor Plan	1	Latest	27 May 2020	No change
2.5	<u>APP-</u> 025	SZC-RF0000-XX-000- DRW-100012	Proposed Outage Store Section 1	1	Latest	27 May 2020	No change
2.5	<u>APP-</u> 025	SZC-RF0000-XX-000- DRW-100013	Proposed Outage Store Section 2	1	Latest	27 May 2020	No change
2.5	<u>APP-</u> <u>025</u>	SZC-RF0000-XX-000- DRW-100019	Proposed Training Centre Ground Floor Plan	1	Latest	27 May 2020	No change
2.5	<u>APP-</u> 025	SZC-RF0000-XX-000- DRW-100020	Proposed Training Centre First Floor Plan	1	Latest	27 May 2020	No change
2.5	<u>APP-</u> 025	SZC-RF0000-XX-000- DRW-100021	Proposed Training Centre Second Floor Plan	4	Latest	27 May 2020	No change
2.5	<u>APP-</u> 025	SZC-RF0000-XX-000- DRW-100023	Proposed Training Centre Section 1 & 2	1	Latest	27 May 2020	No change
	<u>APP-</u> 025	SZC-RF0000-XX-000-	Proposed Coronation Wood		Latest	27 May 2020	3
2.5		DRW-100036	Development Area Sections	1			No change
2.5 Main D			ervice Centre Plans for app	roval			
2.5	<u>APP-</u> 026	SZC-SZ0701-XX-000- DRW-100118	Roof Plan	1	Latest	27 May 2020	No change
2.5	<u>APP-</u> 026	SZC-SZ0701-XX-000- DRW-100119	North & South Elevations	1	Latest	27 May 2020	No change
2.5	<u>APP-</u> 026	SZC-SZ0701-XX-000- DRW-100120	East & West Elevations	1	Latest	27 May 2020	No change
∠.5 Main D	evelopr 	nent Site Permanent De	velopment Site Proposed L	_andsca <sub>l</sub>	Superseded	Plans not for 27 May 2020	approvai
2.5	<u>APP-</u> 027	Main Development Site Pe Proposed Landscape Mas Not For Approval	ermanent Development Site terplan Plans	'	Superseded	27 May 2020	
	<u>AS-</u> 117	SZC-SZ0701-XX-000-	Main Development Site –		Latest	12 January 2021	
2.5(A)	۸٥	DRW-100135	Existing Landscape	2	1 -44	10 lance	Reflect updates to Order Limits
2.5(A)	<u>AS-</u> <u>117</u>	SZC-SZ0701-XX-000- DRW-100141	Main Development Site – Landscape Masterplan (Operational)	2	Latest	12 January 2021	Reflect updates to Order Limits (plus Water Resource Storage Area / Flood Mitigation Area
- V - J					Latest	27 May 2020	9
	APP-	SZC-SZ0701-XX-000-	Main Development Site – Landscape Masterplan (Operational) Indicative				
2.5(A)	027	DRW-100142	Sections A-A B-B	1			No change



# NOT PROTECTIVELY MARKED

Document   PINS   RVI.   Document Title			Master [	Oocument List - Submissions	Made to	the Planning In	spectorate	
No.   Ref.   Occument Title	Document	PINS						Changes to Plans (where
Main Development Site   Landscape Mosterplan   Ciperational Indicative   1			Document Title			Status		applicable)
APP-   SZC-SZ0701-XX-000-   Development Site Nuclear Island (Junt 1) Plans for approval   Latest 27 May 2020   No change						Latest	27 May 2020	
APP-   SZC-SZ0701-XX-000-								
APP-   SZC-SZ0701-XX-000-				Main Development Site –				
APP-   SZC-SZ7071-XX-000-   Coperational   Indicative   No change   Coperational   Indicative   No change   Coperational   Indicative   No change   Coperational   Indicative   Indicativ				•				
2.5 Main Development Star Nuclear Island (Unit 1) Plans for approval				(Operational) Indicative				
Unit   Femalor   Bidg   Fuel					1			No change
APP   SZC-SZ0701-XX-000-   Roof Plan   1			,	<del>, , , , , , , , , , , , , , , , , , , </del>				
2.5   028   DRW-100078   Roof Plan   1   Latest   27 May 2020   No change	Unit 1: Reac			Boron Storage / Safeguard Bld	gs / Nucle			r
APP.   SZC-SZ0701-XX-000	2.5			Roof Plan	1	Latest	27 May 2020	No change
2.5   Q28   DRW-100079	2.0			1 COTT IGHT	•	Latest	27 May 2020	140 Grange
APP   SZC-SZ0701-XX-000   East & South Elevations   1   Latest   27 May 2020   No change	2.5			West & North Elevations	1			No change
2.5		APP-				Latest	27 May 2020	110 01101190
Unit 1: Ratefeactive Waste Storage / Radioactive Waste Process Building   2.5   Q23   APP-   SZC-SZ0701-XX-000-   Roof Plan   1   Latest   27 May 2020   No change   2.5   Q23   DRW-100082   Elevations   1   Latest   27 May 2020   No change   Q25   Q25   DRW-100082   Elevations   1   Latest   Q27 May 2020   No change   Q25   Q26   DRW-100083   Roof Plan   1   Latest   Q27 May 2020   No change   Q25   Q26   DRW-100083   Roof Plan   1   Latest   Q27 May 2020   No change   Q25   Q26   DRW-100083   Roof Plan   1   Latest   Q27 May 2020   No change   Q25   Q26   DRW-100084   Elevations   1   Latest   Q27 May 2020   No change   Q25   Q26   DRW-100084   Elevations   1   Latest   Q27 May 2020   No change   Q25   Q26   DRW-100087   Roof Plan   1   Latest   Q27 May 2020   No change   Q25   Q26   DRW-100087   Roof Plan   1   Latest   Q27 May 2020   No change   Q25   Q26   DRW-100088   Elevations   1   Latest   Q27 May 2020   No change   Q25   Q26   DRW-100088   Elevations   1   Latest   Q27 May 2020   No change   Q25   Q26   DRW-100088   Elevations   1   Latest   Q27 May 2020   No change   Q25   Q26   DRW-100088   Elevations   1   Latest   Q27 May 2020   No change   Q25   Q26   DRW-100086   Elevations   1   Latest   Q27 May 2020   No change   Q25   Q26   DRW-100086   Elevations   1   Latest   Q27 May 2020   No change   Q25   Q26   DRW-100086   Elevations   1   Latest   Q27 May 2020   No change   Q25   Q26   DRW-100086   Roof Plan   1   Latest   Q27 May 2020   No change   Q25   Q26   DRW-100086   Roof Plan   1   Latest   Q27 May 2020   No change   Q25   Q26   DRW-100086   Roof Plan   1   Latest   Q27 May 2020   No change   Q25   Q26   DRW-100086   Roof Plan   1   Latest   Q27 May 2020   No change   Q25   Q26   DRW-100096   Roof Plan   1   Q27 May 2020   No change   Q25   Q26   DRW-100096   Roof Plan   1   Q27 May 2020   No change   Q25   Q26   DRW-100096   Roof Plan   1   Q27 May 2020   No change   Q25   Q26   DRW-100096   Roof Plan   1   Q27 May 2020   No change   Q25   Q26   DRW-100096   Roof Plan   1   Q27 May 2020   N	2.5	028		East & South Elevations	1		,	No change
APP   SZC-SZ0701-XX-000-   Roof Plan		pactive W						
2.5   Q28						Latest	27 May 2020	
2.5	2.5	<u>028</u>		Roof Plan	1			No change
2.5			SZC-SZ0701-XX-000-			Latest	27 May 2020	
APP   SZC-SZ0701-XX-000-   Roof Plan	2.5	<u>028</u>		Elevations	1			No change
2.5	Unit 1: Hot L	aundry E	Building / Hot workshop / Hot	warehouse / Facilities for Deco	ontaminati	on / Effluent Tar		/ater Storage Tank
APP.   SZC-SZ0701-XX-000-   Cooling Water Discharge Weir Building (Type 1)   Latest   27 May 2020   No change			SZC-SZ0701-XX-000-			Latest	27 May 2020	
2.5   0.28   DRW-100084   Elevations   1   No change	2.5	<u>028</u>	DRW-100083	Roof Plan	1			No change
Unit 1: Emergency Diesel Generator Building — B/ Cooling Water Discharge Weir Building (Type 1)   Latest   27 May 2020   No change			SZC-SZ0701-XX-000-			Latest	27 May 2020	
2.5 028 DRW-100087 Roof Plan 1 Latest 27 May 2020 No change  2.5 028 DRW-100088 Elevations 1 Latest 27 May 2020 No change  2.5 028 DRW-100088 Elevations 1 Latest 27 May 2020 No change  2.5 028 DRW-100088 Roof Plan 1 Latest 27 May 2020 No change  2.5 028 DRW-100085 Roof Plan 1 Latest 27 May 2020 No change  2.5 028 DRW-100085 Roof Plan 1 Latest 27 May 2020 No change  2.5 Main Development Site Nuclear Island (Unit 2) Plans for approval  Unit 2: Reactor Bidg   Fuel Bidg   Fuel Bidg   Hall   Boron Storage   Safeguard Bidgs   Nuclear Auxiliary Bidg   Access Tower  2.5 029 DRW-100089 Roof Plan 1 Latest 27 May 2020 No change  2.5 029 DRW-100089 Roof Plan 1 Latest 27 May 2020 No change  2.5 029 DRW-100090 West & North Elevations 1 Latest 27 May 2020 No change  2.5 029 DRW-100090 West & North Elevations 1 Latest 27 May 2020 No change  2.5 029 DRW-100090 Roof Plan 1 Latest 27 May 2020 No change  2.5 029 DRW-100090 West & North Elevations 1 Latest 27 May 2020 No change  2.5 029 DRW-100090 PRW-100091 East & South Elevations 1 Latest 27 May 2020 No change  2.5 029 DRW-100090 PRW-100091 East & South Elevations 1 Latest 27 May 2020 No change  2.5 029 DRW-100090 PRW-100091 East & South Elevations 1 DRW-100091 PRW-100091 PRW-100099 PRW-100091 PRW-10009	2.5	<u>028</u>	DRW-100084	Elevations	1			No change
2.5	Unit 1: Emer	gency D	iesel Generator Building – B	/ Cooling Water Discharge Wei	r Building	(Type 1)		
APP   SZC-SZ0701-XX-000-   DRW-100088   Elevations   1   Latest   27 May 2020   No change			SZC-SZ0701-XX-000-			Latest	27 May 2020	
Description	2.5		DRW-100087	Roof Plan	1			No change
Driver   D			SZC-SZ0701-XX-000-			Latest	27 May 2020	
APP.   SZC-SZ0701-XX-000-   DRW-100085   Roof Plan   1	2.5	028	DRW-100088	Elevations	1			No change
2.5	Unit 1: Emer	<del> </del>	iesel Generator Building – A	Cooling Water Discharge Wei	r Building			
APP   SZC-SZ0701-XX-000-   Latest   27 May 2020   No change						Latest	27 May 2020	
2.5   028   DRW-100086   Elevations   1   No change	2.5		DRW-100085	Roof Plan	1		07.14	No change
2.5 Main Development Site Nuclear Island (Unit 2) Plans for approval						Latest	27 May 2020	
Unit 2: Realcotor Bidg / Fuel Bidg / Fuel Bidg / Hall / Boron Storage / Safeguard Bidgs / Nuclear Auxiliary Bidg / Access Tower					1			No change
APP   SZC-SZ0701-XX-000-   Roof Plan			,	<del>, , , , , , , , , , , , , , , , , , , </del>				
2.5   029   DRW-100089   Roof Plan   1   Latest   27 May 2020   No change	Unit 2: Reac			Boron Storage / Safeguard Bld	gs / Nucle			r
APP-   SZC-SZ0701-XX-000-   DRW-100090   West & North Elevations   1   Latest   27 May 2020   No change	2.5			Roof Plan	1	Latest	27 May 2020	No change
2.5   029   DRW-100090   West & North Elevations   1   Latest   27 May 2020	2.0			TOO! I Idi!		Latest	27 May 2020	140 Change
APP   SZC-SZ0701-XX-000-   East & South Elevations   1	2.5			West & North Elevations	1		,	No change
Drw		APP-		Treat a training playage in		Latest	27 May 2020	- Tro smaringe
Unit 2: Radioactive Waste Treatment Building	2.5			East & South Elevations	1		_	No change
APP-   SZC-SZ0701-XX-000-   Roof Plan   1   27 May 2020   No change	_	pacti <u>ve</u> V						
APP-   SZC-SZ0701-XX-000-   DRW-100093   Elevations   1   DRW-100096   DRW-100096   Roof Plan   1   DRW-100096   Roof Plan   27 May 2020   No change   25		APP-	SZC-SZ0701-XX-000-				27 May 2020	
2.5   029   DRW-100093   Elevations   1   No change	2.5			Roof Plan	1			No change
Unit 2: Emergency Diesel Generator Building — C/ Cooling Water Discharge Weir Building (Type 2)   2.5	2.5			Elevations	1		27 May 2020	No change
APP-   SZC-SZ0701-XX-000-   Roof Plan   1   27 May 2020   No change					r Building	(Type 2)		I NO CHANGE
2.5         029         DRW-100096         Roof Plan         1         No change           2.5         APP- 029         SZC-SZ0701-XX-000- DRW-100097         Elevations         1         27 May 2020         No change           Unit 2: Emergency Diesel Generator Building – D/ Cooling Water Discharge Weir Building (Type 1)         27 May 2020         No change           2.5         029         DRW-100098         Roof Plan         1         No change           2.5         029         DRW-100099         Elevations         1         27 May 2020           2.5         029         DRW-100099         Elevations         1         No change           2.5         Main Development Site Conventional Island (Unit 1) Plans for approval           Unit 1: Turbine Hall         27 May 2020         No change           2.5         030         DRW-100100         Elevations         1         27 May 2020           APP- 2.5         SZC-SZ0701-XX-000- DRW-100100         Elevations         1         No change	Onit 2. Emer	<del> </del>		Valer Discharge Wei	- <del>ballaling</del>	(1 ype 2)	27 May 2020	
2.5   029   DRW-100097   Elevations   1   No change	2.5			Roof Plan	1		a, 2020	No change
Unit 2: Emergency Diesel Generator Building – D/ Cooling Water Discharge Weir Building (Type 1)    APP-		APP-	SZC-SZ0701-XX-000-				27 May 2020	
APP-   SZC-SZ0701-XX-000-   DRW-100098   Roof Plan   1     27 May 2020   No change   APP-   SZC-SZ0701-XX-000-   27 May 2020   No change					1			No change
2.5       029 DRW-100098       Roof Plan       1       No change         APP- SZC-SZ0701-XX-000- 2.5       DRW-100099       Elevations       1       No change         2.5 Main Development Site Conventional Island (Unit 1) Plans for approval         Unit 1: Turbine Hall       APP- SZC-SZ0701-XX-000- Roof Plan, East & West 27 May 2020 No change       27 May 2020 No change         2.5       030 DRW-100100 Elevations       1       No change         APP- SZC-SZ0701-XX-000- 27 May 2020       No change	Unit 2: Emer	<u> </u>		/ Cooling Water Discharge Wei	r Building	(Type 1)	07.14 - 0000	
APP-   SZC-SZ0701-XX-000-   DRW-100099   Elevations   1   27 May 2020   No change	25			Roof Plan	1		∠r May 2020	No change
2.5       029       DRW-100099       Elevations       1       No change         2.5 Main Development Site Conventional Island (Unit 1) Plans for approval         Unit 1: Turbine Hall         2.5       APP- SZC-SZ0701-XX-000- DRW-100100       Roof Plan, East & West Elevations       27 May 2020 No change         APP- SZC-SZ0701-XX-000- SZC-SZ0701-XX-000- DRW-100100       1       27 May 2020	۷.0			1.0011 Idil	'		27 May 2020	1.15 Grango
Unit 1: Turbine Hall    APP-	2.5			Elevations	1			No change
APP-       SZC-SZ0701-XX-000-       Roof Plan, East & West       27 May 2020         2.5       030       DRW-100100       Elevations       1         APP-       SZC-SZ0701-XX-000-       27 May 2020	2.5 Main De	evelopme	ent Site Conventional Island	(Unit 1) Plans for approval				
APP- 2.5         SZC-SZ0701-XX-000- DRW-100100         Roof Plan, East & West Elevations         27 May 2020 No change           APP- APP- SZC-SZ0701-XX-000-         27 May 2020	Unit 1: Turbi	ne Hall						
APP- SZC-SZ0701-XX-000- 27 May 2020		APP-					27 May 2020	
	2.5		1	Elevations	1		27 May 2020	No change
2.5   030   DRW-100101   North & South Elevations   1   1   No change	2.5	030	DRW-100101	North & South Elevations	1		21 Way 2020	No change
Unit 1: Conventional Island Electrical Building				1. 2. 2. 2. 2. 2. 2. 2. 2. 2. 2. 2. 2. 2.	<u>'</u>			

Building better energy together



# NOT PROTECTIVELY MARKED

		Master	Document List - Submissions	Made to	the Planning Ir	nspectorate	
Document No.	PINS	Dogument Title		Versio	Status	Submission	Changes to Plans (where applicable)
NO.	Ref. APP-	Document Title SZC-SZ0701-XX-000-		n	Status	27 May 2020	
2.5	030	DRW-100104	Roof Plan	1		27 May 2020	No change
0.5	APP-	SZC-SZ0701-XX-000-	West Flavetions	4		27 May 2020	No about
2.5	030 APP-	DRW-100105 SZC-SZ0701-XX-000-	West Elevations	1		27 May 2020	No change
2.5	030	DRW-100106	South & East Elevations	1		27 May 2020	No change
Jnit 1: Gas I			ormer / Unit Transformer / Auxili	ary Transf	former		
0.5	APP-	SZC-SZ0701-XX-000-	Do of Dion	_		27 May 2020	No about
2.5	030 APP-	DRW-100107 SZC-SZ0701-XX-000-	Roof Plan	1		27 May 2020	No change
2.5	030	DRW-100108	Elevations	1		27 May 2020	No change
		nt Site Conventional Island	(Unit 2) Plans for approval				
Jnit 2: Turbi				T	<u> </u>		
	<u>APP-</u> 031	SZC-SZ0701-XX-000-	Roof Plan, East & West			27 May 2020	
2.5		DRW-100109	Elevations	1		27 May 2020	No change
0.5	<u>APP-</u> 031	SZC-SZ0701-XX-000-	North O Could Flourtions			27 May 2020	No. alexandr
2.5		DRW-100110	North & South Elevations	1			No change
HILZ. CONV	APP-	Island Electrical Building				27 May 2020	
2.5	031	SZC-SZ0701-XX-000- DRW-100113	Roof Plan	1		, <b></b>	No change
	APP-	SZC-SZ0701-XX-000-	. 1551.1 1011	-		27 May 2020	
2.5	031	DRW-100114	West Elevations	1		-	No change
<u> </u>	APP-	SZC-SZ0701-XX-000-				27 May 2020	<u> </u>
2.5	031	DRW-100115	North & East Elevations	1			No change
Init 2: Gas I	nsulated	Switch Gear / Main Transfo	ormer / Unit Transformer / Auxili	ary Transf	former		
.5 Main De		nt Site Cooling Water Pump	house & Associated Buildings (	Unit 1) Pla	ans for approval		
	<u>APP-</u>	SZC-SZ0701-XX-000-				27 May 2020	
2.5	031	DRW-100116	Roof Plan	1		07 Mari 0000	No change
0.5	<u>APP-</u> 031	SZC-SZ0701-XX-000-				27 May 2020	
2.5		DRW-100117	Elevations	1			No change
nain Develo	APP-		se & Associated Buildings (Unit	1) Plans I	for approval	27 May 2020	
2.5	033	SZC-SZ0701-XX-000- DRW-100124	Roof Plan	1		,	No change
2.0	APP-	SZC-SZ0701-XX-000-	TOOT FIGHT	•		27 May 2020	The shange
2.5	033	DRW-100125	Elevations	1			No change
Jnit 2: Fire-F	ighting \	Water Distribution Building					
	APP-	SZC-SZ0701-XX-000-					
2.5	033	DRW-100127	Roof Plan & Elevations	1		27 May 2020	No change
.5 Main D		ment Site Sizewell B Re	located Facilities Option 1	– Plans F		0.1	
0.5	<u>AS-</u> 115	SZC-RF0000-XX-000-	D 10% 1 1 1 1		1	2 January 2021	
2.5	AS-	DRW-100046	Proposed Site Layout Plan	1	1	2 January 2021	New scheme
2.5	<u>115</u>	SZC-RF0000-XX-000- DRW-100048	Proposed Outage Store Block Plan	1	'	2 January 2021	New scheme
۷.٥	AS-			'	1	2 January 2021	INGW SCHOILE
2.5	115	SZC-RF0000-XX-000- DRW-100054	Proposed Outage Store Roof Plan	1		,	New scheme
	AS-	SZC-RF0000-XX-000-	Proposed Outage Store	•	1	2 January 2021	
2.5	<u>115</u>	DRW-100057	North Elevation	1			New scheme
	AS-	SZC-RF0000-XX-000-	Proposed Outage Store		1	2 January 2021	
2.5	<u>115</u>	DRW-100058	South Elevation	1			New scheme
	<u>AS-</u>	SZC-RF0000-XX-000-	Proposed Outage Store		1	2 January 2021	
2.5	<u>115</u>	DRW-100059	East Elevation	1		0.1	New scheme
	<u>AS-</u> 115	SZC-RF0000-XX-000-	Proposed Outage Store		1	2 January 2021	
2.5		DRW-100060	West Elevation	1	1	2 January 2004	New scheme
0.5	<u>AS-</u> 115	SZC-RF0000-XX-000-	Proposed Training Centre	_	1	2 January 2021	Now asham-
2.5	AS-	DRW-100061	Block Plan	1	1	2 January 2021	New scheme
2.5	<u>115</u>	SZC-RF0000-XX-000- DRW-100065	Proposed Training Centre Roof Plan	1	'	_ January 2021	New scheme
۷.ن	AS-	DVA-100002	NOOI FIAII	1	1	2 January 2021	INCW SCHEILE
	115	SZC-RF0000-XX-000-	Proposed Training Centre		,		
		DRW-100067	North & South Elevations	1			New scheme
2.5				<del></del>	1	2 January 2021	-
2.5	AS-				1	2 January 2021	
2.5	AS- 115	SZC-RF0000-XX-000-	Proposed Training Centre		1	2 January 2021	

Building better energy together



# NOT PROTECTIVELY MARKED

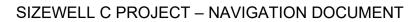
		Master	Document List - Submissions	Made to	the Planning Inspectorate	
Document No.	PINS Ref.	Document Title		Versio n	Submission Status Date	Changes to Plans (where applicable)
NO.	AS-	Document Title	Coronation Wood	"	12 January 2021	
2.5	<u>115</u>	SZC-RF0000-XX-000- DRW-100070	Development Area Proposed Site Plan	1		New scheme
2.0	AS-	SZC-RF0000-XX-000-	1 Toposed Oile Filan	<u> </u>	12 January 2021	THOW SOFICING
2.5	<u>115</u>	DRW-100073	Proposed Car Park Plan	1	40.1	New scheme
2.5	<u>AS-</u> <u>115</u>	SZC-RF0000-XX-000- DRW-100078	Outage Laydown Area Plan	1	12 January 2021	New scheme
	AS-		Proposed Coronation Wood		12 January 2021	
2.5	<u>115</u>	SZC-RF0000-XX-000- DRW-100083	Development Area Landscape Plan	1		New scheme
2.5	<u>AS-</u> 115	SZC-RF0000-XX-000- DRW-100088	Pillbox Field Proposed Landscape Plan	1	12 January 2021	New scheme
	evelopr		located Facilities Option 2 -	- Plans F	or Approval	New Scheme
2.5	REP 1-003	SZC-SZ0100-XX-000- DRW-100243	Proposed Outage Store Block Plan	1	12 May 2021	New scheme
2.5	REP 1-003	SZC-SZ0100-XX-000- DRW-100244	Proposed Outage Store Roof Plan	1	12 May 2021	New scheme
2.5	REP 1-003	SZC-SZ0100-XX-000- DRW-100245	Proposed Outage Store North Elevation	1	12 May 2021	New scheme
2.5	REP 1-003	SZC-SZ0100-XX-000- DRW-100246	Proposed Outage Store South Elevation	1	12 May 2021	New scheme
2.5	REP 1-003	SZC-SZ0100-XX-000- DRW-100247	Proposed Outage Store East Elevation	1	12 May 2021	New scheme
2.5	REP 1-003	SZC-SZ0100-XX-000- DRW-100248	Proposed Outage Store West Elevation	1	12 May 2021	New scheme
2.5	<u>REP</u> 1-003	SZC-SZ0100-XX-000- DRW-100249	Proposed Training Centre Block Plan	1	12 May 2021	New scheme
2.5	<u>REP</u> 1-003	SZC-SZ0100-XX-000- DRW-100250	Proposed Training Centre Roof Plan	1	12 May 2021	New scheme
2.5	<u>REP</u> 1-003	SZC-SZ0100-XX-000- DRW-100251	Proposed Training Centre North & South Elevations	1	12 May 2021	New scheme
2.5	<u>REP</u> 1-003	SZC-SZ0100-XX-000- DRW-100252	Proposed Training Centre East & West Elevations	1	12 May 2021	New scheme
2.5	<u>REP</u> 1-003	SZC-SZ0100-XX-000- DRW-100253	Coronation Wood Development Area Proposed Site Plan	1	12 May 2021	New scheme
2.5	REP 1-003	SZC-SZ0100-XX-000- DRW-100254	Proposed Coronation Wood Development Area Landscape Plan	1	12 May 2021	New scheme
2.5	REP 1-003	SZC-SZ0100-XX-000- DRW-100255	Pillbox Field Proposed Landscape Plan	1	12 May 2021	New scheme
2.5 Main D	evelopr	ment Site Permanent an	d Temporary Beach Landin	g Facilit	y and SSSI Crossing Plans	
	PDA- 004	SZC-SZ0100-XX-000-	Key Plan Rule 17 Request for Further		10 March 2021	
2.5		DRW-100200	Information	1		No change
	<u>PDA-</u> 004		Permanent BLF Typical Plans and Sections (May 2020)	1	10 March 2021	
2.5		SZC-SZ0100-XX-000- DRW-100201	Rule 17 Request for Further Information			No change
	<u>PDA-</u> 004		Permanent BLF Typical Plans and Sections (Jan 2021)	1	10 March 2021	
2.5		SZC-SZ0100-XX-000- DRW-100202	Rule 17 Request for Further Information			No change
	PDA- 004		Temporary BLF Typical Plans and Sections	1	10 March 2021	
2.5		SZC-SZ0100-XX-000- DRW-100203	(Jan 2021) Rule 17 Request for Further Information			No change
۷.۵	PDA- 004	DIXW-100203	Operational SSSI Crossing Typical Plans and Sections	1	10 March 2021	140 change
_		SZC-SZ0100-XX-000-	(May 2020) Rule 17 Request for Further			
2.5		DRW-100204	Information			No change

Building better energy together



# NOT PROTECTIVELY MARKED

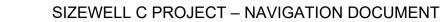
		<u> Master</u>	Document List - Submissions	Made to	the Planning Ins	spectorate	
Document No.	PINS Ref.	Document Title		Versio n	Status	Submission Date	Changes to Plans (where applicable)
NO.	PDA-	Document Title	Operational SSSI Crossing	1		10 March 2021	
	005		Typical Plans and Sections				
		070 070400 VV 000	(Jan 2021)				
2.5		SZC-SZ0100-XX-000- DRW-100205	Rule 17 Request for Further Information				No change
2.0	PDA-	B1444 100200	Construction SSSI Crossing	1	,	10 March 2021	The change
	005		Typical Plans and Sections				
		070 070400 VV 000	(May 2020)				
2.5		SZC-SZ0100-XX-000- DRW-100206	Rule 17 Request for Further Information				No change
2.5	PDA-	DIXVV-100200	Construction SSSI Crossing	1		10 March 2021	No change
	005		Typical Plans and Sections				
			(Jan 2021)				
2.5		SZC-SZ0100-XX-000- DRW-100207	Rule 17 Request for Further Information				No change
2.5	PDA-	DRVV-100207	Bailey Bridge Stage SSSI	1	,	10 March 2021	No change
	005		Crossing			10 Maron 2021	
			Typical Plans and Sections				
		070 070400 VV 000	(May 2020)				
2.5		SZC-SZ0100-XX-000- DRW-100208	Rule 17 Request for Further Information				No change
2.0	PDA-	D1444-100200	Bailey Bridge Stage SSSI	1		10 March 2021	140 change
	005		Crossing				
			Typical Plans and Sections				
		SZC-SZ0100-XX-000-	(Jan 2021) Rule 17 Request for Further				
2.5		DRW-100209	Information				No change
2.0	PDA-	D1111 100200	Main Development Site	1	,	10 March 2021	The sharinge
	005		General Arrangement				
0.5		SZC-SZ0100-XX-000-	Extract Rule 17 Request for				No. objects as
2.5	ad Cita	DRW-100210	Further Information				No change
2.5 Propos	REP	Plan Leiston Leisure C	Proposed Site Plan Leiston	1		2 June 2021	
2.5(B)	2-011	PDB17-033-06-02-P1	Leisure Centre Phase	'		2 04110 2021	Includes the approximate location of flood lighting.
2 F Tampan	omrond l	Downsout Coastal Dafan	no Footure Diene - Not for Am	anaval.			
<u>2.5 Tempora</u>		Permanent Coastal Defend	<u>Ce Feature Plans – Not for App</u> Temporary Coastal	<u>orovai</u> 1		24 June 2021	
	Ξ	SZC-SZ0100-XX-000-	Defence Feature General	_		<u>24 04110 2021</u>	
<u>2.5</u>		DRW-100260	<u>Arrangement</u>				
	Ξ		Permanent Coastal	<u>1</u>		24 June 2021	
		070 070400 \(\frac{1}{2}\) 000					
2.5		SZC-SZ0100-XX-000-	Defence Feature General				
<u>2.5</u>	_	SZC-SZ0100-XX-000- DRW-100261	Arrangement	1		24 June 2021	
<u>2.5</u>	Ξ			1		24 June 2021	
2.5 2.5	Ξ	DRW-100261	Arrangement Temporary Coastal Defence Feature Typical Section	1			
	=	DRW-100261 SZC-SZ0100-XX-000- DRW-100262	Arrangement Temporary Coastal Defence Feature Typical Section Permanent Coastal	1		24 June 2021 24 June 2021	
2.5	-	<u>DRW-100261</u> <u>SZC-SZ0100-XX-000-DRW-100262</u> <u>SZC-SZ0100-XX-000-</u>	Arrangement Temporary Coastal Defence Feature Typical Section Permanent Coastal Defence Feature Typical				
	-	DRW-100261 SZC-SZ0100-XX-000- DRW-100262	Arrangement Temporary Coastal Defence Feature Typical Section Permanent Coastal Defence Feature Typical Sections	1		24 June 2021	
2.5	-	<u>DRW-100261</u> <u>SZC-SZ0100-XX-000-DRW-100262</u> <u>SZC-SZ0100-XX-000-</u>	Arrangement Temporary Coastal Defence Feature Typical Section Permanent Coastal Defence Feature Typical				
2.5 2.5 2.5	= =	<u>SZC-SZ0100-XX-000-DRW-100262</u> <u>SZC-SZ0100-XX-000-DRW-100263</u> <u>SZC-SZ0100-XX-000-DRW-100263</u>	Arrangement Temporary Coastal Defence Feature Typical Section Permanent Coastal Defence Feature Typical Sections Permanent Coastal Defence Feature Adaptive Design Typical Section	1		24 June 2021	
2.5 2.5 2.5	= =	DRW-100261  SZC-SZ0100-XX-000- DRW-100262  SZC-SZ0100-XX-000- DRW-100263  SZC-SZ0100-XX-000-	Arrangement Temporary Coastal Defence Feature Typical Section Permanent Coastal Defence Feature Typical Sections Permanent Coastal Defence Feature Adaptive Design Typical Section	1	Company to the	24 June 2021 24 June 2021	
2.5 2.5 2.5	= =	<u>SZC-SZ0100-XX-000-DRW-100262</u> <u>SZC-SZ0100-XX-000-DRW-100263</u> <u>SZC-SZ0100-XX-000-DRW-100263</u>	Arrangement Temporary Coastal Defence Feature Typical Section Permanent Coastal Defence Feature Typical Sections Permanent Coastal Defence Feature Adaptive Design Typical Section	1	Superseded	24 June 2021	
2.5 2.5 2.6 Northe	= = = = = = = = = = = = = = = = = = =	DRW-100261     SZC-SZ0100-XX-000-DRW-100262     SZC-SZ0100-XX-000-DRW-100263     SZC-SZ0100-XX-000-DRW-100264     and Ride Plans for approximately contained by the contained	Arrangement Temporary Coastal Defence Feature Typical Section Permanent Coastal Defence Feature Typical Sections Permanent Coastal Defence Feature Adaptive Design Typical Section roval	1	Superseded	24 June 2021 24 June 2021	
2.5 2.5 2.5	- - - rn Park	SZC-SZ0100-XX-000- DRW-100262  SZC-SZ0100-XX-000- DRW-100263  SZC-SZ0100-XX-000- DRW-100264  and Ride Plans for app	Arrangement Temporary Coastal Defence Feature Typical Section Permanent Coastal Defence Feature Typical Sections Permanent Coastal Defence Feature Adaptive Design Typical Section roval	1		24 June 2021  24 June 2021  27 May 2020	Minor roduction to the Order
2.5 2.5 2.6 Northe	= = = = = = = = = = = = = = = = = = =	DRW-100261     SZC-SZ0100-XX-000-DRW-100262     SZC-SZ0100-XX-000-DRW-100263     SZC-SZ0100-XX-000-DRW-100264     and Ride Plans for approximately contained by the contained	Arrangement Temporary Coastal Defence Feature Typical Section Permanent Coastal Defence Feature Typical Sections Permanent Coastal Defence Feature Adaptive Design Typical Section roval	1		24 June 2021 24 June 2021	Minor reduction to the Order
2.5 2.5 2.6 Northe	- - - rn Park	DRW-100261     SZC-SZ0100-XX-000-DRW-100262     SZC-SZ0100-XX-000-DRW-100263     SZC-SZ0100-XX-000-DRW-100264     and Ride Plans for approximately contained by the contained	Arrangement Temporary Coastal Defence Feature Typical Section Permanent Coastal Defence Feature Typical Sections Permanent Coastal Defence Feature Adaptive Design Typical Section roval	1		24 June 2021  24 June 2021  27 May 2020	Limits due to a mapping/
2.5 2.5 2.6 Northe	- - - - - - - - - - - - - - - - - - -	SZC-SZ0100-XX-000-DRW-100262   SZC-SZ0100-XX-000-DRW-100263   SZC-SZ0100-XX-000-DRW-100264   and Ride Plans for apple   Northern Park and Ride Plans For Approval	Arrangement Temporary Coastal Defence Feature Typical Section Permanent Coastal Defence Feature Typical Sections Permanent Coastal Defence Feature Adaptive Design Typical Section roval	1	12	24 June 2021  24 June 2021  27 May 2020  2 January 2021	Limits due to a mapping/ boundary discrepancy and design refinement
2.5 2.5 2.6 Northe	= = = = = = = = = = = = = = = = = = =	SZC-SZ0100-XX-000-DRW-100262     SZC-SZ0100-XX-000-DRW-100263     SZC-SZ0100-XX-000-DRW-100264     and Ride Plans for apple	Arrangement Temporary Coastal Defence Feature Typical Section Permanent Coastal Defence Feature Typical Sections Permanent Coastal Defence Feature Adaptive Design Typical Section  roval  Northern Park And Ride Proposed Parameter Plan	1	12	24 June 2021  24 June 2021  27 May 2020	Limits due to a mapping/ boundary discrepancy and design refinement Minor reduction to the Order
2.5 2.5 2.6 Northe	- - - - - - - - - - - - - - - - - - -	SZC-SZ0100-XX-000- DRW-100262  SZC-SZ0100-XX-000- DRW-100263  SZC-SZ0100-XX-000- DRW-100264  and Ride Plans for apple of the plans for Approval  SZC-SZ0204-FP-000- DRW-100047	Arrangement Temporary Coastal Defence Feature Typical Section Permanent Coastal Defence Feature Typical Sections Permanent Coastal Defence Feature Adaptive Design Typical Section  roval  Northern Park And Ride Proposed Parameter Plan  Northern Park And Ride	1	12	24 June 2021  24 June 2021  27 May 2020  2 January 2021	Limits due to a mapping/ boundary discrepancy and design refinement  Minor reduction to the Order Limits due to a mapping/
2.5 2.5 2.6 Northe 2.6 2.6(A)	= = = = = = = = = = = = = = = = = = =	SZC-SZ0100-XX-000-DRW-100262	Arrangement Temporary Coastal Defence Feature Typical Section Permanent Coastal Defence Feature Typical Sections Permanent Coastal Defence Feature Adaptive Design Typical Section  roval  And Ride Proposed Parameter Plan  Northern Park And Ride Proposed General	1 1 2	12	24 June 2021  24 June 2021  27 May 2020  2 January 2021	Limits due to a mapping/ boundary discrepancy and design refinement  Minor reduction to the Order Limits due to a mapping/
2.5 2.5 2.6 Northe	= = = = = = = = = = = = = = = = = = =	SZC-SZ0100-XX-000- DRW-100262  SZC-SZ0100-XX-000- DRW-100263  SZC-SZ0100-XX-000- DRW-100264  and Ride Plans for apple of the plans for Approval  SZC-SZ0204-FP-000- DRW-100047	Arrangement Temporary Coastal Defence Feature Typical Section Permanent Coastal Defence Feature Typical Sections Permanent Coastal Defence Feature Adaptive Design Typical Section  roval  Northern Park And Ride Proposed Parameter Plan  Northern Park And Ride	1	12	24 June 2021  24 June 2021  27 May 2020  2 January 2021	Limits due to a mapping/ boundary discrepancy and design refinement  Minor reduction to the Order Limits due to a mapping/ boundary discrepancy and design
2.5 2.5 2.6 Northe 2.6 2.6(A)		SZC-SZ0100-XX-000-DRW-100262	Arrangement Temporary Coastal Defence Feature Typical Section Permanent Coastal Defence Feature Typical Sections Permanent Coastal Defence Feature Adaptive Design Typical Section  roval  And Ride Proposed Parameter Plan  Northern Park And Ride Proposed General	1 1 2	12	24 June 2021  24 June 2021  27 May 2020  2 January 2021	Limits due to a mapping/ boundary discrepancy and design refinement  Minor reduction to the Order Limits due to a mapping/ boundary discrepancy and design refinement  Minor reduction to the Order Limits due to a mapping/
2.5 2.5 2.6 Northe 2.6 2.6(A)		SZC-SZ0100-XX-000-DRW-100262	Arrangement Temporary Coastal Defence Feature Typical Section Permanent Coastal Defence Feature Typical Sections Permanent Coastal Defence Feature Adaptive Design Typical Section  roval  And Ride Proposed Parameter Plan  Northern Park And Ride Proposed General	1 1 2	12	24 June 2021  24 June 2021  27 May 2020  2 January 2021	Limits due to a mapping/ boundary discrepancy and design refinement  Minor reduction to the Order Limits due to a mapping/ boundary discrepancy and design refinement  Minor reduction to the Order






		Master	<b>Document List - Submissions</b>	Made to	the Planning In	spectorate	
Document No.	PINS Ref.	Document Title		Versio n	Status	Submission Date	Changes to Plans (where applicable)
2.6(A)	AS- 124	SZC-SZ0701-XX-000- DRW-100161	Northern Park And Ride Proposed Landscape Masterplan And Finished Levels	2		2 January 2021	Minor reduction to the Order Limits due to a mapping/ boundary discrepancy and desig refinement
2.6(A)	AS- 124	SZC-SZ0701-XX-000- DRW-100162	Northern Park And Ride Removal And Reinstatement Plan	2	1:	2 January 2021	Minor reduction to the Order Limits due to a mapping/ boundary discrepancy and designeement
.6 Northe	rn Park	and Ride Plans not for	approval				
2.6	<u>APP-</u> 035	Northern Park and Ride F Not for Approval	Plans	1	Superseded	27 May 2020	
2.6(A)	<u>AS-</u> <u>123</u>	SZC-SZ0100-XX-000- DRW-100066	Northern Park and Ride Existing Site Plan	2	12	2 January 2021	Minor reduction to the Order Limits due to a mapping/ boundary discrepancy and designefinement
	<u>AS-</u> 123	SZC-SZ0204-FP-000-	Northern Park and Ride		1:	2 January 2021	Minor reduction to the Order Limits due to a mapping/ boundary discrepancy and designefinement
2.6(A) 2.6(A)	AS- 123	DRW-100045  SZC-SZ0204-FP-000- DRW-100105	Northern Park and Ride Proposed Lighting and CCTV Plan Key Plan	2	1:	2 January 2021	Minor reduction to the Order Limits due to a mapping/ boundary discrepancy and designeement
2.6(A)	AS- 123	SZC-SZ0204-FP-000- DRW-100003	Northern Park and Ride Proposed Lighting and CCTV Plan - Sheet 1 of 4	2	1:	2 January 2021	Minor reduction to the Order Limits due to a mapping/ boundary discrepancy and design refinement
2.6(A)	<u>AS-</u> <u>123</u>	SZC-SZ0204-FP-000- DRW-100004	Northern Park and Ride Proposed Lighting and CCTV Plan - Sheet 2 of 4	2	1:	2 January 2021	Minor reduction to the Order Limits due to a mapping/ boundary discrepancy and design refinement
2.6(A)	<u>AS-</u> <u>123</u>	SZC-SZ0204-FP-000- DRW-100005	Northern Park and Ride Proposed Lighting and CCTV Plan - Sheet 3 of 4	2	1:	2 January 2021	Minor reduction to the Order Limits due to a mapping/ boundary discrepancy and design refinement
2.6(A)	<u>AS-</u> <u>123</u>	SZC-SZ0204-FP-000- DRW-100098	Northern Park and Ride Proposed Lighting and CCTV Plan - Sheet 4 of 4	2	1:	2 January 2021	Minor reduction to the Order Limits due to a mapping/ boundary discrepancy and design refinement
2.6(A)	<u>AS-</u> 123	SZC-SZ0204-FP-000- DRW-100106	Northern Park and Ride Proposed Signage Plan Key Plan	2	1:	2 January 2021	Minor reduction to the Order Limits due to a mapping/ boundary discrepancy and design refinement
2.6(A)	<u>APP-</u> 035	SZC-SZ0204-FP-000- DRW-100066	Northern Park and Ride Proposed Signage Plan - Sheet 1 of 4			27 May 2020	No change
2.6(A)	<u>APP-</u> <u>035</u>	SZC-SZ0204-FP-000- DRW-100067	Northern Park and Ride Proposed Signage Plan - Sheet 2 of 4	1		27 May 2020	No change
2.6(A)	<u>APP-</u> <u>035</u>	SZC-SZ0204-FP-000- DRW-100068	Northern Park and Ride Proposed Signage Plan - Sheet 3 of 4	1		27 May 2020	No change
2.6(A)	<u>AS-</u> <u>123</u>	SZC-SZ0204-FP-000- DRW-100101	Northern Park and Ride Proposed Signage Plan - Sheet 4 of 4	2		2 January 2021	Minor reduction to the Order Limits due to a mapping/ boundary discrepancy and design refinement
2.6(A)	<u>AS-</u> 123	SZC-SZ0204-FP-000- DRW-100069	Northern Park and Ride Existing and Proposed Cross Sections - Sheet 1 of 3	2	1:	2 January 2021	Minor reduction to the Order Limits due to a mapping/ boundary discrepancy and design refinement

Building better energy together





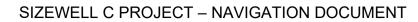
		Master	Document List - Submissions	Made to	the Planning In	spectorate	
Document No.	PINS Ref.	Document Title		Versio n	Status	Submission Date	Changes to Plans (where applicable)
2.6(A)	<u>AS-</u> <u>123</u>	SZC-SZ0204-FP-000- DRW-100070	Northern Park and Ride Existing and Proposed Cross Sections - Sheet 2 of 3	2	12	2 January 2021	Minor reduction to the Order Limits due to a mapping/ boundary discrepancy and design refinement
2.6(A)	<u>AS-</u> 123	SZC-SZ0204-FP-000- DRW-100100	Northern Park and Ride Existing and Proposed Cross Sections - Sheet 3 of 3	2	12	2 January 2021	Minor reduction to the Order Limits due to a mapping/ boundary discrepancy and design refinement
2.6(A)	AS- 123	SZC-SZ0204-FP-000- DRW-100043	Northern Park and Ride Proposed Site Points of Connection	2	12	2 January 2021	Minor reduction to the Order Limits due to a mapping/ boundary discrepancy and design refinement
2.6(A)	AS- 123	SZC-SZ0204-XX-000- DRW-100023	Northern Park And Ride Existing Utilities Layout And Diversions	2	12	2 January 2021	Minor reduction to the Order Limits due to a mapping/ boundary discrepancy and design refinement
2.6(A)	<u>APP-</u> 035	SZC-SZ0204-FP-000- DRW-100007	Northern Park and Ride Proposed Amenity / Welfare Building	1		27 May 2020	No change
2.6(A)	<u>APP-</u> 035	SZC-SZ0204-FP-000- DRW-100006	Northern Park and Ride Proposed Security Building	1		27 May 2020	No change
2.6(A)	<u>APP-</u> 035	SZC-SZ0204-FP-000- DRW-100060	Northern Park and Ride Proposed Security Booth	1		27 May 2020 27 May 2020	No change
2.6(A)	035 APP-	SZC-SZ0204-FP-000- DRW-100063	Northern Park and Ride Proposed Smoking Shelter	1		27 May 2020	No change
2.6(A)	035 APP- 035	SZC-SZ0204-FP-000- DRW-100061	Northern Park and Ride Proposed Cycle Shelter	1		27 May 2020	No change
2.6(A)		SZC-SZ0204-FP-000- DRW-100062	Northern Park and Ride Proposed Bus Shelter	1			No change
2.7 Southe	rn Park	and Ride for approval		1	Superseded	27 May 2020	
2.7	<u>APP-</u> 036	Southern Park and Ride F For Approval	Plans		·		
2.7(A)	<u>AS-</u> <u>125</u>	SZC-SZ0204-FP-000- DRW-100056	Southern Park And Ride Proposed Parameter Plan	2	12	2 January 2021	Reduction due to review of land ownership boundaries and design development
2.7(A)	<u>AS-</u> 125	SZC-SZ0204-FP-000- DRW-100009	Southern Park And Ride Proposed General Arrangement	2	12	2 January 2021	Reduction due to review of land ownership boundaries and design development
2.7(A)	<u>AS-</u> <u>125</u>	SZC-SZ0701-XX-000- DRW-100163	Southern Park And Ride Site Clearance Plan	2	12	2 January 2021	Reduction due to review of land ownership boundaries and design development
2.7(A)	<u>AS-</u> <u>125</u>	SZC-SZ0701-XX-000- DRW-100164	Southern Park And Ride Proposed Landscape Masterplan And Finished Levels	2	12	2 January 2021	Reduction due to review of land ownership boundaries and design development
2.7(A)	<u>AS-</u> 125	SZC-SZ0701-XX-000- DRW-100165	Southern Park And Ride Removal And Reinstatement Plan	2	12	2 January 2021	Reduction due to review of land ownership boundaries and design development
2.7(A)	<u>AS-</u> 125	SZC-SZ0204-XX-000- DRW-100525	Southern Park And Ride Highway Proposed General Arrangement Key Plan	2	12	2 January 2021	Reduction due to review of land ownership boundaries and design development





		Master	Document List - Submissions	Made to	the <u>Planning In</u>	spectorate	
Document No.	PINS Ref.	Document Title		Versio n	Status	Submission Date	Changes to Plans (where applicable)
2.7(A)	<u>AS-</u> 125	SZC-SZ0204-XX-000- DRW-100526	Southern Park And Ride Highway Proposed General Arrangement - Sheet 1 of 3	2		2 January 2021	Reduction due to review of land ownership boundaries and design development
2.1(A)	<u>AS-</u> 125	SZC-SZ0204-XX-000-	Southern Park And Ride Highway Proposed General	2	12	2 January 2021	Reduction due to review of land ownership boundaries and design development
2.7(A)	AS- 125	DRW-100527  SZC-SZ0204-XX-000- DRW-100528	Southern Park And Ride Highway Proposed General	2	12	2 January 2021	Reduction due to review of land ownership boundaries and design development
2.7(A) <b>2.7 Southe</b>	rn Park	and Ride not for appro	Arrangement - Sheet 3 of 3	2			
2.7	<u>APP-</u> 037	Southern Park and Ride I		1	Superseded	27 May 2020	
2.7(A)	AS- 126	SZC-SZ0100-XX-000- DRW-100065	Southern Park and Ride Existing Site Plan	2	12	2 January 2021	Reduction due to review of land ownership boundaries and design development
2.7(A)	<u>AS-</u> <u>126</u>	SZC-SZ0204-FP-000- DRW-100053	Southern Park and Ride Proposed Drainage Plan	2		2 January 2021	Reduction due to review of land ownership boundaries and design development
2.7(A)	<u>AS-</u> <u>126</u>	SZC-SZ0204-FP-000- DRW-100107	Southern Park and Ride Proposed Lighting and CCTV Plan Key Plan	2		2 January 2021	Reduction due to review of land ownership boundaries and design development
2.7(A)	<u>AS-</u> 126	SZC-SZ0204-FP-000- DRW-100011	Southern Park and Ride Proposed Lighting and CCTV Plan - Sheet 1 of 5	2	12	2 January 2021	Reduction due to review of land ownership boundaries and design development
2.7(A)	<u>AS-</u> <u>126</u>	SZC-SZ0204-FP-000- DRW-100012	Southern Park and Ride Proposed Lighting and CCTV Plan - Sheet 2 of 5	2	12	2 January 2021	Reduction due to review of land ownership boundaries and design development
2.7(A)	<u>AS-</u> 126	SZC-SZ0204-FP-000- DRW-100013	Southern Park and Ride Proposed Lighting and CCTV Plan - Sheet 3 of 5	2	12	2 January 2021	Reduction due to review of land ownership boundaries and design development
2.7(A)	AS- 126	SZC-SZ0204-FP-000- DRW-100054	Southern Park and Ride Proposed Lighting and CCTV Plan - Sheet 4 of 5	2	12	2 January 2021	Reduction due to review of land ownership boundaries and design development
2.7(A)	AS- 126	SZC-SZ0204-FP-000- DRW-100099	Southern Park and Ride Proposed Lighting and CCTV Plan - Sheet 5 of 5	2	12	2 January 2021	Reduction due to review of land ownership boundaries and design development
2.7(A)	<u>AS-</u> 126	SZC-SZ0204-FP-000- DRW-100108	Southern Park and Ride Proposed Signage Plan Key Plan	2		2 January 2021	Reduction due to review of land ownership boundaries and design development
2.7(A)	AS- 126	SZC-SZ0204-FP-000- DRW-100078	Southern Park and Ride Proposed Signage Plan - Sheet 1 of 4	2		2 January 2021	Reduction due to review of land ownership boundaries and design development
2.7(A)	AS- 126	SZC-SZ0204-FP-000- DRW-100079	Southern Park and Ride Proposed Signage Plan - Sheet 2 of 4	2		2 January 2021	Reduction due to review of land ownership boundaries and design development
2.7(A)	<u>AS-</u> <u>126</u>	SZC-SZ0204-FP-000- DRW-100080	Southern Park and Ride Proposed Signage Plan - Sheet 3 of 4	2	12	2 January 2021	Reduction due to review of land ownership boundaries and design development

Building better energy together





		Mastor	Document List - Submissions	Made to	the Planning Inc	spectorate	
Document No.	PINS Ref.	Document Title	Document List - Subinissions	Versio n	Status	Submission Date	Changes to Plans (where applicable)
2.7(A)	<u>AS-</u> 126	SZC-SZ0204-FP-000- DRW-100081	Southern Park and Ride Proposed Signage Plan - Sheet 4 of 4	2		2 January 2021	Reduction due to review of land ownership boundaries and design development
2.7(A)	<u>AS-</u> 126	SZC-SZ0204-FP-000- DRW-100082	Southern Park and Ride Existing and Proposed Cross Sections - Sheet 1 of 4	2	12	2 January 2021	Reduction due to review of land ownership boundaries and design development
	<u>AS-</u> <u>126</u>	SZC-SZ0204-FP-000- DRW-100083	Southern Park and Ride Existing and Proposed Cross Sections - Sheet 2 of 4	2	12	2 January 2021	Reduction due to review of land ownership boundaries and design development
2.7(A) 2.7(A)	<u>AS-</u> 126	SZC-SZ0204-FP-000- DRW-100084	Southern Park and Ride Existing and Proposed Cross Sections - Sheet 3 of	2	12	2 January 2021	Reduction due to review of land ownership boundaries and design development
2.7(A)	<u>AS-</u> 126	SZC-SZ0204-FP-000- DRW-100085	Southern Park and Ride Existing and Proposed Cross Sections - Sheet 4 of	2	12	2 January 2021	Reduction due to review of land ownership boundaries and design development
2.7(A)	<u>AS-</u> 126	SZC-SZ0204-FP-000- DRW-100051	Southern Park and Ride Proposed Site Points of Connection	2	12	2 January 2021	Reduction due to review of land ownership boundaries and design development
2.7(A)	<u>AS-</u> <u>126</u>	SZC-SZ0204-XX-000- DRW-100449	Southern Park And Ride Existing Utilities Layout	2	12	2 January 2021	Reduction due to review of land ownership boundaries and design development
2.7(A)	<u>APP-</u> <u>037</u>	SZC-SZ0204-FP-000- DRW-100015	Southern Park and Ride Proposed Amenity / Welfare Building	1		27 May 2020	No change
2.7(A)	<u>APP-</u> <u>037</u>	SZC-SZ0204-FP-000- DRW-100014	Southern Park and Ride Proposed Security Building	1		27 May 2020	No change
2.7(A)	<u>APP-</u> <u>037</u>	SZC-SZ0204-FP-000- DRW-100071	Southern Park and Ride Proposed Security Booth	1		27 May 2020	No change
2.7(A)	<u>APP-</u> 037	SZC-SZ0204-FP-000- DRW-100075	Southern Park and Ride Proposed Postal Consolidation Building	1		27 May 2020	No change
2.7(A)	<u>APP-</u> 037	SZC-SZ0204-FP-000- DRW-100074	Southern Park and Ride Proposed Smoking Shelter	1		27 May 2020	No change
2.7(A)	<u>APP-</u> 037	SZC-SZ0204-FP-000- DRW-100072	Southern Park and Ride Proposed Cycle Shelter	1		27 May 2020	No change
2.7(A)	APP- 037 AS- 126	SZC-SZ0204-FP-000- DRW-100073	Southern Park and Ride Proposed Bus Shelter Southern Park And Ride	1	12	27 May 2020 2 January 2021	No change  Reduction due to review of land ownership boundaries and design
2.7(A)	AS- 126	SZC-SZ0204-XX-000- DRW-100028 SZC-SZ0204-XX-000-	Proposed Road Signage Plan - Key Plan Southern Park And Ride Proposed Road Signage	2	12	2 January 2021	development  Reduction due to review of land ownership boundaries and design
2.7(A)	AS- 126	DRW-100029 SZC-SZ0204-XX-000-	Plan - Sheet 1 of 2 Southern Park And Ride Proposed Road Signage	2	12	2 January 2021	development  Reduction due to review of land ownership boundaries and design
2.7(A) 2.8 Two Vi	  lage B	DRW-100030  ypass Plans for approve	Plan - Sheet 2 of 2	2			development
2.8	APP- 038	Two Village Bypass Plans For Approval		1	Superseded	27 May 2020	
2.8(A)	<u>AS-</u> 128	SZC-SZ0204-XX-000- DRW-100038	Two Village Bypass Proposed General Arrangement And Profiles - Sheet 1 of 2	2	12	2 January 2021	Increased Order Limits due to design changes, additional indicative western construction compound and changes to key.

Building better energy together



		Master I	Document List - Submissions	Made to	the Planning In	spectorate	
D	DINIO	WidStell L	Jocument List - Subinissions		the Flamming in		Changes to Plans (where
Document No.	PINS Ref.	Document Title		Versio n	Status	Submission Date	applicable)
140.	AS- 128	Bocament Title	Two Village Bypass Proposed General			2 January 2021	Increased Order Limits due to design changes, additional
0.0(4)	120	SZC-SZ0204-XX-000-	Arrangement And Profiles -				indicative western construction
2.8(A)	AS-	DRW-100522	Sheet 2 of 2 Two Village Bypass	2	12	2 January 2021	compound and changes to key.
	128		A12/A1094 Eastern			2 danidary 2021	
2.8(A)		SZC-SZ0204-XX-000- DRW-100039	Roundabout Proposed General Arrangement	2			Change to key ('Indicative Construction Compound Areas')
	AS-		Two Village Bypass A12		12	2 January 2021	,
	<u>128</u>	SZC-SZ0204-XX-000-	Western Roundabout Proposed General				
2.8(A)		DRW-100040	Arrangement	2			Changes to key
	<u>APP-</u> 038		Two Village Bypass A12/A1094 Eastern			27 May 2020	
	030	SZC-SZ0204-XX-000-	Roundabout Proposed				
2.8(A)	4.00	DRW-100450	Profiles	1		07.14	No change
	<u>APP-</u> 038	SZC-SZ0204-XX-000-	Two Village Bypass A12 Western Roundabout			27 May 2020	
2.8(A)		DRW-100451	Proposed Profiles	1			No change
	AS-	SZC-SZ0204-XX-000-	Two Village Bypass Proposed Staggered				Increased order limits due to design changes and changes to
2.8(A)	128	DRW-100452	Junction Plan And Profiles	2	12	2 January 2021	key.
- ( )	APP-		River Alde Overbridge			27 May 2020	,
2.8(A)	038	SZC-SZ0204-XX-000- DRW-100293	Proposed General Arrangement And Elevation	1			No change
2.0(A)	APP-	DKW-100293	Foxburrow Wood	'		27 May 2020	No change
	038		Footbridge Proposed			•	
2.8(A)		SZC-SZ0204-XX-000- DRW-100290	General Arrangement And Elevation	1			No change
2.0(11)	AS-	B1(VV 100200	Lievation	·			Increased order limits due to
	<u>128</u>		Two Village Bypass				design changes, addition of
		SZC-SZ0701-XX-000-	Proposed Landscape Masterplan And Finished				indicative floodplain grassland mitigation area and changes to
2.8(A)		DRW-100166	Levels - Sheet 1 of 2	2		2 January 2021	key.
	<u>AS-</u> 128		Two Village Bypass Proposed Landscape		12	2 January 2021	Increased order limits due to
	120	SZC-SZ0701-XX-000-	Masterplan And Finished				design changes and changes to
2.8(A)	4.0	DRW-100167	Levels - Sheet 2 of 2	2			key.
	<u>AS-</u> 128	SZC-SZ0701-XX-000-	Two Village Bypass Site Clearance Plan - Sheet 1 of		12	2 January 2021	Increased order limits due to design changes and changes to
2.8(A)		DRW-100168	2	2			key.
	<u>AS-</u>		Two Village Bypass Site		12	2 January 2021	
	<u>128</u>	SZC-SZ0701-XX-000-	Clearance Plan - Sheet 2 of				Increased order limits due to
2.8(A)	logo Pi	DRW-100169	2	2			design changes
2.6 I WO VII	APP-	pass plans not for appr	Ovai	1	Superseded	27 May 2020	
2.8	039	Two Village Bypass Plans Not For Approval			·	,	
	<u>AS-</u>	SZC-SZ0100-XX-DRW-	Existing Site Plan - Sheet 1		12	2 January 2021	Increased order limits due to
2.8(A)	129	100092	of 2	2	11	2 January 2021	design changes
2.8(A)	<u>AS-</u> 129	SZC-SZ0100-XX-DRW- 100093	Existing Site Plan - Sheet 2 of 2	2	12	2 January 2021	Increased order limits due to design changes
- ( )	AS-	SZC-SZ0204-XX-000-	Two Village Bypass Cross		12	2 January 2021	Increased order limits due to
2.8(A)	<u>129</u>	DRW-100443	Sections	2			design changes
	<u>APP-</u> 039		Foxburrow Wood			27 May 2020	
0.0(4)	000	SZC-SZ0204-XX-000-	Footbridge Key Plan For				No Change
2.8(A)	APP-	DRW-100291	Cross Sections	1		27 May 2020	No Change
	039	SZC-SZ0204-XX-000-	Foxburrow Wood Footbridge Proposed Cross			<b>,</b>	
2.8(A)		DRW-100292	Sections Flooring Problem Cross	1			No Change
	APP-					27 May 2020	
	039	SZC-SZ0204-XX-000-	River Alde Overbridge Key				
2.8(A)	APP-	DRW-100294	Plan For Cross Sections	1		27 May 2020	No Change
	039	070 070004 \\\\\\\\\\\\\\\\\\\\\\\\\\\\\	Discon Alde Occ. 1.11			27 May 2020	
2.8(A)		SZC-SZ0204-XX-000- DRW-100295	River Alde Overbridge Proposed Cross Sections	1			No Change
2.0(/1)	APP-	2.11. 100200		'		27 May 2020	
	039	SZC-SZ0204-XX-000-	Two Village Bypass Existing				Increased order limits due to
2.8(A)		DRW-100453	Utilities Plan Key Plan	2			design changes

Building better energy together



# **NOT PROTECTIVELY MARKED**

	T	Master	Document List - Submissions	Made to	the Planning In	spectorate	
Document No.	PINS Ref.	Document Title		Versio n	Status	Submission Date	Changes to Plans (where applicable)
	APP-					27 May 2020	
2.8(A)	039	SZC-SZ0204-XX-000- DRW-100454	Two Village Bypass Existing Utilities Plan Sheet 1 of 4	2			Increased order limits due to design changes
	APP-					27 May 2020	
	039	SZC-SZ0204-XX-000-	Two Village Bypass Existing				Increased order limits due to
2.8(A)	ADD	DRW-100455	Utilities Plan Sheet 2 of 4	2		07 Marri 0000	design changes
	<u>APP-</u> 039					27 May 2020	
2.0(4)	<u> </u>	SZC-SZ0204-XX-000- DRW-100456	Two Village Bypass Existing Utilities Plan Sheet 3 of 4	2			Increased order limits due to
2.8(A)	AS-	DRW-100450	Othitles Plan Sheet 3 of 4	2	1	2 January 2021	design changes
	129	SZC-SZ0204-XX-000-	Two Village Bypass Existing				Increased order limits due to
2.8(A)		DRW-100523	Utilities Plan Sheet 4 of 4	2			design changes
- ( /	AS-		Two Village Bypass		1	2 January 2021	3 3
	<u>129</u>	SZC-SZ0204-XX-000-	Proposed Drainage Plan				Increased order limits due to
2.8(A)		DRW-100444	Sheet 1 of 2	2			design changes
	<u>AS-</u>		Two Village Bypass		1	2 January 2021	
	<u>129</u>	SZC-SZ0204-XX-000-	Proposed Drainage Plan				Increased order limits due to
2.8(A)	4.0	DRW-100445	Sheet 2 of 2	2		0.1	design changes
	<u>AS-</u> 129		Two Village Bypass		1	2 January 2021	
	123		A12/A1094 Western				Addition of indicative western
0.0(4)		SZC-SZ0204-XX-000-	Roundabout Proposed	0			construction compound and
2.8(A)	AS-	DRW-100447	Street Lighting Plan	2	1	2 January 2021	changes to key.
	129		Two Village Bypass		'	2 0411441 2021	
		SZC-SZ0204-XX-000-	A12/A1094 Eastern				
2.8(A)		DRW-100446	Roundabout Proposed Street Lighting Plan	2			Changes to key
				_			,g
2.9 Yoxfor	d Roun	dabout and Other High	vay Improvement Plans - Yo	oxford R			val
2.9 Yoxfor	d Roun	dabout and Other Highy	vay Improvement Plans - Yo	oxford R	Superseded	ans for approv	val
	APP-	Yoxford Roundabout and	Other Highway Improvement	oxford R			val
2.9 Yoxford			Other Highway Improvement	1	Superseded		val
	<u>APP-</u> 040	Yoxford Roundabout and Plans - Yoxford Roundabo	Other Highway Improvement out Plans For Approval	oxford R 1		27 May 2020	val
2.9	<u>APP-</u> 040	Yoxford Roundabout and Plans - Yoxford Roundabout Avoxford Roundabout and	Other Highway Improvement out Plans For Approval Other Highway Improvement	1	Superseded	27 May 2020 12 January	val
	<u>APP-</u> 040	Yoxford Roundabout and Plans - Yoxford Roundabo	Other Highway Improvement out Plans For Approval Other Highway Improvement out Plans For Approval	1	Superseded	27 May 2020	Minor reduction to the Order
2.9	APP- 040 AS- 132	Yoxford Roundabout and Plans - Yoxford Roundabout and Yoxford Roundabout and Plans - Yoxford Roundabout	Other Highway Improvement out Plans For Approval Other Highway Improvement out Plans For Approval Yoxford Roundabout	1	Superseded	27 May 2020 12 January	Minor reduction to the Order Limits due to a mapping/boundar
2.9	<u>APP-</u> 040	Yoxford Roundabout and Plans - Yoxford Roundabout Avoxford Roundabout and	Other Highway Improvement out Plans For Approval Other Highway Improvement out Plans For Approval	1	Superseded	27 May 2020 12 January	Minor reduction to the Order
2.9 2.9(A)	APP- 040 AS- 132 REP 2-012 REP	Yoxford Roundabout and Plans - Yoxford Roundabout and Plans - Yoxford Roundabout and Plans - Yoxford Roundabout SZC-SZ0204-XX-000-DRW-100019	Other Highway Improvement out Plans For Approval  Other Highway Improvement out Plans For Approval  Yoxford Roundabout Proposed General Arrangement	2	Superseded	27 May 2020 12 January 2021	Minor reduction to the Order Limits due to a mapping/boundar
2.9 2.9(A)	APP- 040  AS- 132  REP 2-012  REP 2-012	Yoxford Roundabout and Plans - Yoxford Roundabout and Plans - Yoxford Roundabout and Plans - Yoxford Roundabout SZC-SZ0204-XX-000-	Other Highway Improvement out Plans For Approval  Other Highway Improvement out Plans For Approval  Yoxford Roundabout Proposed General	2	Superseded	27 May 2020 12 January 2021 2 January 2021 27 May 2020	Minor reduction to the Order Limits due to a mapping/boundar discrepancy
2.9(A) 2.9(B)	APP- 040  AS- 132  REP 2-012  REP 2-012  REP	Yoxford Roundabout and Plans - Yoxford Roundabout and Plans - Yoxford Roundabout and Plans - Yoxford Roundabout SZC-SZ0204-XX-000-DRW-100019	Other Highway Improvement out Plans For Approval  Other Highway Improvement out Plans For Approval  Yoxford Roundabout Proposed General Arrangement  Yoxford Roundabout	2	Superseded	27 May 2020 12 January 2021 2 January 2021	Minor reduction to the Order Limits due to a mapping/boundar discrepancy  n/a  Updated to correct an error. It
2.9(A) 2.9(B)	APP- 040  AS- 132  REP 2-012  REP 2-012	Yoxford Roundabout and Plans - Yoxford Roundabout and Plans - Yoxford Roundabout and Plans - Yoxford Roundabout SZC-SZ0204-XX-000-DRW-100019	Other Highway Improvement out Plans For Approval  Other Highway Improvement out Plans For Approval  Yoxford Roundabout Proposed General Arrangement  Yoxford Roundabout	2	Superseded	27 May 2020 12 January 2021 2 January 2021 27 May 2020	Minor reduction to the Order Limits due to a mapping/boundar discrepancy  n/a  Updated to correct an error. It was previously incorrectly not
2.9(A) 2.9(B)	APP- 040  AS- 132  REP 2-012  REP 2-012  REP	Yoxford Roundabout and Plans - Yoxford Roundabout and Plans - Yoxford Roundabout and Plans - Yoxford Roundabout SZC-SZ0204-XX-000-DRW-100019	Other Highway Improvement out Plans For Approval  Other Highway Improvement out Plans For Approval  Yoxford Roundabout Proposed General Arrangement  Yoxford Roundabout	2	Superseded	27 May 2020 12 January 2021 2 January 2021 27 May 2020	Minor reduction to the Order Limits due to a mapping/boundar discrepancy  n/a  Updated to correct an error. It was previously incorrectly not showing the existing highway to
2.9(A) 2.9(B)	APP- 040  AS- 132  REP 2-012  REP 2-012  REP	Yoxford Roundabout and Plans - Yoxford Roundabout and Plans - Yoxford Roundabout and Plans - Yoxford Roundabout SZC-SZ0204-XX-000-DRW-100019	Other Highway Improvement out Plans For Approval  Other Highway Improvement out Plans For Approval  Yoxford Roundabout Proposed General Arrangement  Yoxford Roundabout Proposed Longsections	2	Superseded	27 May 2020 12 January 2021 2 January 2021 27 May 2020	Minor reduction to the Order Limits due to a mapping/boundar discrepancy  n/a  Updated to correct an error. It was previously incorrectly not showing the existing highway to the south of the new roundabout (the hatched area just north of the
2.9(A) 2.9(B)	APP- 040  AS- 132  REP 2-012  REP 2-012  REP	Yoxford Roundabout and Plans - Yoxford Roundabout and Plans - Yoxford Roundabout and Plans - Yoxford Roundabout SZC-SZ0204-XX-000-DRW-100019  SZC-SZ0204-XX-000-DRW-100020	Other Highway Improvement out Plans For Approval  Other Highway Improvement out Plans For Approval  Yoxford Roundabout Proposed General Arrangement  Yoxford Roundabout Proposed Longsections  Yoxford Roundabout Proposed Landscape	2	Superseded	27 May 2020 12 January 2021 2 January 2021 27 May 2020	Minor reduction to the Order Limits due to a mapping/boundar discrepancy  n/a  Updated to correct an error. It was previously incorrectly not showing the existing highway to the south of the new roundabout (the hatched area just north of th protected flora) as being
2.9(A) 2.9(B) 2.9(B)	APP- 040  AS- 132  REP 2-012  REP 2-012  REP	Yoxford Roundabout and Plans - Yoxford Roundabout and Plans - Yoxford Roundabout and Plans - Yoxford Roundabout SZC-SZ0204-XX-000-DRW-100019  SZC-SZ0204-XX-000-DRW-100020	Other Highway Improvement out Plans For Approval  Other Highway Improvement out Plans For Approval  Yoxford Roundabout Proposed General Arrangement  Yoxford Roundabout Proposed Longsections  Yoxford Roundabout Proposed Landscape Masterplan And Finished	2 2	Superseded	27 May 2020 12 January 2021 2 January 2021 27 May 2020	Minor reduction to the Order Limits due to a mapping/boundar discrepancy  n/a  Updated to correct an error. It was previously incorrectly not showing the existing highway to the south of the new roundabout (the hatched area just north of th protected flora) as being converted to use by non-
2.9(A) 2.9(B)	APP- 040  AS- 132  REP 2-012  REP 2-012  REP 2-012	Yoxford Roundabout and Plans - Yoxford Roundabout and Plans - Yoxford Roundabout and Plans - Yoxford Roundabout SZC-SZ0204-XX-000-DRW-100019  SZC-SZ0204-XX-000-DRW-100020	Other Highway Improvement out Plans For Approval  Other Highway Improvement out Plans For Approval  Yoxford Roundabout Proposed General Arrangement  Yoxford Roundabout Proposed Longsections  Yoxford Roundabout Proposed Landscape	2	Superseded Superseded	27 May 2020 12 January 2021 2 January 2021 27 May 2020	Minor reduction to the Order Limits due to a mapping/boundar discrepancy  n/a  Updated to correct an error. It was previously incorrectly not showing the existing highway to the south of the new roundabout (the hatched area just north of th protected flora) as being
2.9(A) 2.9(B) 2.9(B)	APP- 040  AS- 132  REP 2-012  REP 2-012  REP 2-012	Yoxford Roundabout and Plans - Yoxford Roundabout and Plans - Yoxford Roundabout and Plans - Yoxford Roundabout SZC-SZ0204-XX-000-DRW-100019  SZC-SZ0204-XX-000-DRW-100020  SZC-SZ0701-XX-000-DRW-100179	Other Highway Improvement out Plans For Approval  Other Highway Improvement out Plans For Approval  Yoxford Roundabout Proposed General Arrangement  Yoxford Roundabout Proposed Longsections  Yoxford Roundabout Proposed Landscape Masterplan And Finished	2 2	Superseded Superseded	27 May 2020  12 January 2021  2 January 2021  27 May 2020 2 June 2021	Minor reduction to the Order Limits due to a mapping/boundar discrepancy  n/a  Updated to correct an error. It was previously incorrectly not showing the existing highway to the south of the new roundabout (the hatched area just north of th protected flora) as being converted to use by non- motorised users.  Minor reduction to the Order Limits due to a mapping/boundar
2.9(A) 2.9(B) 2.9(B)	APP- 040  AS- 132  REP 2-012  REP 2-012  REP 2-012	Yoxford Roundabout and Plans - Yoxford Roundabout and Plans - Yoxford Roundabout and Plans - Yoxford Roundabout SZC-SZ0204-XX-000-DRW-100019  SZC-SZ0204-XX-000-DRW-100020	Other Highway Improvement out Plans For Approval  Other Highway Improvement out Plans For Approval  Yoxford Roundabout Proposed General Arrangement  Yoxford Roundabout Proposed Longsections  Yoxford Roundabout Proposed Landscape Masterplan And Finished Levels	2 2	Superseded Superseded	27 May 2020  12 January 2021  2 January 2021  27 May 2020 2 June 2021	Minor reduction to the Order Limits due to a mapping/boundar discrepancy  n/a  Updated to correct an error. It was previously incorrectly not showing the existing highway to the south of the new roundabout (the hatched area just north of th protected flora) as being converted to use by non- motorised users.  Minor reduction to the Order
2.9(A) 2.9(B) 2.9(B) 2.9(B)	APP- 040  AS- 132  REP 2-012  REP 2-012  REP 2-012	Yoxford Roundabout and Plans - Yoxford Roundabout and Plans - Yoxford Roundabout and Plans - Yoxford Roundabout SZC-SZ0204-XX-000-DRW-100019  SZC-SZ0204-XX-000-DRW-100020  SZC-SZ0701-XX-000-DRW-100179  SZC-SZ0701-XX-000-DRW-100178	Other Highway Improvement out Plans For Approval  Other Highway Improvement out Plans For Approval  Yoxford Roundabout Proposed General Arrangement  Yoxford Roundabout Proposed Longsections  Yoxford Roundabout Proposed Landscape Masterplan And Finished Levels  Yoxford Roundabout Site	1 2 2 1 3 3 2	Superseded Superseded	27 May 2020  12 January 2021  2 January 2020 2 June 2021  2 January 2021	Minor reduction to the Order Limits due to a mapping/boundar discrepancy  n/a  Updated to correct an error. It was previously incorrectly not showing the existing highway to the south of the new roundabout (the hatched area just north of th protected flora) as being converted to use by non- motorised users.  Minor reduction to the Order Limits due to a mapping/boundar discrepancy
2.9(A) 2.9(B) 2.9(B) 2.9(B)	APP- 040  AS- 132  REP 2-012  REP 2-012  REP 2-012	Yoxford Roundabout and Plans - Yoxford Roundabout and Plans - Yoxford Roundabout and Plans - Yoxford Roundabout SZC-SZ0204-XX-000-DRW-100019  SZC-SZ0204-XX-000-DRW-100020  SZC-SZ0701-XX-000-DRW-100179  SZC-SZ0701-XX-000-DRW-100178	Other Highway Improvement out Plans For Approval  Other Highway Improvement out Plans For Approval  Yoxford Roundabout Proposed General Arrangement  Yoxford Roundabout Proposed Longsections  Yoxford Roundabout Proposed Landscape Masterplan And Finished Levels  Yoxford Roundabout Site Clearance Plan	1 2 2 1 3 3 2	Superseded Superseded	27 May 2020  12 January 2021  2 January 2020 2 June 2021  2 January 2021	Minor reduction to the Order Limits due to a mapping/boundar discrepancy  n/a  Updated to correct an error. It was previously incorrectly not showing the existing highway to the south of the new roundabout (the hatched area just north of th protected flora) as being converted to use by non- motorised users.  Minor reduction to the Order Limits due to a mapping/boundar discrepancy  proval  Minor reduction to the Order
2.9(A) 2.9(B) 2.9(B) 2.9(B) 2.9(B) 2.9(B)	APP- 040  AS- 132  REP 2-012  REP 2-012  REP 2-012  REP 2-012	Yoxford Roundabout and Plans - Yoxford Roundabout SZC-SZ0204-XX-000-DRW-100019  SZC-SZ0204-XX-000-DRW-100179  SZC-SZ0701-XX-000-DRW-100178  dabout and Other Highway SZC-SZ0100-XX-000-	Other Highway Improvement out Plans For Approval  Other Highway Improvement out Plans For Approval  Yoxford Roundabout Proposed General Arrangement  Yoxford Roundabout Proposed Longsections  Yoxford Roundabout Proposed Landscape Masterplan And Finished Levels  Yoxford Roundabout Site Clearance Plan  way Improvement Plans - Yox	2 2 1 3 2 2 0xford R	Superseded Superseded  1  oundabout Pl	27 May 2020  12 January 2021  27 May 2020  2 June 2021  2 January 2021  2 January 2021	Minor reduction to the Order Limits due to a mapping/boundar discrepancy  n/a  Updated to correct an error. It was previously incorrectly not showing the existing highway to the south of the new roundabout (the hatched area just north of the protected flora) as being converted to use by non- motorised users.  Minor reduction to the Order Limits due to a mapping/boundar discrepancy  proval  Minor reduction to the Order Limits due to a mapping/boundar
2.9(A) 2.9(B) 2.9(B) 2.9(B)	APP- 040  AS- 132  REP 2-012  REP 2-012  REP 2-012  REP 2-012	Yoxford Roundabout and Plans - Yoxford Roundabout and Plans - Yoxford Roundabout and Plans - Yoxford Roundabout SZC-SZ0204-XX-000-DRW-100019  SZC-SZ0204-XX-000-DRW-100020  SZC-SZ0701-XX-000-DRW-100179  SZC-SZ0701-XX-000-DRW-100178  dabout and Other Hight	Other Highway Improvement out Plans For Approval  Other Highway Improvement out Plans For Approval  Yoxford Roundabout Proposed General Arrangement  Yoxford Roundabout Proposed Longsections  Yoxford Roundabout Proposed Landscape Masterplan And Finished Levels  Yoxford Roundabout Site Clearance Plan	1 2 2 1 3 3 2	Superseded Superseded  1  oundabout Pl	27 May 2020  12 January 2021  2 January 2020 2 June 2021  2 January 2021	Minor reduction to the Order Limits due to a mapping/boundar discrepancy  n/a  Updated to correct an error. It was previously incorrectly not showing the existing highway to the south of the new roundabout (the hatched area just north of th protected flora) as being converted to use by non- motorised users.  Minor reduction to the Order Limits due to a mapping/boundar discrepancy  proval  Minor reduction to the Order
2.9(A) 2.9(B) 2.9(B) 2.9(B) 2.9(B) 2.9(B)	APP- 040  AS- 132  REP 2-012  REP 2-012  REP 2-012  REP 2-012	Yoxford Roundabout and Plans -	Other Highway Improvement out Plans For Approval  Other Highway Improvement out Plans For Approval  Yoxford Roundabout Proposed General Arrangement  Yoxford Roundabout Proposed Longsections  Yoxford Roundabout Proposed Landscape Masterplan And Finished Levels  Yoxford Roundabout Site Clearance Plan  way Improvement Plans - Young Improvement Plans - Youndabout Plans - Youn	2 2 1 3 2 2 0xford R	Superseded Superseded  1  oundabout Pl	27 May 2020  12 January 2021  27 May 2020  2 June 2021  2 January 2021  2 January 2021	Minor reduction to the Order Limits due to a mapping/boundar discrepancy  n/a  Updated to correct an error. It was previously incorrectly not showing the existing highway to the south of the new roundabout (the hatched area just north of the protected flora) as being converted to use by non- motorised users.  Minor reduction to the Order Limits due to a mapping/boundar discrepancy  proval  Minor reduction to the Order Limits due to a mapping/boundar
2.9(A)  2.9(B)  2.9(B)  2.9(B)  2.9(B)  2.9(A)	APP- 040  AS- 132  REP 2-012  REP 2-012  REP 2-012  REP 2-012  AS- 134  APP-	Yoxford Roundabout and Plans - Yoxford Roundabout SZC-SZ0204-XX-000-DRW-100019  SZC-SZ0204-XX-000-DRW-100179  SZC-SZ0701-XX-000-DRW-100178  dabout and Other Highway SZC-SZ0100-XX-000-DRW-100067  SZC-SZ0204-XX-000-DRW-100067	Other Highway Improvement out Plans For Approval  Other Highway Improvement out Plans For Approval  Yoxford Roundabout Proposed General Arrangement  Yoxford Roundabout Proposed Longsections  Yoxford Roundabout Proposed Landscape Masterplan And Finished Levels  Yoxford Roundabout Site Clearance Plan  way Improvement Plans - Youndabout	2 2 1 3 2 2 2 2 2 2 2 2 2 2 2 2 2 2 2 2	Superseded Superseded  1  oundabout Pl	27 May 2020  12 January 2021  27 May 2020  27 May 2020  2 June 2021  2 January 2021  ans not for ap  2 January 2021	Minor reduction to the Order Limits due to a mapping/boundar discrepancy  n/a  Updated to correct an error. It was previously incorrectly not showing the existing highway to the south of the new roundabout (the hatched area just north of th protected flora) as being converted to use by non- motorised users.  Minor reduction to the Order Limits due to a mapping/boundar discrepancy  proval  Minor reduction to the Order Limits due to a mapping/boundar discrepancy
2.9(A)  2.9(B)  2.9(B)  2.9(B)  2.9(B)  2.9(B)	APP- 040  AS- 132  REP 2-012  REP 2-012  REP 2-012  AS- 134  APP- 041	Yoxford Roundabout and Plans -	Other Highway Improvement out Plans For Approval  Other Highway Improvement out Plans For Approval  Yoxford Roundabout Proposed General Arrangement  Yoxford Roundabout Proposed Longsections  Yoxford Roundabout Proposed Landscape Masterplan And Finished Levels  Yoxford Roundabout Site Clearance Plan  way Improvement Plans - Young Improvement Plans - Youndabout Plans - Youn	2 2 1 3 2 2 0xford R	Superseded Superseded  1  coundabout Pl	27 May 2020  12 January 2021  27 May 2020 2 January 2021	Minor reduction to the Order Limits due to a mapping/boundar discrepancy  n/a  Updated to correct an error. It was previously incorrectly not showing the existing highway to the south of the new roundabout (the hatched area just north of th protected flora) as being converted to use by non- motorised users.  Minor reduction to the Order Limits due to a mapping/boundar discrepancy  proval  Minor reduction to the Order Limits due to a mapping/boundar discrepancy
2.9(A)  2.9(B)  2.9(B)  2.9(B)  2.9(B)  2.9(A)	APP- 040  AS- 132  REP 2-012  REP 2-012  REP 2-012  AS- 134  APP- 041  AS- 134	Yoxford Roundabout and Plans - Yoxford Roundabout SZC-SZ0204-XX-000-DRW-100019  SZC-SZ0204-XX-000-DRW-100179  SZC-SZ0701-XX-000-DRW-100178  dabout and Other Highword SZC-SZ0100-XX-000-DRW-100067  SZC-SZ0204-XX-000-DRW-100067	Other Highway Improvement out Plans For Approval  Other Highway Improvement out Plans For Approval  Yoxford Roundabout Proposed General Arrangement  Yoxford Roundabout Proposed Longsections  Yoxford Roundabout Proposed Landscape Masterplan And Finished Levels  Yoxford Roundabout Site Clearance Plan  way Improvement Plans - Youndabout Proposed Cross Sections	2 2 1 3 2 2 2 2 2 2 2 2 2 2 2 2 2 2 2 2	Superseded Superseded  1  coundabout Pl	27 May 2020  12 January 2021  27 May 2020  27 May 2020  2 June 2021  2 January 2021  ans not for ap  2 January 2021	Minor reduction to the Order Limits due to a mapping/boundar discrepancy  n/a  Updated to correct an error. It was previously incorrectly not showing the existing highway to the south of the new roundabout (the hatched area just north of th protected flora) as being converted to use by non- motorised users.  Minor reduction to the Order Limits due to a mapping/boundar discrepancy  proval  Minor reduction to the Order Limits due to a mapping/boundar discrepancy  n/a  Minor reduction to the Order
2.9(A)  2.9(B)  2.9(B)  2.9(B)  2.9(B)  2.9(A)  2.9(A)	APP- 040  AS- 132  REP 2-012  REP 2-012  REP 2-012  AS- 134  APP- 041	Yoxford Roundabout and Plans - Yoxford Roundabout SZC-SZ0204-XX-000-DRW-100019  SZC-SZ0204-XX-000-DRW-100179  SZC-SZ0701-XX-000-DRW-100178  dabout and Other Highway SZC-SZ0100-XX-000-DRW-100067  SZC-SZ0204-XX-000-DRW-100021  SZC-SZ0204-XX-000-DRW-100021	Other Highway Improvement out Plans For Approval  Other Highway Improvement out Plans For Approval  Yoxford Roundabout Proposed General Arrangement  Yoxford Roundabout Proposed Longsections  Yoxford Roundabout Proposed Landscape Masterplan And Finished Levels  Yoxford Roundabout Site Clearance Plan  way Improvement Plans - You Existing Site Plan  Yoxford Roundabout Proposed Cross Sections  Yoxford Roundabout	2 2 1 1 2 2 2 2 2 2 2 2 2 2 2 2 2 2 2 2	Superseded Superseded  1  coundabout Pl	27 May 2020  12 January 2021  27 May 2020 2 January 2021	Minor reduction to the Order Limits due to a mapping/boundar discrepancy  n/a  Updated to correct an error. It was previously incorrectly not showing the existing highway to the south of the new roundabout (the hatched area just north of th protected flora) as being converted to use by non- motorised users.  Minor reduction to the Order Limits due to a mapping/boundar discrepancy  proval  Minor reduction to the Order Limits due to a mapping/boundar discrepancy  n/a  Minor reduction to the Order
2.9(A)  2.9(B)  2.9(B)  2.9(B)  2.9(B)  2.9(A)	APP-040  AS-132  REP 2-012  REP 2-012  REP 2-012  AS-134  APP-041  AS-134  APP-041  AS-134	Yoxford Roundabout and Plans - Yoxford Roundabout SZC-SZ0204-XX-000-DRW-100019  SZC-SZ0204-XX-000-DRW-100179  SZC-SZ0701-XX-000-DRW-100178  dabout and Other Highword SZC-SZ0100-XX-000-DRW-100067  SZC-SZ0204-XX-000-DRW-100067	Other Highway Improvement out Plans For Approval  Other Highway Improvement out Plans For Approval  Yoxford Roundabout Proposed General Arrangement  Yoxford Roundabout Proposed Longsections  Yoxford Roundabout Proposed Landscape Masterplan And Finished Levels  Yoxford Roundabout Site Clearance Plan  way Improvement Plans - You Existing Site Plan  Yoxford Roundabout Proposed Cross Sections  Yoxford Roundabout Proposed Cross Sections	2 2 1 3 2 2 2 2 2 2 2 2 2 2 2 2 2 2 2 2	Superseded  Superseded  1  1  coundabout Pl  1	27 May 2020  2 January 2021  27 May 2020 2 June 2021  2 January 2021  2 January 2021  2 January 2021  27 May 2020 2 January 2021  27 May 2020 2 January 2021	Minor reduction to the Order Limits due to a mapping/boundar discrepancy  n/a  Updated to correct an error. It was previously incorrectly not showing the existing highway to the south of the new roundabout (the hatched area just north of th protected flora) as being converted to use by non- motorised users.  Minor reduction to the Order Limits due to a mapping/boundar discrepancy  proval  Minor reduction to the Order Limits due to a mapping/boundar discrepancy  n/a  Minor reduction to the Order Limits due to a mapping/boundar discrepancy
2.9(A)  2.9(B)  2.9(B)  2.9(B)  2.9(B)  2.9(A)  2.9(A)	APP- 040  AS- 132  REP 2-012  REP 2-012  REP 2-012  AS- 134  APP- 041  AS- 134	Yoxford Roundabout and Plans - Yoxford Roundabout SZC-SZ0204-XX-000-DRW-100019  SZC-SZ0204-XX-000-DRW-100179  SZC-SZ0701-XX-000-DRW-100178  dabout and Other Highway SZC-SZ0100-XX-000-DRW-100067  SZC-SZ0204-XX-000-DRW-100021  SZC-SZ0204-XX-000-DRW-100021	Other Highway Improvement out Plans For Approval  Other Highway Improvement out Plans For Approval  Yoxford Roundabout Proposed General Arrangement  Yoxford Roundabout Proposed Longsections  Yoxford Roundabout Proposed Landscape Masterplan And Finished Levels  Yoxford Roundabout Site Clearance Plan  way Improvement Plans - You Existing Site Plan  Yoxford Roundabout Proposed Cross Sections  Yoxford Roundabout	2 2 1 1 2 2 2 2 2 2 2 2 2 2 2 2 2 2 2 2	Superseded  Superseded  1  1  coundabout Pl  1	27 May 2020  12 January 2021  27 May 2020 2 January 2021	Minor reduction to the Order Limits due to a mapping/boundar discrepancy  n/a  Updated to correct an error. It was previously incorrectly not showing the existing highway to the south of the new roundabout (the hatched area just north of th protected flora) as being converted to use by non- motorised users.  Minor reduction to the Order Limits due to a mapping/boundar discrepancy  proval  Minor reduction to the Order Limits due to a mapping/boundar discrepancy  n/a  Minor reduction to the Order Limits due to a mapping/boundar discrepancy

Building better energy together



		Master D	Oocument List - Submissions	Made to	the Planning In	spectorate	
Document No.	PINS Ref.	Document Title		Versio n	Status	Submission Date	Changes to Plans (where applicable)
2.9(A)	<u>AS-</u> <u>134</u>	SZC-SZ0204-XX-000- DRW-100283	Yoxford Roundabout Existing Utilities Layout And Diversions	2	1:	2 January 2021	Minor reduction to the Order Limits due to a mapping/boundary discrepancy
2.9 Yoxford	Round	dabout and Other Highw	ay Improvements Plans - A	A12/A144	Junction So	uth of Bramfie	eld Plan for approval
2.9 2.9 Yoxford	APP- 042	SZC-SZ0204-XX-000- DRW-100052	A12 / A144 Junction South of Bramfield Proposed General Arrangement	1	1 Junction So	27 May 2020	
2.5 1001010	APP-	about and other riighw		12/7/17		27 May 2020	
2.9	043	SZC-SZ0100-XX-000- DRW-100071	A12 / A144 Junction South of Bramfield Existing Site Plan	1		·	No change
2.9	<u>APP-</u> 043	SZC-SZ0204-XX-000- DRW-100460	A12 / A144junction South of Bramfield Proposed Drainage Plan	1		27 May 2020	No change
2.9	<u>APP-</u> <u>043</u>	SZC-SZ0204-XX-000- DRW-100420	A12 / A144 Junction South of Bramfield Existing Utilities Plan	1		27 May 2020	No change
	Round		ay Improvement Plans - A	1094/B10	069 Junction S	South of Knod	
2.9	<u>APP-</u> 044		Other Highway Improvement	1	Superseded	27 May 2020	
2.9(A)	AS- 133	SZC-SZ0204-XX-000- DRW-100115	A1094 / B1069 Junction South of Knodishall Proposed General Arrangement - Sheet 1 of 2	2		2 January 2021  2 January 2021	Minor reduction to the Order Limits due to a mapping/boundary discrepancy
2.9(A)	133	SZC-SZ0204-XX-000- DRW-100049	A1094 / B1069 Junction South of Knodishall Proposed General Arrangement - Sheet 2 of 2	2		ŕ	Minor reduction to the Order Limits due to a mapping/boundary discrepancy
2.9 Yoxford	Round			1094/B1			dishall Plan not for approval
2.9	<u>APP-</u> 045	Plans - A1094/B1069 Junction So	Other Highway Improvements Outh of Knodishall Plan Not	1	Superseded	27 May 2020	
2.9(A)	AS- 131	SZC-SZ0100-XX-000- DRW-100069	A1094/B1069 Junction South of Knodishall Existing Site Plan	2		2 January 2021	Minor reduction to the Order Limits due to a mapping/boundary discrepancy
2.9 YOXIOIC	Round	Ţ.	ay Improvement Plans -A1 Other Highway Improvement	2/B1119 1	Superseded	27 May 2020	Plans for approval
2.9	<u>APP-</u> <u>046</u>	Plans - A12/B1119 Junction For Approval		·	Сиропосиои	27 may 2020	
2.9(A)	<u>AS-</u> 135	SZC-SZ0204-XX-000- DRW-100054	A12 / B1119 Junction at Saxmundham Proposed General Arrangement	2		2 January 2021	Minor reduction to the Order Limits due to a mapping/boundary discrepancy
2.9 Yoxford	Round		ay Improvement Plans - A	12/B1119	Superseded	Saxmundham 27 May 2020	Plans not for approval
2.9	<u>APP-</u> 047	Yoxford Roundabout and Other Highway Improvement Plans - A12/B1119 Junction at Saxmundham Plans Not For Approval			Superseded	27 IVIAY 2020	
2.9(A)	<u>AS-</u> 130	SZC-SZ0100-XX-000- DRW-100072	A12 / B1119 Junction at Saxmundham Existing Site Plan	2		2 January 2021	Minor reduction to the Order Limits due to a mapping/boundary discrepancy
2.9(A)	<u>AS-</u> 130	SZC-SZ0204-XX-000- DRW-100459	A12 / B1119 Junction at Saxmundham Proposed Drainage Plan	2	1:	2 January 2021	Minor reduction to the Order Limits due to a mapping/boundary discrepancy
2.9(A)	<u>AS-</u> <u>130</u>	SZC-SZ0204-XX-000- DRW-100421	A12 / B1119 Junction at Saxmundham Existing Utilities Plan	2	1:	2 January 2021	Minor reduction to the Order Limits due to a mapping/boundary discrepancy

Building better energy together



# NOT PROTECTIVELY MARKED

Master Document List - Submissions Made to the Planning Inspectorate										
Document No.	PINS Ref.				Status	Submission Date	Changes to Plans (where applicable)			
		Road Plans - Part 1 of	3 Plans for approval							
				1	Superseded	27 May 2020				
2.10	<u>APP-</u> 048	Sizewell Link Road Plans - Part 1 of 3 Plans For Approval								
2.10(A)	AS- 136	SZC-SZ0204-XX-000- DRW-100055	Sizewell Link Road - Key Plan	2	12 January 2021  12 January 2021		Changes to the Order Limits to accommodate updates to drainage design assumptions, highway design development and in response to topographic survey information.  Changes to the Order Limits to			
2 10/A)	136	SZC-SZ0204-XX-000- DRW-100056	Sizewell Link Road Proposed General Arrangement And Profiles - Sheet 1 of 5	2	12 January 20	21	accommodate updates to drainage design assumptions, highway design development and in response to topographic survey information.			
2.10(A)	AS- 136	SZC-SZ0204-XX-000-	Sizewell Link Road Proposed General Arrangement And Profiles -	2	12 January 2021		Changes to the Order Limits to accommodate updates to drainage design assumptions, highway design development and in response to topographic survey			
2.10(A)	<u>AS-</u> 136	DRW-100057	Sheet 2 of 5  Sizewell Link Road Proposed General	2	12 January 2021		information.  Changes to the Order Limits to accommodate updates to drainage design assumptions, highway design development and			
2.10(A)		SZC-SZ0204-XX-000- DRW-100058	Arrangement And Profiles - Sheet 3 of 5	2			in response to topographic survey information.			
2.10(A)	<u>AS-</u> 136	SZC-SZ0204-XX-000- DRW-100059	Sizewell Link Road Proposed General Arrangement And Profiles - Sheet 4 of 5	2	12 January 2021		Changes to the Order Limits to accommodate updates to drainage design assumptions, highway design development and in response to topographic survey information.			
2.10(A)	AS- 136	SZ0204-XX-000-DRW- 100060	Sizewell Link Road Proposed General Arrangement And Profiles - Sheet 5 of 5	2	12 January 2021		Changes to the Order Limits to accommodate updates to drainage design assumptions, highway design development and in response to topographic survey information.			
	ell Link	Road Plans - Part 2 of	3 Plans for approval							
	APP-	Sizewell Link Road Plans	- Part 2 of 3 Plans	1	Superseded	27 May 2020				
2.10	049 AS-	For Approval	- Tart 2 of o Flans		12 January 20	21	Changes to the Order Limits to			
2.10(A)	137	SZC-SZ0204-XX-000- DRW-100064	Sizewell Link Road A12 Junction Proposed General Arrangement	2	•		accommodate updates to drainage design assumptions, highway design development and in response to topographic survey information.			
2.10(A)	<u>AS-</u> <u>137</u>	SZC-SZ0204-XX-000- DRW-100066	Sizewell Link Road B1122 / B1125 Junction Proposed General Arrangement	2	12 January 2021		Changes to the Order Limits to accommodate updates to drainage design assumptions, highway design development and in response to topographic survey information.			
2.10(A)	<u>AS-</u> 137	SZC-SZ0204-XX-000- DRW-100067	Sizewell Link Road B1122 / Theberton Junction Proposed General Arrangement	2	12 January 2021		Changes to the Order Limits to accommodate updates to drainage design assumptions, highway design development and in response to topographic survey information.			

Building better energy together





		Mastor	Document List - Submissions	Made to	the Planning In	enoctorato	
		Master	Document List - Submissions		the Planning in		Changes to Plans (where
Document No.	PINS Ref.	Document Title		Versio n	Status	Submission Date	applicable)
NO.	AS-	Document Title		11	12 January 202		Changes to the Order Limits to
	137						accommodate updates to
			Sizewell Link Road Moat				drainage design assumptions,
		SZC-SZ0204-XX-000-	Road Junction Proposed				highway design development and in response to topographic survey
2.10(A)		DRW-100141	General Arrangement	2			information.
	AS-				12 January 202	21	Changes to the Order Limits to
	<u>137</u>						accommodate updates to
			Sizewell Link Road Hawthorn Road Junction				drainage design assumptions, highway design development and
		SZC-SZ0204-XX-000-	Proposed General				in response to topographic survey
2.10(A)		DRW-100140	Arrangement	2			information.
	AS-				12 January 202	21	Changes to the Order Limits to
	<u>137</u>						accommodate updates to
			Sizewell Link Road Fordley				drainage design assumptions, highway design development and
		SZC-SZ0204-XX-000-	Road Junction Proposed				in response to topographic survey
2.10(A)		DRW-100137	General Arrangement	2			information.
	AS-				12 January 202	21	Changes to the Order Limits to
	<u>137</u>						accommodate updates to
			Sizewell Link Road Trust Farm Staggered Junction				drainage design assumptions, highway design development and
		SZC-SZ0204-XX-000-	Proposed General				in response to topographic survey
2.10(A)		DRW-100138	Arrangement	2			information.
. ,	AS-				12 January 202	21	Changes to the Order Limits to
	<u>137</u>						accommodate updates to
			Sizewell Link Road Middleton Moor Junction				drainage design assumptions, highway design development and
		SZC-SZ0204-XX-000-	Proposed General				in response to topographic survey
2.10(A)		DRW-100065	Arrangement	2			information.
, ,	AS-				12 January 202	21	Changes to the Order Limits to
	<u>137</u>						accommodate updates to
			Sizewell Link Road Pretty				drainage design assumptions, highway design development and
		SZC-SZ0204-XX-000-	Road Junction Proposed				in response to topographic survey
2.10(A)		DRW-100139	General Arrangement	3			information.
	AS-			2	12 January 202	21	
	<u>137</u>		East Suffolk Line Bridge				
		SZC-SZ0204-XX-000-	Proposed General				
2.10(A)		DRW-100296	Arrangement And Elevation				
			Pretty Road Footbridge				
2.40(4)	<u>APP-</u> 049	SZC-SZ0204-XX-000- DRW-100299	Proposed General	1	27 May 2020		No change
2.10(A)		Road Plans - Part 3 of 3	Arrangement And Elevation	ı	27 May 2020		No change
2.10 SIZEW		Road Flatis - Fait 5 of C	o Fialis Ioi appiovai	1	Superseded	27 May 2020	
	APP-	Sizewell Link Road Plans	Part 3 of 3 Plans				
2.10	050	For Approval	- Fait 5 of 5 Flaits				
	AS-				12 January 202	21	Changes to the Order Limits to
	<u>138</u>		0:				accommodate updates to
			Sizewell Link Road				drainage design assumptions,
		SZC-SZ0701-XX-000-	Proposed Landscape Masterplan And Finished				highway design development and in response to topographic survey
2.10(A)		DRW-100147	Levels - Key Plan	2			information.
, ,	AS-		_		12 January 202	21	Changes to the Order Limits to
	<u>138</u>		0:				accommodate updates to
			Sizewell Link Road				drainage design assumptions,
		SZC-SZ0701-XX-000-	Proposed Landscape Masterplan And Finished				highway design development and in response to topographic survey
2.10(A)		DRW-100170	Levels - Sheet 1 of 4	2			information.
, ,	AS-				12 January 202	21	Changes to the Order Limits to
	<u>138</u>		0:				accommodate updates to
			Sizewell Link Road Proposed Landscape				drainage design assumptions, highway design development and
		SZC-SZ0701-XX-000-	Masterplan And Finished				in response to topographic survey
2.10(A)		DRW-100171	Levels - Sheet 2 of 4	2			information.
		<del></del>					

Building better energy together



## NOT PROTECTIVELY MARKED

		Mastan	Document Liet Submissions	Madata	tho Dianning Increate with	
Document No.	PINS Ref.	Master  Document Title	Document List - Submissions	Versio	Submiss Status Date	Changes to Plans (where
	AS- 138	SZC-SZ0701-XX-000-	Sizewell Link Road Proposed Landscape Masterplan And Finished		12 January 2021	Changes to the Order Limits to accommodate updates to drainage design assumptions, highway design development and in response to topographic survey
2.10(A)	AS-	DRW-100172	Levels - Sheet 3 of 4	2	12 January 2021	information.  Changes to the Order Limits to
2.10(A)	138	SZC-SZ0701-XX-000- DRW-100173	Sizewell Link Road Proposed Landscape Masterplan And Finished Levels - Sheet 4 of 4	2	·	accommodate updates to drainage design assumptions, highway design development and in response to topographic survey information.
2.40(4)	<u>AS-</u> 138	SZC-SZ0701-XX-000-	Sizewell Link Road Site		12 January 2021	Changes to the Order Limits to accommodate updates to drainage design assumptions, highway design development and in response to topographic survey
2.10(A)	AS-	DRW-100146	Clearance Plan - Key Plan	2	12 January 2021	information.  Changes to the Order Limits to
2.10(A)	138 AS-	SZC-SZ0701-XX-000- DRW-100174	Sizewell Link Road Site Clearance Plan Sheet 1 of 4	2	12 January 2021	accommodate updates to drainage design assumptions, highway design development and in response to topographic survey information.  Changes to the Order Limits to
2.10(A)	138	SZC-SZ0701-XX-000- DRW-100175	Sizewell Link Road Site Clearance Plan Sheet 2 of 4	2	,	accommodate updates to drainage design assumptions, highway design development and in response to topographic survey information.
2.10(A)	AS-	DRW-100175	Clearance Plan Sheet 2 of 4		12 January 2021	Changes to the Order Limits to
2.10(A)	138	SZC-SZ0701-XX-000- DRW-100176	Sizewell Link Road Site Clearance Plan Sheet 3 of 4	2		accommodate updates to drainage design assumptions, highway design development and in response to topographic survey information.
2.10(A)	<u>AS-</u> 138	SZC-SZ0701-XX-000- DRW-100177	Sizewell Link Road Site Clearance Plan Sheet 4 of 4	2	12 January 2021	Changes to the Order Limits to accommodate updates to drainage design assumptions, highway design development and in response to topographic survey information.
		Road - Part 1 of 2 Plan				inomation.
2.10	<u>APP-</u> 051	Sizewell Link Road - Part Not For Approval		1	Superseded 27 May 2	
2.10(A)	<u>AS-</u> 139	SZC-SZ0100-XX-000- DRW-100103	Sizewell Link Road Existing Site Plan - Key Plan	2	12 January 2021	Changes to the Order Limits to accommodate updates to drainage design assumptions, highway design development and in response to topographic survey information.
	<u>AS-</u> 139	SZC-SZ0100-XX-000-	Sizewell Link Road Existing		12 January 2021	Changes to the Order Limits to accommodate updates to drainage design assumptions, highway design development and in response to topographic survey
2.10(A)	AS-	DRW-100074	Site Plan - Sheet 1 of 3	2	12 January 2021	information.  Changes to the Order Limits to
2.10(A)	139	SZC-SZ0100-XX-000- DRW-100075	Sizewell Link Road Existing Site Plan - Sheet 2 of 3	2	12 January 2021	accommodate updates to drainage design assumptions, highway design development and in response to topographic survey information.
	<u>AS-</u> 139	SZC-SZ0100-XX-000-	Sizewell Link Road Existing		12 January 2021	Changes to the Order Limits to accommodate updates to drainage design assumptions, highway design development and in response to topographic survey
2.10(A)		DRW-100076	Site Plan - Sheet 3 of 3	2		information.

Building better energy together



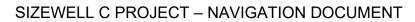
## **NOT PROTECTIVELY MARKED**

			Document List - Submissions				Changes to Plans (where
Document No.	PINS Ref.	Document Title		Versio n	Status	Submission Date	applicable)
2.10(A)	AS- 139	SZC-SZ0204-XX-000- DRW-100285	Sizewell Link Road Cross Sections	2	12 January 20		Changes to the Order Limits to accommodate updates to drainage design assumptions, highway design development are in response to topographic surveinformation.
2.10(A)	<u>APP-</u> 051	SZC-SZ0204-XX-000-	Pretty Road Footbridge Key	2	27 May 2020		mornation.
2.10(A)	APP-	DRW-100439	Plan For Cross Sections	1	27 May 2020		No change
2.10(A)	<u>051</u>	SZC-SZ0204-XX-000- DRW-100442	Pretty Road Footbridge Proposed Cross Sections	1			No change
2.10(A)	<u>APP-</u> <u>051</u>	SZC-SZ0204-XX-000- DRW-100297	East Suffolk Line Bridge Key Plan For Cross Sections	1	27 May 2020		No change
2.10(A)	<u>APP-</u> <u>051</u>	SZC-SZ0204-XX-000- DRW-100298	East Suffolk Line Bridge Proposed Cross Sections	1	27 May 2020		No change
2.10(A)	<u>AS-</u> 139	SZC-SZ0204-XX-000- DRW-100425	Sizewell Link Road Existing Utilities Plan - Key Plan	2	12 January 2021		Changes to the Order Limits to accommodate updates to drainage design assumptions, highway design development as in response to topographic survinformation.
2.10(/1)	AS- 139	SZC-SZ0204-XX-000-	Sizewell Link Road Existing		12 January 2021		Changes to the Order Limits to accommodate updates to drainage design assumptions, highway design development a in response to topographic surv
2.10(A)	AS-	DRW-100426	Utilities Plan - Sheet 1 of 6	2	12 January 20	)21	information. Changes to the Order Limits to
2.10(A)	139	SZC-SZ0204-XX-000- DRW-100427	Sizewell Link Road Existing Utilities Plan - Sheet 2 of 6	2	·		accommodate updates to drainage design assumptions, highway design development as in response to topographic survinformation.
2.10(A)	<u>AS-</u> 139	SZC-SZ0204-XX-000- DRW-100428	Sizewell Link Road Existing Utilities Plan - Sheet 3 of 6	2	12 January 20	021	Changes to the Order Limits to accommodate updates to drainage design assumptions, highway design development as in response to topographic survinformation.
	AS- 139	SZC-SZ0204-XX-000-	Sizewell Link Road Existing		12 January 20	021	Changes to the Order Limits to accommodate updates to drainage design assumptions, highway design development as in response to topographic surv
2.10(A)	AS- 139	DRW-100429  SZC-SZ0204-XX-000-	Utilities Plan - Sheet 4 of 6  Sizewell Link Road Existing	2	12 January 20	)21	information.  Changes to the Order Limits to accommodate updates to drainage design assumptions, highway design development a in response to topographic surv
2.10(A)	AS- 139	DRW-100430	Utilities Plan - Sheet 5 of 6	2	12 January 20	021	information.  Changes to the Order Limits to accommodate updates to drainage design assumptions,
2.10(A)		SZC-SZ0204-XX-000- DRW-100431	Sizewell Link Road Existing Utilities Plan - Sheet 6 of 6	2			highway design development a in response to topographic survinformation.
10 Sizew	ell Link	Road Not For Approva	II – Part 2	1	Superseded	27 May 2020	
					Superseded	27 Iviay 2020	
2.10	<u>APP-</u> 052	Sizewell Link Road - Part Not For Approval	2 of 2 Plans				



		Bandon E	Document List Culturistics	Mada ta	the Diamina legestarite	
Document No.	PINS Ref.	Master L  Document Title	Oocument List - Submissions	Versio	Submission Status Date	Changes to Plans (where applicable)
	AS- 140	SZC-SZ0204-XX-000-	Sizewell Link Road Proposed Drainage Plan -		12 January 2021	Changes to the Order Limits to accommodate updates to drainage design assumptions, highway design development and in response to topographic survey
2.10(A)	AS- 140	DRW-100440	Key Plan	2	12 January 2021	information.  Changes to the Order Limits to accommodate updates to drainage design assumptions,
2.10(A)		SZC-SZ0204-XX-000- DRW-100432	Sizewell Link Road Proposed Drainage Plan - Sheet 1 of 5	2		highway design development and in response to topographic survey information.
2.10(A)	<u>AS-</u> 140	SZC-SZ0204-XX-000- DRW-100433	Sizewell Link Road Proposed Drainage Plan - Sheet 2 of 5	2	12 January 2021	Changes to the Order Limits to accommodate updates to drainage design assumptions, highway design development and in response to topographic survey information.
2.10(A)	<u>AS-</u> 140	SZC-SZ0204-XX-000- DRW-100434	Sizewell Link Road Proposed Drainage Plan - Sheet 3 of 5	2	12 January 2021	Changes to the Order Limits to accommodate updates to drainage design assumptions, highway design development and in response to topographic survey information.
	AS- 140	SZC-SZ0204-XX-000-	Sizewell Link Road Proposed Drainage Plan -		12 January 2021	Changes to the Order Limits to accommodate updates to drainage design assumptions, highway design development and in response to topographic survey
2.10(A)	AS-	DRW-100435	Sheet 4 of 5	2	12 January 2021	information. Changes to the Order Limits to
2.10(A)	140	SZC-SZ0204-XX-000- DRW-100436	Sizewell Link Road Proposed Drainage Plan - Sheet 5 of 5	2		accommodate updates to drainage design assumptions, highway design development and in response to topographic survey information.
2.10(A)	<u>AS-</u> 140	SZC-SZ0204-XX-000- DRW-100437	Sizewell Link Road Middleton Moor Roundabout Proposed Street Lighting Plan	2	12 January 2021	Changes to the Order Limits to accommodate updates to drainage design assumptions, highway design development and in response to topographic survey information.
2.10(A)	<u>AS-</u> 140	SZC-SZ0204-XX-000- DRW-100438	Sizewell Link Road Western Roundabout Proposed Street Lighting Plan	2	12 January 2021	Changes to the Order Limits to accommodate updates to drainage design assumptions, highway design development and in response to topographic survey information.
2.11 Freigh	t Mana	gement Facility Plans fo	r approval		27 May 2020	
2.11	053	SZC-SZ0204-FP-000- DRW-100034	Freight Management Facility Proposed Parameter Plan	1	ŕ	No change
2.11	<u>APP-</u> 053	SZC-SZ0204-FP-000- DRW-100026	Freight Management Facility Proposed General Arrangement	1	27 May 2020	No change
2.11	<u>APP-</u> 053	SZC-SZ0701-XX-000- DRW-100180	Freight Management Facility Site Clearance Plan	1	27 May 2020	No change
2.11	<u>APP-</u> 053	SZC-SZ0701-XX-000- DRW-100181	Freight Management Facility Proposed Landscape Masterplan And Finished Levels	1	27 May 2020	No change
2.11	<u>APP-</u> 053	SZC-SZ0701-XX-000- DRW-100182	Freight Management Facility Removal And Reinstatement Plan	1	27 May 2020	No change
2.11 Freigh		gement Facility Plans N	ot For Approval		27 May 2000	
2.11	<u>APP-</u> <u>054</u>	SZC-SZ0100-XX-000- DRW-100064	Freight Management Facility Existing Site Plan	1	27 May 2020	No change

Building better energy together






		Master	Document List - Submissions	Made to	the Planning	Inspectorate	
Document No.	PINS Ref.	Document Title		Versio n	Status	Submission Date	Changes to Plans (where applicable)
1101	APP-		Freight Management		Otatao	27 May 2020	
	<u>054</u>	SZC-SZ0100-XX-000-	Facility Proposed Drainage				
2.11	APP-	DRW-100030	Plan	1		27 May 2020	No change
	054		For the Management			27 Way 2020	
		SZC-SZ0204-FP-000-	Freight Management Facility Proposed Lighting				
2.11		DRW-100109	and CCTV Plan Key Plan	1			No change
	<u>APP-</u> 054		Freight Management			27 May 2020	
	<u> </u>	070 070004 FD 000	Facility Proposed Lighting				
2.11		SZC-SZ0204-FP-000- DRW-100031	and CCTV Plan - Sheet 1 of 2	1			No change
	APP-		Freight Management			27 May 2020	-
	<u>054</u>		Facility Proposed Lighting				
2.11		SZC-SZ0204-FP-000- DRW-100032	and CCTV Plan - Sheet 2 of 2	1			No change
2.11	APP-	D1(VV-100032				27 May 2020	140 change
	<u>054</u>	SZC-SZ0204-FP-000-	Freight Management Facility Proposed Signage				
2.11	455	DRW-100110	Plan Key Plan	1		0714 0000	No change
	<u>APP-</u> 054					27 May 2020	
	301	SZC-SZ0204-FP-000-	Freight Management Facility Proposed Signage				
2.11		DRW-100094	Plan - Sheet 1 of 2	1			No change
	APP-					27 May 2020	
	<u>054</u>		Freight Management				
2.11		SZC-SZ0204-FP-000- DRW-100095	Facility Proposed Signage Plan - Sheet 2 of 2	1			No change
2.11	APP-	DKW-100093				27 May 2020	No change
	<u>054</u>	SZC-SZ0204-XX-000-	Freight Management Facility Proposed Road				
2.11	4.5.5	DRW-100524	Signs And Markings	1			No change
	<u>APP-</u> 054		Freight Management			27 May 2020	
		SZC-SZ0204-FP-000-	Facility Existing and Proposed Cross Sections -				
2.11		DRW-100096	Sheet 1 of 2	1			No change
	<u>APP-</u> 054		Freight Management			27 May 2020	
	034		Facility Existing and				
2.11		SZC-SZ0204-FP-000- DRW-100097	Proposed Cross Sections - Sheet 2 of 2	1			No change
	APP-	21111 100001	Freight Management			27 May 2020	The enange
	<u>054</u>	SZC-SZ0204-FP-000-	Facility Points of				
2.11	APP-	DRW-100028	Connection	1		27 May 2020	No change
	<u>054</u>	SZC-SZ0204-XX-000-	Freight Management Facility Existing Utilities			21 Way 2020	
2.11		DRW-100422	Plan	1			No change
	APP-					27 May 2020	
	<u>054</u>		Freight Management				
2.11		SZC-SZ0204-FP-000- DRW-100087	Facility Proposed Amenity / Welfare Building	1			No change
<b>4.11</b>	APP-	5.00	Freight Management	'		27 May 2020	snango
	<u>054</u>	SZC-SZ0204-FP-000-	Facility Proposed Security				
2.11	APP-	DRW-100086	Building	1		27 May 2020	No change
	<u>054</u>	SZC-SZ0204-FP-000-	Freight Management			∠1 Way 2020	
2.11		DRW-100088	Facility Proposed Security Booth	1			No change
	APP-		Freight Management			27 May 2020	
0.44	<u>054</u>	SZC-SZ0204-FP-000-	Facility Proposed Smoking				No shana
2.11	APP-	DRW-100091	Shelter	1		27 May 2020	No change
	054	SZC-SZ0204-FP-000-	Freight Management Facility Proposed Cycle			a, 2020	
2.11		DRW-100089	Shelter	1			No change



## NOT PROTECTIVELY MARKED

		Master	Document List - Submissions	Made to	the Planning In	nspectorate	Changes to Bloom (
Document No.	PINS Ref.	Document Title		Versio n	Status	Submission Date	Changes to Plans (where applicable)
10.	APP-	Bocument Title			Otatus	27 May 2020	
2.11	<u>054</u>	SZC-SZ0204-FP-000- DRW-100104	Freight Management Facility Proposed Covered Screen and Search Area	1			No change
	Saxmui		ch Line Upgrades Propose	d Plans ·	not for appre	oval	No change
	APP-					<u> </u>	
	<u>055</u>	SZC-SZ0204-XX-000-	Bratts Black House Level Crossing Proposed General				
2.12		DRW-100324	Arrangement	1		27 May 2020	No change
2.12	<u>APP-</u> <u>055</u>	SZC-SZ0204-XX-000- DRW-100325	Knodishall Level Crossing Proposed General Arrangement	1		27 May 2020	No change
2.12	<u>APP-</u> 055	SZC-SZ0204-XX-000- DRW-100326	West House Level Crossing Proposed General Arrangement	1	27 May 2020		No change
	<u>APP-</u> 055	SZC-SZ0204-XX-000-	Snowdens Level Crossing Proposed General	1		27 May 2020	
2.12	APP-	DRW-100327	Arrangement	1		27 May 2020	No change
2.12	055	SZC-SZ0204-XX-000- DRW-100328	Saxmundham Road Level Crossing Proposed General	1		<b>,</b>	No change
2.12	APP-	DRW-100326	Arrangement	1		27 May 2020	No change
2.12	055	SZC-SZ0204-XX-000- DRW-100329	Buckles Wood Level Crossing Proposed General Arrangement	1	27 Way 2020		No change
2.12	<u>APP-</u> 055	SZC-SZ0204-XX-000- DRW-100330	Summerhill Level Crossing Proposed General Arrangement	1	27 May 2020		No change
2.12	<u>APP-</u> 055	SZC-SZ0204-XX-000-	Leiston Level Crossing Proposed General			27 May 2020	140 change
2.12	ADD	DRW-100331	Arrangement	1		07.140000	No change
2.12	<u>APP-</u> 055	SZC-SZ0204-XX-000- DRW-100333	Saxmundham Junction Proposed General Arrangement	1		27 May 2020	No change
	Green		de Of The Main Developme	nt Site E	Boundary) for	approval	THO GRANGO
2.12	<u>APP-</u> 056	Rail - Green Rail Route Pl Development Site Bounda For Approval	ans (Outside Of The Main ary) Plans	1	Superseded	27 May 2020	
2.12	<u>AS-</u> 141	SZC-SZ0204-XX-000- DRW-100473 Rev 01	Green Rail Route Proposed General Arrangement Plan - Key Plan	2	1	I2 January 2021	Due to reduced Order Limits we of B1122 – Land parcel MDS/10/09 (Inset A) on attache plan.
2.12	<u>APP-</u> 056	SZC-SZ0204-XX-000- DRW-100133	Green Rail Route Proposed General Arrangement Plan Sheet 1 of 2	1		27 May 2020	no change
2.12	<u>AS-</u> 141	SZC-SZ0204-XX-000- DRW-100134 Rev 01	Green Rail Route Proposed General Arrangement Plan Sheet 2 of 2	2	12 January 2021		Due to reduced Order Limits we of B1122 – Land parcel MDS/10/09 (Inset A) on attache plan.
	<u>AS-</u> 141	SZC-SZ0701-XX-000-	Green Rail Route Site		12 January 2021		Due to reduced Order Limits we of B1122 – Land parcel MDS/10/09 (Inset A) on attache
2.12	<u>AS-</u> 141	DRW-100184 SZC-SZ0701-XX-000- DRW-100183	Green Rail Route Proposed Landscape Masterplan And Finished Levels	2	1	I2 January 2021	plan.  Due to reduced Order Limits we of B1122 – Land parcel  MDS/10/09 (Inset A) on attache plan.
2.12	<u>AS-</u> 141	SZC-SZ0701-XX-000- DRW-100185	Green Rail Route Removal And Reinstatement Plan	2	1	12 January 2021	Green Rail Route Removal And Reinstatement Plan

Building better energy together





		Master I	Document List - Submissions	Made to	the Planning In	spectorate	
Document	PINS		Jocument List - Submissions	Versio	Status	Submission	Changes to Plans (where applicable)
No.	Ref.	Document Title		n 1	Superseded	Date 27 May 2020	
2.12	<u>APP-</u> 057	Rail - Green Rail Route Pla	ans (Outside Of The Main ry) Plans Not For Approval				
2.12	AS-	Bevelopment one Bounda			12	2 January 2021	Due to reduced Order Limits west
	<u>142</u>	SZC-SZC0100-XX-000-	Green Rail Route Existing				of B1122 – Land parcel MDS/10/09 (Inset A) on attached
2.12		DRW-100094	Site Plan	2			plan.
	<u>AS-</u>				12	2 January 2021	Due to reduced Order Limits west
	<u>142</u>	SZC-SZ0204-XX-000-	Green Rail Route Proposed				of B1122 – Land parcel MDS/10/09 (Inset A) on attached
2.12		DRW-100474 Rev 01	Drainage Plan	2			plan.
2.12	<u>APP-</u> 057	SZC-SZ0204-XX-000- DRW-100517	Buckleswood Road Level Crossing Signage Plan	1		27 May 2020	No change
2.12	037	DIXW-100317	Crossing Signage Flan	'		21 May 2020	Due to reduced Order Limits west
		070 070004 1/1/ 000					of B1122 – Land parcel
2.12	<u>AS-</u> 142	SZC-SZ0204-XX-000- DRW-100518 Rev 01	B1122 Abbey Road Level Crossing Signage Plan	2	1:	2 January 2021	MDS/10/09 (Inset A) on attached plan.
2.12	172	DIXW-1003101XCV 01	Buckleswood Road Level		12	2 January 2021	pian.
0.40	APP-	SZC-SZ0204-XX-000-	Crossing Proposed Lighting			0714 0000	No about
2.12	<u>057</u>	DRW-100478	And CCTV Plan	1	11	27 May 2020 2 January 2021	No change  Due to reduced Order Limits west
			B1122 Abbey Road Level			_ January 2021	of B1122 – Land parcel
0.40	AS-	SZC-SZ0204-XX-000-	Crossing Proposed Lighting				MDS/10/09 (Inset A) on attached
2.12	<u>142</u> AS-	DRW-100477 Rev 01	And CCTV Pla	2	11	2 January 2021	plan.  Due to reduced Order Limits west
	142					2 January 2021	of B1122 – Land parcel
0.40		SZC-SZ0204-XX-000-	Green Rail Route Existing				MDS/10/09 (Inset A) on attached
2.12	AS-	DRW-100519 Rev 01	Utilities Plan Green Rail Route B1122	2	13	2 January 2021	plan.  Due to reduced Order Limits west
	142		(Abbey Road) Level			2 danidary 2021	of B1122 – Land parcel
0.40		SZC-SZ0204-XX-000-	Crossing Proposed Points				MDS/10/09 (Inset A) on attached
2.12	AS-	DRW-100520 Rev 01	Of Connection	2	12	2 January 2021	plan.  Due to reduced Order Limits west
	142		Green Rail Route			Loundary Loz :	of B1122 – Land parcel
		670 670004 VV 000	Buckleswood Road Level				MDS/10/09 (Inset A) on attached
2.12		SZC-SZ0204-XX-000- DRW-100521 Rev 01	Crossing Proposed Points Of Connection Plan	2			plan. Key Plan will need amending.
2.12 Rail -		ndham to Leiston Branc	h Line Upgrades Existing I	Plans - n	ot for approva		-
	<u>APP-</u> 058	SZC-SZC0100-XX-000-	Saxmundham to Leiston Branch Line Existing Site			27 May 2020	
2.12	030	DRW-100077	Plan - Sheet 1 of 2	1			No change
	APP-		Saxmundham to Leiston			27 May 2020	
2.12	<u>058</u>	SZC-SZC0100-XX-000- DRW-100078	Branch Line Existing Site Plan - Sheet 1 of 2	1			No change
2.12	APP-	DKW-100078	Saxmundham To Leiston	'		27 May 2020	No change
	058	070 070004 104 000	Branch Line Existing And			•	
2.12		SZC-SZ0204-XX-000- DRW-100323	Proposed General Arrangement Key Plan	1			No change
<u>~</u>	APP-		Bratts Black House Level	•		27 May 2020	
0.40	<u>058</u>	SZC-SZ0204-XX-000-	Crossing Existing General				No about
2.12	APP-	DRW-100313	Arrangement  Knodishall Level Crossing	1		27 May 2020	No change
	058	SZC-SZC0204-XX-000-	Existing General			21 Way 2020	
2.12	A D. T.	DRW-100314	Arrangement	1		0714 0000	No change
	<u>APP-</u> 058		West House Level Crossing			27 May 2020	
2.12	300	SZC-SZC0204-XX-000- DRW-100315	Existing General Arrangement	1			No change
۷.۱۷	APP-	DIXVV-100313		<u>'</u>		27 May 2020	140 onange
	058	SZC-SZC0204-XX-000-	Snowdens Level Crossing Existing General			•	
2.12		DRW-100316	Arrangement	1			No change
	<u>APP-</u>	97C-97C0204 VV 000	Saxmundham Road Level			27 May 2020	
2.12	<u>058</u>	SZC-SZC0204-XX-000- DRW-100317	Crossing Existing General Arrangement	1			No change
	APP-		Buckles Wood Level			27 May 2020	, , , , , , , , , , , , , , , , , , ,
2.12	<u>058</u>	SZC-SZC0204-XX-000- DRW-100318	Crossing Existing General Arrangement	1			No change
۷.۱۷	APP-	DIXVV-100310	Summerhill Level Crossing			27 May 2020	INO CHAINGE
	058	SZC-SZC0204-XX-000-	Existing General			, . ,	
2.12		DRW-100319	Arrangement	1			No change



## NOT PROTECTIVELY MARKED

	1	Master I	Document List - Submissions	Made to	the Planning Ir	nspectorate	Ohan var ta Bi
Document No.	PINS Ref.	Document Title		Versio n	Status	Submission Date	Changes to Plans (where applicable)
10.	APP-	Document Title	Leiston Level Crossing		Status	27 May 2020	
	<u>058</u>	SZC-SZC0204-XX-000-	Existing General			-	
2.12	APP-	DRW-100320	Arrangement Saxmundham Junction	1		27 May 2020	No change
	058	SZC-SZ0204-XX-000-	Existing General			27 Way 2020	
2.12	<u>555</u>	DRW-100322	Arrangement	1			No change
Book 3: Drat	ft Develo	pment Consent Order					
	APP-			1	Superseded	27 May 2020	
3.1	059	Draft Development Conser		10	Curaradad	0. Ianuam (200)	4
3.1(A)	<u>AS-</u> 055	Version	nt Order (Draft DCO) Clean	2	Superseded	8 January 202	1
J (/ .)	AS-			3	Superseded	12 January 202	21
3.1(B)	<u>143</u>	Draft Development Conser	nt Order	1	1	0.1	
3.1(C)	REP 2-015	Draft Development Conser	nt Order	4	Latest	2 June 2021	
0.1(0)	2-010	Draft Development Conser		1	Latest	16 November 2	2020
	AS-	Proposed Changes to the	Draft Development Consent				
3.1Ad	014	Order Schedules	t Concept Ouden Add	1	Lotset	00 1	04
3.1Ad 2	<u>AS-</u> 057	Second Draft Developmen Proposed Work No.s Char	t Consent Order Addendum:	1	Latest	08 January 202	21
3.1Ad 2	AS-	Third Draft Development C		1	Latest	12 January 202	21
	145	Proposed Changes to Drat					
3.1Ad4	DED	Order (DCO)	Concept Order Addard	1	Latest	2 June 2021	
5. IAU4	REP 2-014		Consent Order Addendum: Draft Development Consent	'	Latest	∠ June 2021	
	2 3 1 4	Order					
	APP-			1	Superseded	27 May 2020	
3.2	060 AS-	Explanatory Memorandum		2	Superseded	12 January 202	21
3.2(A)	146	Explanatory Memorandum		2	Superseded	12 January 202	21
	REP			3	Latest	2 June 2021	
3.2(B)	<u>2-016</u>	Explanatory Memorandum		4		07.14 0000	
	APP-	Draft Development Conser	nt Order SI Template	1	Superseded	27 May 2020	
3.3	<u>061</u>	Validation Report (related	to version 1 of draft DCO)				
	AS-	Draft Development Conser	nt Order SI Template	2	Superseded	04 February 20	021
3.3(A)	288	Validation Report (related					
	AS-	Draft Development Conser Validation Report (related)		3			
3.3(B)	289	validation Report (related	to version 3 of draft DCO)		Latest	04 February 20	021
		Draft Development Conser	nt Order Signposting	1			
	AS-	Document					
3.4	007				Superseded	16 November 2	2020
	1.0	Draft Development Conser	nt Order Signposting	2			
3.4(A)	<u>AS-</u> 148	Document			Superseded	12 January 202	21
J. <del>4</del> (A)	140	Draft Development Conser	nt Order Signposting	3	Superseded	12 January 202	2.1
	REP	Document	g				
3.4(B)	2-018	Acquisition Information			Latest	2 June 2021	
300K 4. COII	APP-	Acquisition information		1		27 May 2020	
4.1	062	Statement of Reasons		<b>'</b>	Latest	27 Way 2020	
	APP-			1		27 May 2020	
4.1 A - B	<u>063</u>	Statement of Reasons App		2	Superseded	2 lung 0004	
4.1 A (A)	<u>REP</u> 2-020	Statement of Reasons App	endix A 'Justification Tables'	2	Latest	2 June 2021	
/ (//)	2-020	Statement of Reasons App	endix B Status of	1	Lutost		
	APP-	Negotiations with Owners					
4.1 B	064	CONFIDENTIAL Statement of Reasons App	ondix R Status of	2	Superseded	27 May 2020	
1.1 B (A)	<u>AS-</u> 009	Negotiations with Owners		2	Superseded	16 November 2	2020
- (* ()		Statement of Reasons App	endix B 'Status of	3			
1.4 D /D)	<u>REP</u>	Negotiations with Owners			Cuporandad	2 June 2004	
1.1 B (B)	<u>2-021</u>	Statement of Reasons Ap	ppendix B 'Status of	4	Superseded	2 June 2021	
		Negotiations with Owner		-			
4.1 B (C)	=				<u>Latest</u>	24 June 2021	
	AS-	Statement of Reasons App		1			
1.1 C	<u>010</u>	Negotiations with Statutory	Undertakers		Superseded	16 November 2	2020
		Statement of Reasons App		2			
110(4)	<u>REP</u> 2-022	Negotiations with Statutory	Undertakers'		Superseded	2 June 2021	
1.1 C (A)	2-022	Statement of Reasons Ap	ppendix C 'Status of	<u>3</u>	Superseded	Z Julie ZUZ I	
	1	Negotiations with Statuto		1 =	Latest	24 June 2021	

edfenergy.com

Building better energy together



## NOT PROTECTIVELY MARKED

		Master Document List - Submissions	Made to	the Planning Ir	nspectorate	
Document No.	PINS Ref.	Document Title	Versio n	Status	Submission Date	Changes to Plans (where applicable)
4.1	APP- 065	Statement of Reasons Figure 1.1 Site Context Plan	1	Latest	27 May 2020	
	AS-	•	1	Latest	12 January 20	21
4.1Ad	149 APP-	Statement of Reasons Addendum	1	Latest	27 May 2020	
4.2	066 AS-	Funding Statement	1			
4.2Ad 4.2Ad 2	011 AS-	Funding Statement Addendum Second Funding Statement Addendum	1	Latest Latest	16 November 2	
7.2/ \d 2	<u>150</u>	occord randing clatement radenatin	1		12 daridary 20	
4.3	<u>APP-</u> 067	Book of Reference	·	Superseded	27 May 2020	
4.3Ad	<u>AS-</u> 151	Book of Reference Addendum	1	Superseded	12 January 20	21
4.3 (A)	REP 2-023	Book of Reference	2	Superseded	2 June 2021	
4.3 (B)	-	Book of Reference	3	Latest	24 June 2021	
4.4	<u>AS-</u> 152	Land Changes Plans	1	Latest	12 January 20	21
4.5	<u>AS-</u> 290	Land Plans showing Proposed Land Changes	1	Latest	04 February 20	 021
4.6	REP 2-024	Schedule of Changes to the Book of Reference	1	Superseded	2 June 2021	
4.6 (A)	-	Schedule of Changes to the Book of Reference	2	Latest	24 June 2021	
Book 5: Rep	APP-		1	Latest	27 May 2020	
5.1	068	Consultation Report	'		,	
5.1A.1- A.16	<u>APP-</u> 069	Appendices A.1 - A.16 Part A: Informal Consultation (Pre-Stage 1)	1	Latest	27 May 2020	
5.1B.1- B1.5	<u>APP-</u> 070	Appendices B.1 - B.15 Part B: Stage 1 Pre-Application Consultation	1	Latest	27 May 2020	
5.1C.1-C.9	APP- 071	Appendices C.1 - C.9 Part C: Informal Consultation (Development Sites)	1	Latest	27 May 2020	
5.1D.1-D7	APP- 072	Appendices D.1 - D.7 Part D: Stage Two Pre-Application Consultation	1	Latest	27 May 2020	
5.1D.8- D.14	<u>APP-</u> 073	Appendices D.8 - D.14 Part D: Stage Two Pre- Application Consultation	1	Latest	27 May 2020	
5.1E.1	<u>APP-</u> 074	Appendix E.1 - Part 1 of 2 Part E: Stage Three Pre- Application Consultation	1	Latest	27 May 2020	
5.1E.1	APP- 075	Appendix E.1 - Part 2 of 2 Part E: Stage Three Pre- Application Consultation	1	Latest	27 May 2020	
5.1E.2	APP- 076	Appendix E.2 - Part E: Stage Three Pre-Application Consultation	1	Latest	27 May 2020	
5.1E.3	APP- 077	Appendix E.3 - Part E: Stage Three Pre-Application Consultation	1	Latest	27 May 2020	
5.1E.4	APP- 078	Appendix E.4 - Part 1 of 2 Part E: Stage Three Pre- Application Consultation	1	Latest	27 May 2020	
5.1E.4	<u>APP-</u> 079	Appendix E.4 - Part 2 of 2 Part E: Stage Three Pre- Application Consultation	1	Latest	27 May 2020	
5.1E.5-E.7	<u>APP-</u> 080	Appendices E.5 - E.7 - Part E: Stage Three Pre- Application Consultation	1	Latest	27 May 2020	
E.8-E.10	<u>APP-</u> 081	Appendices E.8 - E.10 Part E: Stage Three Pre- Application Consultation	1	Latest	27 May 2020	
5.1F.1-F.2	<u>APP-</u> 082	Appendices F.1 - F.2 - Part F: Stage Four Preapplication Consultation	1	Latest	27 May 2020	
5.1F.3-F.11	<u>APP-</u> 083	Appendices F.3 - F.11 - Part F: Stage Four Preapplication Consultation	1	Latest	27 May 2020	
5.1G.1-G.8	<u>APP-</u> 084	Appendices G.1 - G.8 - Part G: Other Appendices	1	Latest	27 May 2020	
5.1A	APP- 085	Annex A Stage 1 Issues Table	1	Latest	27 May 2020	
5.1B	APP- 086	Annex B Stage 1 Section 42 Consultee Response Summaries	1	Latest	27 May 2020	
	APP-		1	Latest	27 May 2020	
5.1C	<u>087</u>	Annex C Stage 2 Issues Table	L			

Building better energy together



## NOT PROTECTIVELY MARKED

		Master Document List - Submissions	Made to	the Planning Ir	spectorate	
Document No.	PINS Ref.	Document Title	Versio n	Status	Submission Date	Changes to Plans (where applicable)
5.1D	APP- 088	Annex D Stage 2 Section 42 Consultee Response Summaries	1	Latest	27 May 2020	
5.1E	APP- 089	Annex E Stage 3 Issues Tables	1	Latest	27 May 2020	
5.1F	<u>APP-</u> 090	Annex F Stage 3 Section 42 Consultee Response Summaries	1	Latest	27 May 2020	
5.1G	<u>APP-</u> 091	Annex G Stage 4 Issues Tables	1	Latest	27 May 2020	
5.1H	APP- 092	Annex H Stage 4 Section 42 Consultee Response Summaries	1	Latest	27 May 2020	
5.1Ad	AS- 153	Consultation Report Addendum	1	Latest	12 January 20	21
5.1 Ad A-H	AS- 156	Consultation Report Addendum Appendices A-H	1	Latest	12 January 20	21
5.1Ad	<u>AS-</u> 154	Consultation Report Addendum Annex A: Copies of all Consultation Responses Part 1 of 2	1	Latest	12 January 20	21
5.1Ad	<u>AS-</u> 155	Consultation Report Addendum Annex A: Copies of all Consultation Responses Part 2 of 2	1	Latest	12 January 20	
5.1Ad I	<u>AS-</u> <u>307</u>	Consultation Report Addendum Annex A: Unredacted Statutory Consultees Responses	1	Latest	04 February 20	021
5.1Ad2 5.1Ad2 A-	=	Consultation Report Second Addendum  Consultation Report Second Addendum Appendices	1 1	Latest	24 June 2021	
<u>E</u>	APP-	<u>A-E</u>	1	Latest	24 June 2021	
5.2	093 AS-	Main Development Site Flood Risk Assessment	2	Superseded	27 May 2020	2000
5.2(A) 5.2 1.7.1	018 APP- 094	Main Development Site Flood Risk Assessment  Appendices 1-7 Part 1 of 14	1	Latest Latest	16 November 2 27 May 2020	2020
5.2 1.7.2	APP- 095	Appendices 1-7 Part 2 of 14	1	Latest	27 May 2020	
5.2. 1.7.3	APP- 096	Appendices 1-7 Part 3 of 14	1	Latest	27 May 2020	
5.2 1.7.4	<u>APP-</u> 097	Appendices 1-7 Part 4 of 14	1	Latest	27 May 2020	
5.2 1.7.5	<u>APP-</u> 098	Appendices 1-7 Part 5 of 14	1	Latest	27 May 2020	
5.2 1.7.6	<u>APP-</u> 099	Appendices 1-7 Part 6 of 14	1	Latest	27 May 2020	
5.2 1.7.7	<u>APP-</u> 100	Appendices 1-7 Part 7 of 14	1	Latest	27 May 2020	
5.2 1.7.8	APP- 101 APP-	Appendices 1-7 Part 8 of 14	1	Latest	27 May 2020 27 May 2020	
5.2 1.7.9	102 APP-	Appendices 1-7 Part 9 of 14	1	Latest	27 May 2020	
5.2 1.7.10	103 APP-	Appendices 1-7 Part 10 of 14	1	Latest	27 May 2020	
5.2 1.7.11	104 APP-	Appendices 1-7 Part 11 of 14	1	Latest	27 May 2020	
5.2 1.7.12	105 APP-	Appendices 1-7 Part 12 of 14	1	Latest	27 May 2020	
5.2 1.7.13	106 APP-	Appendices 1-7 Part 13 of 14	1	Latest	27 May 2020	
5.2 1.7.14	107 APP-	Appendices 1-7 Part 14 of 14  Main Development Site Flood Risk Assessment Figures	1	Latest	27 May 2020	
5.2.1 5.2.2	108 APP- 109	01-10 Main Development Site Flood Risk Assessment Figures 11-20	1	Latest	27 May 2020	
5.2.3	APP- 110	Main Development Site Flood Risk Assessment Figures 21-30	1	Latest	27 May 2020	
5.2.4	APP- 111	Main Development Site Flood Risk Assessment Figures 31-40	1	Latest	27 May 2020	
5.2.6	<u>APP-</u> 112	Main Development Site Flood Risk Assessment Figures 41-50	1	Latest	27 May 2020	
5.2.7	APP- 113	Main Development Site Flood Risk Assessment Figures 51-60	1	Latest	27 May 2020	
5.2.8	<u>APP-</u> 114	Main Development Site Flood Risk Assessment Figures 61-69	1	Latest	27 May 2020	
5.2(A) Ad	<u>AS-</u> 157	Main Development Site Flood Risk Assessment Addendum	1	Latest	12 January 20	21
5.2(A) Ad	AS- 158	Main Development Site Flood Risk Assessment Addendum Figures Part 1 of 3 Main Development Site Flood Risk Assessment	1	Latest	12 January 20	21
5.2(A) Ad	<u>AS-</u> 159	Addendum Figures Part 2 of 3	I	Latest	12 January 20	21

Building better energy together



## NOT PROTECTIVELY MARKED

			,,			Changes to Plans (where	
Document No.	PINS Ref.	Document Title	Versio n	Status	Submission Date	applicable)	
	AS-	Main Development Site Flood Risk Assessment	1				
5.2(A) Ad	160 AS-	Addendum Figures Part 3 of 3  Main Development Site Flood Risk Assessment	1	Latest	12 January 20	21	
5.2(A) Ad A-F	161	Addendum Appendices A-F Part 1 of 10	1	Latest	12 January 20	21	
5.2(A)Ad	AS-	Main Development Site Flood Risk Assessment	1	Latest			
A-F 5.2(A)Ad	<u>162</u> AS-	Addendum Appendices A-F Part 2 of 10  Main Development Site Flood Risk Assessment	1	Latest	12 January 20	21	
4-F	163	Addendum Appendices A-F Part 3 of 10	'	Latest	12 January 20	21	
5.2(A)Ad	AS-	Main Development Site Flood Risk Assessment	1	Latest	40.1	04	
A-F 5.2(A)Ad	<u>164</u> AS-	Addendum Appendices A-F Part 4 of 10  Main Development Site Flood Risk Assessment	1	Latest	12 January 20	21	
A-F	165	Addendum Appendices A-F Part 5 of 10	•		12 January 20	21	
5.2(A)Ad A-F	<u>AS-</u> 166	Main Development Site Flood Risk Assessment Addendum Appendices A-F Part 6 of 10	1	Latest	12 January 20	04	
<del>N-г</del> 5.2(A)Ad	AS-	Main Development Site Flood Risk Assessment	1	Latest	12 January 20	21	
A-F	167	Addendum Appendices A-F Part 7 of 10			12 January 20		
5.2(A)Ad A-F	<u>AS-</u> 168	Main Development Site Flood Risk Assessment Addendum Appendices A-F Part 8 of 10	1	Latest	12 January 20	21	
5.2(A)Ad	AS-	Main Development Site Flood Risk Assessment	1	Latest	12 January 20	21	
4-F	169	Addendum Appendices A-F Part 9 of 10		1 - 4 - 4			
5.2(A)Ad A-F	<u>AS-</u> 170	Main Development Site Flood Risk Assessment Addendum Appendices A-F Part 10 of 10	T	Latest	12 January 20	Z1	
	APP-		1	Latest	27 May 2020		
5.3	115 ADD	Northern Park and Ride Flood Risk Assessment	1	Lotost	07.14-1.0000		
5.3.1	<u>APP-</u> 116	Northern Park and Ride Flood Risk Assessment Figures 1- 4	1	Latest	27 May 2020		
	APP-		1	Latest	27 May 2020		
5.4	117 APP-	Southern Park and Ride Flood Risk Assessment Southern Park and Ride Flood Risk Assessment Figures	1	Latest	27 May 2020		
5.4.1	118	1 - 4	'	Latest	27 Way 2020		
	APP-		1	Latest	27 May 2020		
5.5	119 APP-	Two Village Bypass Flood Risk Assessment	1	Latest	27 May 2020		
5.5A	120	Appendix A Two Village Bypass Modelling Report		Latoot	·		
	APP-	Appendix A Two Village Bypass Modelling Report -	1	Latest	27 May 2020		
5.5A	121	Appendix A Part 1 of 2					
	APP-	Appendix A Two Village Bypass Modelling Report -	1	Latest	27 May 2020		
5.5A	<u>122</u>	Appendix A Part 2 of 2	4	1.4.4	07.14 0000		
	APP-	Appendix B Two Village Bypass Modelling Report -	1	Latest	27 May 2020		
5.5B	<u>123</u>	Appendix B Part 1 of 2	1	Latest	27 May 2020		
	APP-	Appendix B Two Village Bypass Modelling Report -	'	Latest	27 Way 2020		
5.5B	<u>124</u>	Appendix B Part 2 of 2	1	Latest	27 May 2020		
F F.C	<u>APP-</u>	Appendix C Two Village Bypass Modelling Report -	'	Latost	27 Way 2020		
5.5C	<u>125</u>	Appendix C Part 1 of 2	1	Latest	27 May 2020		
5.5C	<u>APP-</u> 126	Appendix C Two Village Bypass Modelling Report - Appendix C Part 2 of 2			, 2020		
0.00			1	Latest	27 May 2020		
5.5	<u>APP-</u> 127	Two Village Bypass Flood Risk Assessment Figures 1 - 9			_		
5.5	APP-	Two Village Bypass Flood Risk Assessment Figures 10 -	1	Latest	27 May 2020		
	128	20					
5.5	APP-	Two Village Bypass Flood Risk Assessment Figures 21 -	1	Latest	27 May 2020		
	129	30					
5.5	APP-	Two Village Bypass Flood Risk Assessment Figures 31 -	1	Latest	27 May 2020		
	130	40		I at a t	0714 0000		
5.5	APP-	Two Village Bypass Flood Risk Assessment Figures 41 -	1	Latest	27 May 2020		
5.5	<u>131</u>	50	1	Latest	27 May 2020		
J.U	APP-	Two Village Bypass Flood Risk Assessment Figures 51 -	'	Latest	27 May 2020		
5.5	<u>132</u>	60	1	Latest	27 May 2020		
	<u>APP-</u>	Two Village Bypass Flood Risk Assessment Figures 61 -		Latost	27 Way 2020		
	<u>133</u>	70	1	Latest	27 May 2020		
5.5	<u>APP-</u> 134	Two Village Bypass Flood Risk Assessment Figures 71 - 80					
J.J			1	Latest	27 May 2020		
5.5	<u>APP-</u> 135	Two Village Bypass Flood Risk Assessment Figures 81 - 88					
	AS-		1	Latest	12 January 20	21	
5.5Ad	<u>171</u>	Two Village Bypass Flood Risk Assessment Addendum	1	l cta-t	10 1	04	
5.5Ad A-D	<u>AS-</u> 172	Two Village Bypass Flood Risk Assessment Addendum Appendices A-D	1	Latest	12 January 20	<b>∠</b> I	

Building better energy together



## NOT PROTECTIVELY MARKED

		Master Document List - Submissions	Made to	the Planning in	Changes to Plans (where		
Document No.	PINS Ref.	Document Title	Versio n	Status	Submission Date	applicable)	
6	APP- 136	Sizewell Link Road Flood Risk Assessment	1	Latest	27 May 2020		
	APP-		1	Latest	27 May 2020		
6A	137 APP-	Appendix A Sizewell Link Road Modelling Report	1	Latest	27 May 2020		
6	138 REP	Sizewell Link Road Flood Risk Assessment Figures 1 - 4	1	Latest	2 June 2021		
6Ad	2-026	Sizewell Link Road Flood Risk Assessment Addendum	·		2 June 2021		
6Ad	REP 2-027	Sizewell Link Road Flood Risk Assessment Addendum Figures	1	Latest			
6Ad A-D	REP 2-028	Sizewell Link Road Flood Risk Assessment Addendum Appendices A-D Part 1 of 4	1	Latest	2 June 2021		
6Ad A-D	REP 2-029	Sizewell Link Road Flood Risk Assessment Addendum Appendices A-D Part 2 of 4	1	Latest	2 June 2021		
6Ad A-D	REP 2-030	Sizewell Link Road Flood Risk Assessment Addendum Appendices A-D Part 3 of 4	1	Latest	2 June 2021		
6Ad A-D	REP 2-031	Sizewell Link Road Flood Risk Assessment Addendum Appendices A-D Part 4 of 4	1	Latest	2 June 2021		
7	<u>APP-</u> 139	Yoxford Roundabout and Other Highway Improvements Flood Risk Assessment	1	Latest	27 May 2020		
 7	<u>APP-</u> 140	Yoxford Roundabout and Other Highway Improvements Flood Risk Assessment Figures 1 - 4	1	Latest	27 May 2020		
, 8	APP- 141	Freight Management Facility Flood Risk Assessment	1	Latest	27 May 2020		
8	APP- 142	Freight Management Facility Flood Risk Assessment	1	Latest	27 May 2020		
9	<u>APP-</u> 143	Rail Flood Risk Assessment	1	Latest	27 May 2020		
9	<u>APP-</u> 144	Rail Flood Risk Assessment Figures 1 - 7	1	Latest	27 May 2020		
10	<u>APP-</u> 145	Shadow HRA Report Volume 1: Screening and Appropriate Assessment Part 1 of 5	1	Latest	27 May 2020		
10	APP- 146	Shadow HRA Report Volume 1: Screening and Appropriate Assessment Part 2 of 5	1	Latest	27 May 2020		
10	<u>APP-</u> 147	Shadow HRA Report Volume 1: Screening and Appropriate Assessment Part 3 of 5	1	Latest	27 May 2020		
10	<u>APP-</u> 148	Shadow HRA Report Volume 1: Screening and Appropriate Assessment Part 4 of 5	1	Latest	27 May 2020		
10	<u>APP-</u> 149	Shadow HRA Report Volume 1: Screening and Appropriate Assessment Part 5 of 5	1	Latest	27 May 2020		
10	<u>APP-</u> 150	Shadow HRA Report Volume 2: Stage 3 Assessment of Alternative Solutions	1	Latest	27 May 2020		
10	<u>APP-</u> 151	Shadow HRA Report Volume 3: Stage 4 Imperative Reasons of Public Interest	1	Latest	27 May 2020		
10	<u>APP-</u> 152	Shadow HRA Report Volume 4: Compensatory Measures	1	Latest	27 May 2020		
10Ad	<u>AS-</u> 173	Shadow HRA Report Addendum	1	Latest	12 January 20	21	
10Ad 1A- )A	AS- 174	Shadow HRA Report Addendum Appendices 1A-10A Part 1 of 5	1	Latest	12 January 20	21	
10Ad 1A- )A	<u>AS-</u> <u>175</u>	Shadow HRA Report Addendum Appendices 1A-10A Part 2 of 5	1	Latest	12 January 20	21	
10Ad 1A- )A	<u>AS-</u> 176	Shadow HRA Report Addendum Appendices 1A-10A Part 3 of 5	1	Latest	12 January 20	21	
10Ad 1A- A	<u>AS-</u> <u>177</u>	Shadow HRA Report Addendum Appendices 1A-10A Part 4 of 5	1	Latest	12 January 20	21	
10Ad 1A- )A	AS- 178	Shadow HRA Report Addendum Appendices 1A-10A Part 5 of 5	1	Latest	12 January 20	21	
10Ad2	REP- 032	Shadow Habitat Regulation Assessment Report Second Addendum	1	Latest	2 June 2021		
11	<u>APP-</u> <u>153</u>	Schedule of Other Consents, Licences and Agreements	1	Superseded	27 May 2020		
11(A)	_	Schedule of Other Consents, Licences and Agreements	<u>2</u>	Superseded	24 June 2021		

Building better energy together



## NOT PROTECTIVELY MARKED

Master Document List - Submissions Made to the Planning Inspectorate  Cha							
Document No.	PINS	Decument Title	Versio	Status	Submission	Changes to Plans (where applicable)	
	Ref.	Document Title Schedule of Other Consents, Licences and Agreements	n 1	Status Superseded	Date 27 May 2020		
11A-C 11(A) A-	<u>154</u>	Appendices A-C Schedule of Other Consents, Licences and	1	Latest	24 June 2021		
	APP-	Agreements Appendices A-D	1	Latest	27 May 2020		
.12	<u>155</u>	Statement of Statutory Nuisances					
.13	<u>APP-</u> <u>156</u>	Community Impact Report	1	Latest	27 May 2020		
.13	<u>APP-</u> 157	Community Impact Report Figures 1 - 7	1	Latest	27 May 2020		
.14	APP- 158	Equality Statement	1	Latest	27 May 2020		
		ntal Statement					
.1	<u>APP-</u> 159	Volume 1 Environmental Statement - Non-Technical Summary	1	Latest	27 May 2020		
	APP-		1	Latest	27 May 2020		
.1	160	Appendices 1A - 1B  Appendix 1B Statement of Compatence	1	Latest	27 May 2020		
.1 1A-1B	<u>APP-</u> 161	Appendix 1B Statement of Competence - CONFIDENTIAL					
4	APP-	Volume 1 Introduction to the Environmental Statement	1	Latest	27 May 2020		
.1	162 APP-	Chapter 1 Introduction Figure 1.1	1	Latest	27 May 2020		
.1 1B	163	Appendix 2A - Sizewell B Relocated Facilities Environmental Statement Part 1 of 4					
. 4 0 4	APP-	Appendix 2A - Sizewell B Relocated Facilities	1	Latest	27 May 2020		
5.1 2A	164 ADD	Environmental Statement Part 2 of 4  Appendix 2A Sizewell B Relocated Facilities	1	Latest	27 May 2020		
.1 2A	<u>APP-</u> <u>165</u>	Appendix 2A - Sizewell B Relocated Facilities Environmental Statement Part 3 of 4					
4.04	APP-	Appendix 2A - Sizewell B Relocated Facilities	1	Latest	27 May 2020		
.1 2A	166	Environmental Statement Part 4 of 4  Volume 1 Introduction to the Environmental Statement	1	Latest	27 May 2020		
.1	<u>APP-</u> 167	Chapter 2 Overview of the Sizewell C Project Figure 2.1					
5.1 6A	<u>APP-</u> 168	Appendix 6A - EIA Scoping Report	1	Latest	27 May 2020		
.1 6B	<u>APP-</u> 169	Appendix 6B - EIA Scoping Opinion	1	Latest	27 May 2020		
,, r ob	APP-	Appendix 6C - Responses to EIA Scoping Opinion	1	Latest	27 May 2020		
5.1 6C	170 APP-	Comments  Volume 1 Introduction to the Environmental Statement	1	Latest	27 May 2020		
.1 6D-6Y	<u>171</u>	Chapter 6 EIA Methodology Appendices 6D - 6Y					
	<u>APP-</u>	Volume 1 Introduction to the Environmental Statement	1	Latest	27 May 2020		
.2	172 APP-	Chapter 1 Introduction  Volume 1 Introduction to the Environmental Statement	1	Latest	27 May 2020		
.2	173 APP-	Chapter 2 Overview of the Sizewell C Project  Volume 1 Introduction to the Environmental Statement	1	Latest	27 May 2020		
5.2	174	Chapter 3 Legislation and Policy Context	·				
.2	<u>APP-</u> <u>175</u>	Volume 1 Introduction to the Environmental Statement Chapter 4 Project Evolution and Alternatives	1	Latest	27 May 2020		
	APP-	Volume 1 Introduction to the Environmental Statement	1	Latest	27 May 2020		
.2	<u>176</u>	Chapter 5 Other Permits, Licences and Consents	1	Latest	27 May 2020		
.2	<u>APP-</u> 177	Volume 1 Introduction to the Environmental Statement Chapter 6 EIA Methodology					
.3	APP- 178	Volume 2 Main Development Site Chapter 1 Introduction	1	Latest	27 May 2020		
	APP-	Volume 2 Main Development Site Chapter 1 Introduction	1	Latest	27 May 2020		
.3	<u>179</u>	Figures 1.1 - 1.12	1	Superseded	27 May 2020		
				in ES Addendum			
	APP-	Volume 2 Main Development Site Chapter 2 Description		Volume 3, Appendix			
.3	180	of Permanent Development		2.2.A	07.17		
.3 2A	<u>APP-</u> <u>181</u>	Appendix 2A Outline Drainage Strategy	1	Superseded	27 May 2020		
.3 2A (A)	REP 2-033	Appendix 2A Outline Drainage Strategy	2	Latest	2 June 2021		
	APP-		1	Superseded	27 May 2020		
.3 2B	<u>182</u>	Appendix 2B Lighting Management Plan	1	Latest –	27 May 2020		
3.3	<u>APP-</u> 183	Volume 2 Main Development Site Chapter 2 Description of Permanent Development Figures 2.1 - 2.13		Figures 2.1, 2.4, 3, 2.5,			

Building better energy together



Master Document List - Submissions Made to the Planning Inspectorate							
Document	PINS	De accessor Titale	Versio	04-4	Submission	Changes to Plans (where applicable)	
No.	Ref.	Document Title	n	Status 2.6, 2.8, 2.9,	Date		
				2.10, 2.11 and 2.12			
				superseded			
				by Volume 2 Chapter 2			
				Environment			
				<u>al Statement</u> Addendum			
				Figures			
				<del>2.2.8,</del>			
				Figures 2.3, 2.5 and 2.12			
				superseded			
				<u>by Updated</u> Main			
				Development Site			
				Environment			
				al Statement and			
				Environment			
				<u>al Statement</u> Addendum			
				Figures (Doc			
			1	Ref. 6.14(A)) Was	27 May 2020		
				superseded by ES			
				Addendum			
	APP-	Volume 2 Main Development Site Chapter 3 Description		Volume 3, Appendix			
6.3	184	of Construction	2	2.2.B Latest	24 June 2021		
6.3(A)	_	Volume 2 Main Development Site Chapter 3 Description of Construction	2	Latest	<u> 24 Julie 2021</u>		
			1	Appendix 3B was	27 May 2020		
				superseded			
				by ES Addendum			
	APP-			Volume 3, Appendix			
6.3 3A-3C	185	Appendices 3A - 3C	0	2.2.C	04 less 0004		
6.3 3A- 3D(A)	_	Volume 2 Main Development Site Chapter 3 Description of Construction Appendices 3A-3D	2	Latest	24 June 2021		
			1	Latest Figures 3.1	27 May 2020		
				to 3.6 and			
				Figures 3.8 to 3.10			
				superseded by Volume 2			
				Chapter 2			
				Environment al Statement			
				Addendum			
				<u>Figures</u>			
				Figure 3.1 then			
				then superseded			
				then superseded by Updated Main			
				then superseded by Updated Main Development			
				then superseded by Updated Main Development Site Environment			
				then superseded by Updated Main Development Site Environment al Statement and			
				then superseded by Updated Main Development Site Environment al Statement and Environment			
	APP-	Volume 2 Main Development Site Chapter 3 Description		then superseded by Updated Main Development Site Environment al Statement and Environment al Statement Addendum			
6.3	<u>186</u>	of Construction Figures 3.1 - 3.14	1	then superseded by Updated Main Development Site Environment al Statement and Environment al Statement Addendum Figures	27 May 2020		
6.3 6.3		Volume 2 Main Development Site Chapter 3 Description of Construction Figures 3.1 - 3.14  Volume 2 Main Development Site Chapter 4 Description of Operation	1	then superseded by Updated Main Development Site Environment al Statement and Environment al Statement Addendum	27 May 2020		

Building better energy together



## NOT PROTECTIVELY MARKED

		Master Document List - Submissions	Made to	the Planning Ir	nspectorate Changes to Plans (whe	
Document No.	PINS Ref.	Document Title	Versio n	Status	Submission Date	applicable)
10.	APP-		1	Latest	27 May 2020	
5.3	189	Volume 2 Main Development Site Chapter 5 Description of Decommissioning				
	APP-	Volume 2 Main Development Site Chapter 6 Alternatives	1	Latest	27 May 2020	
6.3	<u>190</u>	and Design Evolution			07.11	
	APP-	Appendix 6A Alternative Sizewell B Relocated Facilities	1	Latest	27 May 2020	
6.3 6A	<u>191</u>	Implementation Scenario	1	Latest	27 May 2020	
5.3	<u>APP-</u> 192	Volume 2 Main Development Site Chapter 7 Spent Fuel and Radioactive Waste Management	'	Latest	27 May 2020	
5.0			1	Latest	27 May 2020	
6.3	<u>APP-</u> 193	Volume 2 Main Development Site Chapter 8 Conventional Waste and Material Resources				
2.0.04	APP-	Armandia OA Masta Managanant Studtonia	1	Latest	27 May 2020	
6.3 8A	<u>194</u>	Appendix 8A Waste Management Strategy	1	Latest	27 May 2020	
6.3	<u>APP-</u> 195	Volume 2 Main Development Site Chapter 9 Socio- economics				
5.0	APP-	Coononios	1	Latest	27 May 2020	
6.3 9A-9F	196 APP-	Appendices 9A - 9F  Volume 2 Main Development Site Chapter 9 Socio-	1	Latest	27 May 2020	
5.3	<u>197</u>	economics Figures 9.1 - 9.7	<u> </u>	Latest	21 IVIAY 2020	
	APP-		1	Latest	27 May 2020	
6.3	198	Volume 2 Main Development Site Chapter 10 Transport			0711	
6.3 10A- 10C	<u>APP-</u> 199	Transport Appendices 10A-10C	1	Latest	27 May 2020	
	APP-	Volume 2 Main Development Site Chapter 10 Transport	1	Latest	27 May 2020	
6.3	200 APP-	Figures 10.1 - 10.10  Volume 2 Main Development Site Chapter 10 Transport	1	Latest	27 May 2020	
6.3	201	Figures 10.11 - 10.23	'	Latest	27 May 2020	
0.0	APP-	Volume 2 Main Development Site Chapter 11 Noise and	1	Latest	27 May 2020	
6.3	202	Vibration	1	Latest	27 May 2020	
6.3 11A	<u>APP-</u> 203	Appendix 11A Noise and Vibration Baseline Report				
	APP-		1	Latest	27 May 2020	
6.3 11B	<u>204</u>	Appendix 11B Construction Noise Assessment	1	Latest	27 May 2020	
6.3 11C	<u>APP-</u> 205	Appendix 11C Operational Phase: Sound Level Assessment	'	Latest	27 Way 2020	
	APP-	Appendix 11D Sound Level Assessment of the Creation	1	Latest	27 May 2020	
6.3 11D	<u>206</u>	of Fen Meadow Compensation Areas				
	APP-	Appendix 11E Sound Level Assessment of the	1	Latest	27 May 2020	
6.3 11E	207 APP-	Proposed Sports Facilities	1	Latest	27 May 2020	
6.3 11F	208	Appendix 11F Road Traffic Flow Data	'	Latest	27 Way 2020	
	APP-	Appendix 11G Predicted Road Traffic Noise on Existing	1	Latest	27 May 2020	
6.3 11G	209	Roads	4		07.14	
6.3 11H	<u>APP-</u> 210	Appendix 11H Noise Mitigation Scheme	1	Superseded	27 May 2020	
	REP	_	2	Latest	2 June 2021	
6.3 11H (A)	2-034 APP-	Appendix 11H Noise Mitigation Scheme  Volume 2 Main Development Site Chapter 11 Noise and	1	Latest	27 May 2020	
6.3	211	Vibration Figures 11.1 - 11.8	_		,	
	APP-		1	Latest	27 May 2020	
6.3 6.3 12A-	212 APP-	Volume 2 Main Development Site Chapter 12 Air Quality	1	Latest	27 May 2020	
12F	213	Appendices 12A - 12F Part 1 of 2	<u> </u>	Laicsi	,	
6.3 12A- 12F	APP-		1	Latest	27 May 2020	
125	214 APP-	Appendices 12A - 12F Part 2 of 2  Volume 2 Main Development Site Chapter 12 Air Quality	1			
6.3	215	Figures 12.1 - 12.2		Superseded	27 May 2020	
6.3(A)	<u>AS-</u> 015	Volume 2 Main Development Site Chapter 12 Air Quality Figures 12.1 - 12.2	2	Latest	16 November 2	2020
- 1 - 1	APP-	Volume 2 Main Development Site Chapter 13	1	Latest	27 May 2020	-
5.3	<u>216</u>	Landscape and Visual				
6.3 13A-13I	<u>APP-</u> 217	Appendices 13A 13I (evoluting Appendix 13D)	1	Latest	27 May 2020	
13A-131	APP-	Appendices 13A - 13I (excluding Appendix 13B)	1	Latest	27 May 2020	
6.3 13B	218	Appendix 13B Night-time Appraisal Part 1 of 2				
S 2 12D	<u>APP-</u> 219	Appendix 13B Night-time Appraisal Part 2 of 2	'	Latest	27 May 2020	
6.3 13B		Volume 2 Main Development Site Chapter 13		Latest	27 May 2020	



		Master Document List - Submissions	Made to	the Planning In			
Document	PINS		Versio		Submission	Changes to Plans (where applicable)	
No.	Ref.	Document Title	<b>n</b>	Status Latest –	Date 27 May 2020		
				Figures 13.9.06, 13.9.10, 13.9.14 to 13.9.17, 13.9.23,			
				13.9.26 and 13.9.31 superseded by Volume 2 Chapter 2 Environment			
6.3	<u>APP-</u> 221	Volume 2 Main Development Site Chapter 13 Landscape and Visual Figures 13.9.01 - 13.9.32		al Statement Addendum Figures.			
			1	Latest – Figures 13.10.33 and 13.10.54 superseded by Volume 2 Chapter 2 Environment al Statement Addendum Figures, Figures 2.8.5 to Figures 2.8.13.	27 May 2020		
	APP-	Volume 2 Main Development Site Chapter 13		Figures 13.10.18, 13.10.22, 13.10.30, 13.10.35 to 13.10.37, 13.10.39 to 13.10.41 superseded by Figures 18.2 to 18.10 in Responses to the ExA's First Written Questions Volume 2			
6.3	222	Landscape and Visual Figures 13.10.01 - 13.10.55	1	Figures Latest_	27 May 2020		
				Figures 13.10.63, 13.10.68 and 13.10.97 superseded by Volume 2 Chapter 2 Environment al Statement Addendum Figures, Figures 2.8.19 to 2.8.23.			
				Figures 13.10.55, 13.10.65, 13.10.90 to 13.10.92 superseded by Figures 18.2 to 18.10 in Responses to the ExA's			
6.3	<u>APP-</u> 223	Volume 2 Main Development Site Chapter 13 Landscape and Visual Figures 13.10.56 - 13.10.107		First Written Questions Volume 2			

Building better energy together



## NOT PROTECTIVELY MARKED

					Planning Inspectorate  Changes to Plans (where		
Document	PINS	D	Versio	04-4	Submission	applicable)	
No.	Ref.	Document Title	n	Status Figures 18.2	Date		
			4	to 18.10	07.14		
5.3	<u>APP-</u> 224	Volume 2 Main Development Site Chapter 14 Terrestrial Ecology and Ornithology	1	Superseded	27 May 2020		
6.3(A)	AS- 033	Volume 2 Main Development Site Chapter 14 Terrestrial Ecology and Ornithology	2	Latest	08 December 2	2020	
6.3 14A	APP- 225	Appendix 14A Confidential Ecology Appendix CONFIDENTIAL	1	Latest	27 May 2020		
6.3 14A1	APP- 226	Appendix 14A1 - General Introduction	1	Latest	27 May 2020		
6.3 14A2	<u>APP-</u> 227	Appendix 14A2 - Designated Sites	1	Latest	27 May 2020		
5.3	<u>APP-</u> 228	Volume 2 Main Development Site Chapter 14 Terrestrial Ecology and Ornithology Appendix 14A2 - Designated Sites Annex 14A2.1: Figures 14A2.1 - 14A2.3	1	Latest	27 May 2020		
6.3 14A3	APP- 229	Appendix 14A3 - Plants and Habitats	1	Latest	27 May 2020		
6.3	<u>APP-</u> 230	Volume 2 Main Development Site Chapter 14 Terrestrial Ecology and Ornithology Appendix 14A3 - Plants and Habitats Annex 14A3.1: Figures 14A3.1 - 14A3.2	1	Latest	27 May 2020		
6.3 14A4	<u>APP-</u> 231	Appendix 14A4 Invertebrates	1	Latest	27 May 2020		
6.3	<u>APP-</u> 232	Volume 2 Main Development Site Chapter 14 Terrestrial Ecology and Ornithology Appendix 14A4 - Invertebrates Annex 14A4.1: Figures 14A4.1 - 14A4.3	1	Latest	27 May 2020		
6.3 14A5	APP- 233	Appendix 14A5 Amphibians	1	Latest	27 May 2020		
	APP-	Volume 2 Main Development Site Chapter 14 Terrestrial Ecology and Ornithology Appendix 14A5 - Amphibians	1	Latest	27 May 2020		
6.3	234 APP-	Annex 14A5.1: Figure 14A5.1	1	Latest	27 May 2020		
6.3 14A6	235 APP-	Appendix 14A6 Reptiles  Volume 2 Main Development Site Chapter 14 Terrestrial Ecology and Ornithology Appendix 14A6 - Reptiles	1	Latest	27 May 2020		
6.3	236 APP-	Annex 14A6.1: Figures 14A6.1 - 14A6.6	1	Latest	27 May 2020		
6.3 14A7	<u>237</u> <u>APP-</u>	Appendix 14A7 Ornithology Part 1 of 2	1	Latest	27 May 2020		
6.3 14A7	238 APP-	Appendix 14A7 Ornithology Part 1 of 2  Volume 2 Main Development Site Chapter 14 Terrestrial Ecology and Ornithology Appendix 14A7 Ornithology	1	Latest	27 May 2020		
6.3	239	Annex 14A7.1: Figures 14A7.1 - 14A7.13  Volume 2 Main Development Site Chapter 14 Terrestrial	1	Latest	27 May 2020		
6.3	<u>APP-</u> <u>240</u>	Ecology and Ornithology Appendix 14A7 Ornithology Annex 14A7.1: Figures 14A7.14 - 14A7.25 Volume 2 Main Development Site Chapter 14 Terrestrial	1	Latest	27 May 2020		
6.3	<u>APP-</u> 241	Ecology and Ornithology Appendix 14A7 Ornithology Annex 14A7.1: Figures 14A7.26 - 14A7.31			, and the second		
6.3 14A8	<u>APP-</u> 242	Appendix 14A8 Bats Part 1 of 5	1	Latest	27 May 2020		
6.3 14A8	<u>APP-</u> 243	Appendix 14A8 Bats Part 2 of 5	1	Latest	27 May 2020		
6.3 14A8	<u>APP-</u> 244	Appendix 14A8 Bats Part 3 of 5	1	Latest	27 May 2020		
6.3 14A8	<u>APP-</u> <u>245</u>	Appendix 14A8 Bats Part 4 of 5	1	Latest	27 May 2020		
6.3 14A8	<u>APP-</u> 246	Appendix 14A8 Bats Part 5 of 5	1	Latest	27 May 2020		
6.3 14A9	<u>APP-</u> 248	Appendix 14A9 Terrestrial Mammals  Volume 2 Main Development Site Chapter 14 Terrestrial	1	Latest	27 May 2020 27 May 2020		
6.3	<u>APP-</u> 249	Ecology and Ornithology Appendix 14A9 Terrestrial Mammals Annex 14A9.1: Figures 14A9.1 - 14A9.6			,		
6.3 14B1	<u>APP-</u> 250	Appendix 14B1 Plants and Habitats Synthesis Report	1	Latest	27 May 2020		
6.314B2	<u>APP-</u> 251	Appendix 14B2 Ornithology Synthesis Report	1	Latest	27 May 2020		
6.314C	<u>APP-</u> 252	Appendix 14C Protected Species	1	Latest	27 May 2020		
6.3	<u>APP-</u> 253	Volume 2 Main Development Site Chapter 14 Terrestrial Ecology and Ornithology Appendix 14C1A Bat Mitigation Strategy Figures 14C1A.1 - 14C1A.14	1	Latest	27 May 2020		
6.3	<u>APP-</u> 254	Volume 2 Main Development Site Chapter 14 Terrestrial Ecology and Ornithology Appendix 14C1B Bat Method Statement Figures 14C1B.1 - 14C1B.12	1	Latest	27 May 2020		

Building better energy together





	T	Master Document List - Submissions	Made to	the Planning In	spectorate	Changes to Blans (where
Document	PINS	Document Title	Versio	Status	Submission	Changes to Plans (where applicable)
lo. 5.3	Ref.	Document Title  Volume 2 Main Development Site Chapter 14 Terrestrial	<b>n</b>	Status Latest	Date 27 May 2020	
5.5	<u>APP-</u> 255	Ecology and Ornithology Appendix 14C2A Reptile Mitigation Strategy Figures 14C2A.1 - 14C2A.18	'		-	
6.3 14C.3A	<u>APP-</u> 256	Annex 14C.3A - Badger Mitigation Strategy CONFIDENTIAL	1	Latest	27 May 2020	
6.3 14C.3B	<u>APP-</u> 257	Annex 14C.3B - Badger Draft Licence CONFIDENTIAL	1	Latest	27 May 2020	
6.3 14C4	<u>APP-</u> 258	Appendix 14C4 Fen Meadow Compensation Study	1	Latest	27 May 2020	
6.3 14C5	<u>APP-</u> 259	Appendix 14C5 Marsh Harrier Mitigation Area Feasibility Report	1	Latest	27 May 2020	
5.3	APP- 260	Volume 2 Main Development Site Chapter 14 Terrestrial Ecology and Ornithology Appendix 14C6A Water Vole Mitigation Strategy Figures 14C6A.1 - 14C6A.8	1	Latest	27 May 2020	
6.3	<u>APP-</u> 261	Volume 2 Main Development Site Chapter 14 Terrestrial Ecology and Ornithology Appendix 14C6B Water Vole Draft Licence Figures 14C6B.1 - 14C6B.8	1	Latest	27 May 2020	
6.3	<u>APP-</u> 262	Volume 2 Main Development Site Chapter 14 Terrestrial Ecology and Ornithology Appendix 14C7A Natterjack Toad Mitigation Strategy Figures 14C7A.1 - 14C7A.5	1	Latest	27 May 2020	
6.3	<u>APP-</u> 263	Volume 2 Main Development Site Chapter 14 Terrestrial Ecology and Ornithology Appendix 14C7B Natterjack Toad Draft Licence Figures 14C7B.1 - 14C7B.5	1	Latest	27 May 2020	
6.3 14C8	APP- 264	Appendix 14C8 Consultation Table	1	Latest	27 May 2020	
6.3 14D	APP- 265	Appendix 14D Off-site Developments Assessment	1	Latest	27 May 2020	
6.3 14E	<u>APP-</u> <u>266</u> REP	Appendix 14E Biodiversity Net Gain Report	2	Superseded Latest	27 May 2020	
6.3 14E(A)	1-004	Appendix 14E Biodiversity Net Gain Report	1	Latest	12 May 2021 27 May 2020	
6.3 6.3 15A-	<u>APP-</u> <u>267</u> APP-	Volume 2 Main Development Site Chapter 15 Amenity and Recreation	1	Latest	27 May 2020	
6.3 15A- 15J 6.3 15A-	268 APP-	Appendices 15A - 15J Part 1 of 3	1	Latest	27 May 2020 27 May 2020	
15J	269	Appendices 15A - 15J Part 2 of 3	1	Latest –	27 May 2020	
6.3 15A- 15J	<u>APP-</u> 270	Appendices 15A - 15J Part 3 of 3		Appendix 15I Superseded	27 Way 2020	
2 4 5 1 (	REP	Appendix 151 Dights of May and Access Strategy	2	Superseded	2 June 2021	
6.3 15I (A)	<u>2-035</u>	Appendix 15I: Rights of Way and Access Strategy	<u>3</u>	Latest	24 June 2021	
6.3 15I (B)	APP-	Appendix 15I: Rights of Way and Access Strategy  Volume 2 Main Development Site Chapter 15 Amenity	1	Latest	27 May 2020	
6.3	<u>271</u>	and Recreation Figures 15.1 - 15.13	1	Latest	27 May 2020	
6.3 6.3 16A-	APP- 272 APP-	Volume 2 Main Development Site Chapter 16 Terrestrial Historic Environment	1	Latest	27 May 2020	
16H	273	Appendices 16A - 16H - Part 1 of 3			,	
6.3 16A- 16H	<u>APP-</u> 274	Appendices 16A - 16H - Part 2 of 3	1	Latest	27 May 2020	
			1	Latest Appendix 16H superseded by Volume 3 Chapter 2 Chapter 2 Environment al Statement Addendum Terrestrial	27 May 2020	
6.3 16A-	APP-			Historic Environment Appendices		
6.3 16D Ad	<u>275</u>	Appendices 16A - 16H - Part 3 of 3  Volume 2 Main Development Site Chapter 16  Terrestrial Historic Environment Appendix 16D:  Evaluation Fieldwork Report Addenda – MDS3 and MDS4	1	2.11.A Latest	24 June 2021	
6.3 16D Ad	APP- 276	Volume 2 Main Development Site Chapter 16 Terrestrial Historic Environment Figures 16.1 - 16.6	1	Latest	27 May 2020	
5.3	<u>APP-</u> 277	Volume 2 Main Development Site Chapter 17 Soils and Agriculture	1	Latest	27 May 2020	

Building better energy together



## **NOT PROTECTIVELY MARKED**

		Master Document List - Submissions	Made to	the Planning I	nspectorate	Observed to Bloom (shows
Document No.	PINS Ref.	Document Title	Versio n	Status	Submission Date	Changes to Plans (where applicable)
6.3 17A -	APP-		1	Latest_ Appendix 17C	27 May 2020	
17C	278	Appendices 17A - 17C  Volume 2 Main Development Site Chapter 17 Soils and Agriculture Appendix 17C: Outline Soil	2	superseded  Latest	24 June 2021	
6.3 17C (A)	APP-	Management Plan - Revision 2.0  Volume 2 Main Development Site Chapter 17 Soils and	1	Latest	27 May 2020	
3.3	<u>279</u> <u>APP-</u>	Agriculture Figures 17.1 - 17.5  Volume 2 Main Development Site Chapter 18 Geology	1	Latest	27 May 2020	
5.3	280 APP-	and Land Quality  Appendix 18A Phase 2 Geo-environmental Interpretative	1	Latest	27 May 2020	
5.318A	281 APP-	Report Part 1 of 11  Appendix 18A Phase 2 Geo-environmental Interpretative	1	Latest	27 May 2020	
5.318A	282 APP-	Report Part 2 of 11  Appendix 18A Phase 2 Geo-environmental Interpretative	1	Latest	27 May 2020	
5.318A	283 APP-	Report Part 3 of 11  Appendix 18A Phase 2 Geo-environmental Interpretative	1	Latest	27 May 2020	
5.318A	284 APP-	Report Part 4 of 11  Appendix 18A Phase 2 Geo-environmental Interpretative	1	Latest	27 May 2020	
5.318A	285 APP-	Report Part 5 of 11  Appendix 18A Phase 2 Geo-environmental Interpretative	1	Latest	27 May 2020	
6.318A	286 APP-	Report Part 6 of 11  Appendix 18A Phase 2 Geo-environmental Interpretative	1	Latest	27 May 2020	
6.318A	287 APP-	Report Part 7 of 11  Appendix 18A Phase 2 Geo-environmental Interpretative	1	Latest	27 May 2020	
6.318A	288 APP-	Report Part 8 of 11 Appendix 18A Phase 2 Geo-environmental Interpretative	1	Latest	27 May 2020	
3.318A	289 APP-	Report Part 9 of 11  Appendix 18A Phase 2 Geo-environmental Interpretative	1	Latest	27 May 2020	
6.318A	290 APP-	Report Part 10 of 11  Appendix 18A Phase 2 Geo-environmental Interpretative	1	Latest	27 May 2020	
5.318A	<u>291</u>	Report Part 11 of 11	1	Withdrawn	27 May 2020	
6.318A	<u>APP-</u> 292	Appendix F of Appendix 18A - Summary of Terrestrial Surface Water Quality Monitoring CONFIDENTIAL	1	Withdrawn	27 May 2020	
5.318A	<u>APP-</u> 293	Appendix F of Appendix 18A - Ground Investigation on Sizewell C Construction Site Area and Associated Development Part 1 of 2 CONFIDENTIAL	1	withdrawn	27 May 2020	
			1	Withdrawn	27 May 2020	
6.318A	<u>APP-</u> 294	Appendix F of Appendix 18A - Ground Investigation on Sizewell C Construction Site Area and Associated Development Part 2 of 2 CONFIDENTIAL				
5.318A	<u>APP-</u> 295	Appendix L of Appendix 18A - Pre-existing Geotechnical Data Synthesis and Interpretative Report CONFIDENTIAL	1	Withdrawn	27 May 2020	
5.3 18B - 18E	APP- 296	Appendices 18B - 18E	1	Latest	27 May 2020	
5.3	<u>APP-</u> 297	Volume 2 Main Development Site Chapter 19 Groundwater and Surface Water	1	Latest	27 May 2020	
5.3 19A	<u>APP-</u> 298	Appendix 19A Groundwater and Surface Water: Numerical Modelling Report Part 1 of 6	1	Latest	27 May 2020	
6.3 19A	<u>APP-</u> 299	Appendix 19A Groundwater and Surface Water: Numerical Modelling Report Part 2 of 6	1	Latest	27 May 2020	
6.3 19A	<u>APP-</u> 300	Appendix 19A Groundwater and Surface Water: Numerical Modelling Report Part 3 of 6	1	Latest	27 May 2020	
6.3 19A	<u>APP-</u> 301	Appendix 19A Groundwater and Surface Water: Numerical Modelling Report Part 4 of 6	1	Latest	27 May 2020	
6.3 19A	<u>APP-</u> 302	Appendix 19A Groundwater and Surface Water: Numerical Modelling Report Part 5 of 6	1	Latest	27 May 2020	



## NOT PROTECTIVELY MARKED

						Changes to Plans (where
Document No.	PINS Ref.	Document Title	Versio n	Status	Submission Date	applicable)
6.3 19A	<u>APP-</u> 303	Appendix 19A Groundwater and Surface Water: Numerical Modelling Report Part 6 of 6	1	Latest	27 May 2020	
i.3 19B	<u>APP-</u> 304	Appendix 19B: Sizewell C Conceptual Site Model of the Hydrogeological Regime Part 1 of 5	1	Latest	27 May 2020	
.3 19B	<u>APP-</u> 305	Appendix 19B: Sizewell C Conceptual Site Model of the Hydrogeological Regime Part 2 of 5	1	Latest	27 May 2020	
5.3 19B	<u>APP-</u> 306	Appendix 19B: Sizewell C Conceptual Site Model of the Hydrogeological Regime Part 3 of 5	1	Latest	27 May 2020	
i.3 19B	<u>APP-</u> <u>307</u>	Appendix 19B: Sizewell C Conceptual Site Model of the Hydrogeological Regime Part 4 of 5	1	Latest	27 May 2020	
6.3 19B	<u>APP-</u> 308	Appendix 19B: Sizewell C Conceptual Site Model of the Hydrogeological Regime Part 5 of 5	1	Latest	27 May 2020	
3.3 19C- 19F	<u>APP-</u> 309	Appendices 19C - 19F	1	Latest — Appendix 19F superseded by Volume 3 Chapter 2 Environment al Statement Addendum Appendix 2.14.A	27 May 2020	
5.3	APP- 310	Volume 2 Main Development Site Chapter 19 Groundwater and Surface Water Figures 19.1 - 19.3	1	Latest	27 May 2020	
5.3	APP- 311	Volume 2 Main Development Site Chapter 20 Coastal Geomorphology and Hydrodynamics	1	Latest	27 May 2020	
6.3 20A	<u>APP-</u> 312	Appendix 20A Coastal Geomorphology and Hydrodynamics: Synthesis for Environmental Impact Assessment	1	Latest	27 May 2020	
5.3	<u>APP-</u> 313	Volume 2 Main Development Site Chapter 20 Coastal Geomorphology and Hydrodynamics Figure 20.1	1	Latest	27 May 2020	
3.3	<u>APP-</u> <u>314</u>	Volume 2 Main Development Site Chapter 21 Marine Water Quality and Sediments	1	Superseded	27 May 2020	
6.3(A)	AS- 034	Volume 2 Main Development Site Chapter 21 Marine Water Quality and Sediments	2	Latest	08 December	2020
3.3 21A- 21F	<u>APP-</u> <u>315</u>	Appendices 21A - 21F	1	Latest	27 May 2020	
.3	<u>APP-</u> <u>316</u>	Volume 2 Main Development Site Chapter 21 Marine Water Quality and Sediments Figures 21.1 - 21.8	1	Latest Superseded	27 May 2020 27 May 2020	
5.3	<u>APP-</u> <u>317</u>	Volume 2 Main Development Site Chapter 22 Marine Ecology and Fisheries		·	Í	
5.3(A)	<u>AS-</u> 035	Volume 2 Main Development Site Chapter 22 Marine Ecology and Fisheries	2	Latest	08 December 2	2020
.3 22A	<u>APP-</u> 318	Appendix 22A - Sizewell Characterisation Report - Phytoplankton: Edition 2	1	Latest	27 May 2020	
.3 22B	<u>APP-</u> 319	Appendix 22B - Sizewell Zooplankton Characterisation: 2008-2012	1	Latest	27 May 2020	
.3 22C	<u>APP-</u> 320	Appendix 22C - Sizewell Benthic Ecology Characterisation	1	Latest	27 May 2020	
.3 22D	<u>APP-</u> <u>321</u>	Appendix 22D - Sizewell Characterisation Report - Fish	1	Latest	27 May 2020	
.3 22E	<u>APP-</u> 322	Appendix 22E - Sizewell Marine Mammals Characterisation	1	Latest	27 May 2020	
.3 22F	<u>APP-</u> 323	Appendix 22F - Review of Commercial and Recreational Fisheries activity in the vicinity of Sizewell Power Station: Edition 3	1	Latest	27 May 2020	
.3 22G	APP- 324	Appendix 22G - Predictions of Entrainment by Sizewell C in Relation to Adjacent Fish and Invertebrate Populations	1	Latest	27 May 2020	
6.3 22H	<u>APP-</u> 325	Appendix 22H - Modelling the Effect of Sizewell C Entrainment on the Phytoplankton of Sizewell B	1	Latest	27 May 2020	

Building better energy together



## NOT PROTECTIVELY MARKED

		Master Document List - Submissions	Made to	the Planning In	spectorate	
Document No.	PINS Ref.	Document Title	Versio	Status	Submission Date	Changes to Plans (where applicable)
NO.	Rei.	Document Title	<b>n</b> 1	Latest	27 May 2020	
6.3 221	<u>APP-</u> <u>326</u>	Appendix 22I - Sizewell C Impingement Predictions Based Upon Specific Cooling Water System Design	1	Latest	27 May 2020	
6.3 22J	<u>APP-</u> <u>327</u>	Appendix 22J - Modelling of Sediment Dispersion of Dredge Material for SZC Construction and Operation	'	Latost	,	
6.3 22K	<u>APP-</u> 328	Appendix 22K - Sizewell C: Site Characterisation for the Disposal of Material Associated with Drilling and Dredging	1	Latest	27 May 2020	
6.3 22L	<u>APP-</u> 329	Appendix 22L - Underwater Noise Effects Assessment for Sizewell C: Edition 2	1	Latest	27 May 2020	
6.3 22M	APP- 330	Appendix 22M - Sizewell C Marine Ecology and Fisheries Final Scoping Report. Edition 2	1	Latest	27 May 2020	
6.3 22N	APP- 331	Appendix 22N - Sizewell C Draft Marine Mammal Mitigation Protocol (MMMP)	1	LatestSupers eded	27 May 2020	
6.3 22N(A)	_	Appendix 22N - Sizewell C Draft Marine Mammal Mitigation Protocol (MMMP)	2	Latest	24 June 2021	
6.3 220	APP- 332	Appendix 22O - Eels Regulations Compliance Assessment	1	Latest	27 May 2020	
6.3	APP- 333	Volume 2 Main Development Site Chapter 22 Marine Ecology and Fisheries Figures 22.1 - 22.16	1	Latest	27 May 2020	
6.3	APP- 334	Volume 2 Main Development Site Chapter 23 Marine Historic Environment	1	Latest	27 May 2020	
6.3 23A- 23C	<u>APP-</u> 335	Appendices 23A - 23C	1	Latest	27 May 2020	
6.3	<u>APP-</u> 336	Volume 2 Main Development Site Chapter 23 Marine Historic Environment Figure 23.1 - 23.3		Figure 23.1 superseded by Volume 2 Chapter 2 Environment al Statement Addendum Figures, Figure 2.18.1		
	APP- 337	Volume 2 Main Development Site Chapter 24 Marine	1	Latest	27 May 2020	
6.3 6.3 24A- 24V	<u>APP-</u> 338	Navigation Appendices 24A - 24B	1	Latest	27 May 2020	
6.3	APP- 339	Volume 2 Main Development Site Chapter 24 Marine Navigation Figures 24.1 - 24.4	1	Latest	27 May 2020	
6.3	APP- 340	Volume 2 Main Development Site Chapter 25 Radiological Considerations	1	Latest	27 May 2020	
6.3 25A- 25C	APP- 341	Appendices 25A - 25C	1	Latest	27 May 2020	
6.3	APP- 342	Volume 2 Main Development Site Chapter 26 Climate Change	1	Latest	27 May 2020	
6.3 26A- 26B	APP- 343	Appendices 26A - 26B	1	Latest	27 May 2020	
6.3	APP- 344	Volume 2 Main Development Site Chapter 27 Major Accidents and Disasters	1	Latest	27 May 2020	
6.3 27A	APP- 345	Appendix 27A Sizewell C Project Environmental Risk Record	1	Latest	27 May 2020	
6.3	APP- 346	Volume 2 Main Development Site Chapter 28 Health and Wellbeing	1	Latest	27 May 2020	
6.3 28A- 28C	APP- 347	Appendices 28A - 28C	1	Latest	27 May 2020	
6.4	APP- 348	Volume 3 Northern Park and Ride Chapter 1 Introduction	1	Latest	27 May 2020	
6.4	APP- 349	Volume 3 Northern Park and Ride Chapter 1 Introduction Figures 1.1 - 1.2	1	Latest	27 May 2020	
6.4	<u>APP-</u> 350	Volume 3 Northern Park and Ride Chapter 2 Description of the Northern Park and Ride	1	LatestSupers eded by Volume 3 Chapter 3 Environment	27 May 2020	

Building better energy together




## NOT PROTECTIVELY MARKED

		Master Document List - Submissions	Made to	the Planning In	spectorate	Changes to Blaze (where
Document No.	PINS Ref.	Document Title	Versio n	Status	Submission Date	Changes to Plans (where applicable)
NO.	Kel.	Document Title	"	al Statement Addendum Description of Development Appendix 3.2.A	Date	
6.4 2A	<u>APP-</u> 351	Appendix 2A Proposed Development Drawings	1	Latest	27 May 2020	
6.4 6.4	APP- 352	Volume 3 Northern Park and Ride Chapter 2 Description of the Northern Park and Ride Figures 2.1 - 2.6	1	Latest	27 May 2020	
6.4	<u>APP-</u> <u>353</u>	Volume 3 Northern Park and Ride Chapter 3 Alternatives and Design Evolution	1	Latest	27 May 2020	
6.4	<u>APP-</u> <u>354</u>	Volume 3 Northern Park and Ride Chapter 4 Noise and Vibration	1	Latest	27 May 2020	
6.4 4A	<u>APP-</u> 355	Appendix 4A Construction and Operational Noise Assessment	1	Latest	27 May 2020	
6.4	<u>APP-</u> 356	Volume 3 Northern Park and Ride Chapter 1 Introduction Figures 1.1 - 1.2	1	Latest	27 May 2020	
6.4	APP- 357	Volume 3 Northern Park and Ride Chapter 5 Air Quality	1	Latest	27 May 2020	
6.4 5A	APP- 358	Appendix 5A Dust Risk Assessment for Northern Park and Ride	1	Latest	27 May 2020	
6.4	APP- 359	Volume 3 Northern Park and Ride Chapter 5 Air Quality Figure 5.1	1	Latest	27 May 2020	
6.4	APP- 360	Volume 3 Northern Park and Ride Chapter 6 Landscape and Visual	1	Latest	27 May 2020	
6.4 6A-6B	APP- 361	Appendices 6A - 6B	1	Latest	27 May 2020	
6.4	APP- 362	Volume 3 Northern Park and Ride Chapter 6 Landscape and Visual Figures 6.1 - 6.14	1	Latest	27 May 2020	
6.4	APP- 363	Volume 3 Northern Park and Ride Chapter 7 Terrestrial Ecology and Ornithology	1	Latest	27 May 2020	
6.4 7A	<u>APP-</u> 364	Appendix 7A Ecological Baseline and Method Statements	1	Latest	27 May 2020	
6.4	<u>APP-</u> 365	Volume 3 Northern Park and Ride Chapter 7 Terrestrial Ecology and Ornithology Appendix 7A Ecological Baseline and Method Statement Annex 7A.1: Figures 7.1 - 7.9	1	Latest	27 May 2020	
6.4	APP- 366	Volume 3 Northern Park and Ride Chapter 8 Amenity and Recreation	1	Latest	27 May 2020	
6.4	APP- 367	Volume 3 Northern Park and Ride Chapter 8 Amenity and Recreation Figure 8.1	1	Latest	27 May 2020	
6.4	APP- 368	Volume 3 Northern Park and Ride Chapter 9 Terrestrial Historic Environment	1	Latest	27 May 2020	
6.4 9A-9D	APP- 369	Appendices 9A - 9D	1	Latest	27 May 2020	
6.4	APP- 370	Volume 3 Northern Park and Ride Chapter 9 Terrestrial Historic Environment Figures 9.1 - 9.3	1	Latest	27 May 2020	
6.4	APP- 371	Volume 3 Northern Park and Ride Chapter 10 Soils and Agriculture	1	Latest	27 May 2020	
6.4 10A	APP- 372	Appendix 10A Agricultural Land Classification	1	Latest	27 May 2020	
6.4	<u>APP-</u> <u>373</u>	Volume 3 Northern Park and Ride Chapter 10 Soils and Agriculture Figures 10.1 - 10.5	1	Latest	27 May 2020	
6.4	<u>APP-</u> <u>374</u>	Volume 3 Northern Park and Ride Chapter 11 Geology and Land Quality	1	Latest	27 May 2020	
6.4 11A- 11C	<u>APP-</u> <u>375</u>	Appendices 11A-11C	1	Latest	27 May 2020	
6.4	<u>APP-</u> <u>376</u>	Volume 3 Northern Park and Ride Chapter 12 Groundwater and Surface Water	1	Latest	27 May 2020	
6.4	<u>APP-</u> 377	Volume 3 Northern Park and Ride Chapter 12 Groundwater and Surface Water Figure 12.1	1	Latest	27 May 2020	
6.5	APP- 378	Volume 4 Southern Park and Ride Chapter 1 Introduction	1	Latest	27 May 2020	



	T	Master Document List - Submissions	Made to	the Planning In			
Document	PINS	Decument Title	Versio	Status	Submission	Changes to Plans (where applicable)	
lo.	Ref.	Volume 4 Southern Park and Ride Chapter 1	<b>n</b>	Status Latest	<b>Date</b> 27 May 2020		
.5	379	Introduction Figures 1.1 - 1.2			0714 0000		
			1	Superseded by Volume 3	27 May 2020		
				Chapter 3 Environment			
				al Statement			
				Addendum Description			
				of			
	APP-	Volume 4 Southern Park and Ride Chapter 2		Development Appendix			
6.5	380	Description of the Southern Park and Ride	4	4.2.ALatest	07.140000		
6.52A	<u>APP-</u> <u>381</u>	Appendix 2A	1	Latest	27 May 2020		
			1	Latest_ Figures 2.1,	27 May 2020		
				2.4, 2.5 and			
				2.6 superseded			
				by Volume 2			
				Chapter 4 Environment			
		Volume 4 Southern Park and Ride Chapter 2		<u>al Statement</u> <u>Addendum</u>			
	APP-	Description of the Southern Park and Ride Figures 2.1 -		Figures 4.2.2			
5.5	382	2.6	1	to 4.2.5 Latest	27 May 2020		
S.5	<u>APP-</u> <u>383</u>	Volume 4 Southern Park and Ride Chapter 3 Alternatives and Design Evolution					
6.5	<u>APP-</u> 384	Volume 4 Southern Park and Ride Chapter 4 Noise and Vibration	1	Latest	27 May 2020		
0.0	APP-	Appendix 4A Construction and Operational Noise	1	Latest	27 May 2020		
5.5 4A	<u>385</u>	Assessment		Latart	07.140000		
3.5	<u>APP-</u> 386	Volume 4 Southern Park and Ride Chapter 4 Noise and Vibration Figures 4.1 - 4.7	1	Latest	27 May 2020		
J.J	APP-	Vibration Figures 4.1 - 4.7	1	Latest	27 May 2020		
8.5	387	Volume 4 Southern Park and Ride Chapter 5 Air Quality					
	APP-	Appendix 5A Dust Risk Assessment for Southern Park	1	Latest	27 May 2020		
6.5 5A	388	and Ride	1	Latest	27 May 2020		
3.5	<u>APP-</u> 389	Volume 4 Southern Park and Ride Chapter 5 Air Quality Figure 5.1			,		
	APP-	Volume 4 Southern Park and Ride Chapter 6 Landscape	1	Latest	27 May 2020		
3.5	390	and Visual	1	Lataat	27 May 2020		
6.5 6A-6B	<u>APP-</u> <u>391</u>	Appendices 6A - 6B	1	Latest	27 May 2020		
S.5	<u>APP-</u> 392	Volume 4 Southern Park and Ride Chapter 6 Landscape and Visual Figures 6.1 - 6.12	1	Latest	27 May 2020		
	APP- 393	Volume 4 Southern Park and Ride Chapter 6 Landscape	1	Latest	27 May 2020		
3.5	APP-	and Visual Figures 6.13 - 6.16  Volume 4 Southern Park and Ride Chapter 7 Terrestrial	1	Latest	27 May 2020		
8.5	<u>394</u>	Ecology and Ornithology					
	APP-	Appendix 7A Ecological Baseline and Method	1	Latest	27 May 2020		
6.5 7A	<u>395</u>	Statements  Volume 4 Southern Park and Ride Chapter 7 Terrestrial	1	Latest	27 May 2020		
	APP-	Ecology and Ornithology Appendix 7A Ecological					
.5	<u>396</u>	Baseline and Method Statement Annex 7A.1: Figures 7.1 - 7.13					
	APP-	Volume 4 Southern Park and Ride Chapter 8 Amenity	1	Latest	27 May 2020		
5.5	<u>397</u>	and Recreation	1	Latest	27 May 2020		
5.5	<u>APP-</u> 398	Volume 4 Southern Park and Ride Chapter 8 Amenity and Recreation Figure 8.1	L'	Latost	2. May 2020		
	APP-	Volume 4 Southern Park and Ride Chapter 9 Terrestrial	1	Latest	27 May 2020		
.5	399	Historic Environment	1	Latest	27 May 2000		
.5 9A-9D	<u>APP-</u> <u>400</u>	Appendices 9A - 9D	1	Latest	27 May 2020		
.5	APP- 401	Volume 4 Southern Park and Ride Chapter 9 Terrestrial Historic Environment Figures 9.1 - 9.3	1	Latest	27 May 2020		
.0	APP-	Volume 4 Southern Park and Ride Chapter 10 Soils and	1	Latest	27 May 2020		
.5	402	Agriculture					

Building better energy together





		Master Document List - Submissions	Made to	the Planning In	spectorate	
Document No.	PINS Ref.	Document Title	Versio n	Status	Submission Date	Changes to Plans (where applicable)
6.5 10A	<u>APP-</u> 403	Appendix 10A Agricultural Land Classification	1	Latest	27 May 2020	
6.5	APP- 404	Volume 4 Southern Park and Ride Chapter 10 Soils and Agriculture Figures 10.1 - 10.4	1	Latest	27 May 2020	
6.5	<u>APP-</u> 405	Volume 4 Southern Park and Ride Chapter 11 Geology and Land Quality	1	Latest	27 May 2020	
6.511A- 11C	APP- 406	Appendices 11A - 11C	1	Latest	27 May 2020	
6.5	<u>APP-</u> <u>407</u>	Volume 4 Southern Park and Ride Chapter 12 Groundwater and Surface Water	1	Latest	27 May 2020	
6.6	<u>APP-</u> 408	Volume 4 Southern Park and Ride Chapter 12 Groundwater and Surface Water Figure 12.1	1	Latest	27 May 2020	
6.6	<u>APP-</u> 409	Volume 5 Two Village Bypass Chapter 1 Introduction	1	Latest	27 May 2020	
6.6	<u>APP-</u> 410	Volume 5 Two Village Bypass Chapter 1 Introduction Figures 1.1 - 1.3	1	Latest	27 May 2020	
6.6	<u>APP-</u> 411	Volume 5 Two Village Bypass Chapter 2 Description of Two Village Bypass	1	Latest Superseded by Volume 3 Chapter 3 Environment al Statement Addendum Description of Development Appendix 5.2.A	27 May 2020	
6.62A	APP- 412	Appendix 2A Proposed Development Drawings	1	Latest	27 May 2020	
6.6	<u>APP-</u> 413	Volume 5 Two Village Bypass Chapter 2 Description of Two Village Bypass Figures 2.1 - 2.6		Superseded by Volume 2 Chapter 5 Environment al Statement Addendum Figures 5.2.2 to 5.2.7	27 May 2020	
6.6	<u>APP-</u> 414	Volume 5 Two Village Bypass Chapter 3 Alternatives and Design Evolution	1	Latest	27 May 2020	
6.6	APP- 415	Volume 5 Two Village Bypass Chapter 4 Noise and Vibration	1	Latest	27 May 2020	
6.6	APP- 416	Appendices 4A - 4B	1	Latest	27 May 2020	
6.6	<u>APP-</u> 417	Volume 5 Two Village Bypass Chapter 4 Noise and Vibration Figures 4.1 - 4.2	1	Latest	27 May 2020	
6.6	<u>APP-</u> 418	Volume 5 Two Village Bypass Chapter 5 Air Quality	1	Latest	27 May 2020	
6.6 5A	<u>APP-</u> 419	Appendix 5A Dust Risk Assessment for Two Village Bypass	1	Latest	27 May 2020	
6.6	APP- 420	Volume 5 Two Village Bypass Chapter 5 Air Quality Figure 5.1	1	Latest	27 May 2020	
6.6	APP- 421	Volume 5 Two Village Bypass Chapter 6 Landscape and Visual	1	Latest	27 May 2020	
6.6 6A-6B	APP- 422	Appendices 6A - 6B	1	Latest	27 May 2020	
6.6	APP- 423	Volume 5 Two Village Bypass Chapter 6 Landscape and Visual Figures 6.1 - 6.12	1	Latest	27 May 2020	
6.6	<u>APP-</u> <u>424</u>	Volume 5 Two Village Bypass Chapter 6 Landscape and Visual Figures 6.13 - 6.16	1	Latest	27 May 2020	
6.6	<u>APP-</u> <u>425</u>	Volume 5 Two Village Bypass Chapter 7 Terrestrial Ecology and Ornithology	1	Latest	27 May 2020	
6.6 7A	<u>APP-</u> 426	Appendix 7A Ecological Baseline and Method Statements	1	Latest _ Annex 7A.4 superseded by Biodiversity Net Gain Report – Two Village	27 May 2020	

Building better energy together



## NOT PROTECTIVELY MARKED

		Master Document List - Submissions	wade to	the Planning in			
Document No.	PINS Ref.	Document Title	Versio n	Status Bypass (Doc	Submission Date	Changes to Plans (where applicable)	
		Volume 5 Two Village Bypass Chapter 7 Terrestrial Ecology and Ornithology Appendix 7A Ecological	1	Ref. 9.6) Latest	27 May 2020		
.6	<u>APP-</u> <u>427</u>	Baseline and Method Statement Annex 7A.1: Figures 7.1 - 7.15	1	Latest	27 May 2020		
.6 7A.5A	<u>APP-</u> <u>428</u>	Annex 7A.5A Draft Badger Licence Method Statement CONFIDENTIAL	1	Latest	27 May 2020		
.6	<u>APP-</u> 429	Volume 5 Two Village Bypass Chapter 8 Amenity and Recreation	1	Latest	27 May 2020		
.6 8A	<u>APP-</u> <u>430</u>	Appendix 8A Tranquillity Assessment using the Natural Tranquillity Method	1	Latest	27 May 2020		
5.6	<u>APP-</u> <u>431</u>	Volume 5 Two Village Bypass Chapter 8 Amenity and Recreation Figures 8.1 - 8.2	1	Latest	27 May 2020		
5.6	<u>APP-</u> <u>432</u>	Volume 5 Two Village Bypass Chapter 9 Terrestrial Historic Environment	1	Latest –	27 May 2020		
	APP-			Appendix 9C is superseded			
6.6 9A-9D	433	Appendices 9A - 9D  Volume 5 Two Village Bypass Chapter 9 Terrestrial  Historic Environment Appendix 9C: Geophysical  Survery Report	2	by the below  Latest	24 June 2021		
6.6	APP- 434	Volume 5 Two Village Bypass Chapter 9 Terrestrial Historic Environment Figures 9.1 - 9.4	1	Latest	27 May 2020		
5.6	APP- 435	Volume 5 Two Village Bypass Chapter 10 Soils and Agriculture	1	Latest	27 May 2020		
6.6 10A	APP- 436	Appendix 10A Agricultural Land Classification Report	1	Latest	27 May 2020		
5.6	<u>APP-</u> 437	Volume 5 Two Village Bypass Chapter 10 Soils and Agriculture Figures 10.1 - 10.5	1	Latest Superseded by Volume 2 Chapter 5 Environment al Statement Addendum Figures 5.9.2 to 5.9.5	27 May 2020		
6.6	APP- 438	Volume 5 Two Village Bypass Chapter 11 Geology and Land Quality	1	Latest	27 May 2020		
5.6 11A- 1C	<u>APP-</u> 439	Appendices 11A - 11C Part 1 of 2	1	Latest	27 May 2020		
5.6 11A- 1C	APP- 440	Appendices 11A - 11C Part 2 of 2	1	Latest	27 May 2020		
5.6	APP- 441	Volume 5 Two Village Bypass Chapter 12 Groundwater and Surface Water	1	Latest	27 May 2020		
5.6 12A	APP- 442	Appendix 12A Two Village Bypass River Corridor Survey	1	Latest	27 May 2020		
5.6	<u>APP-</u> <u>443</u>	Volume 5 Two Village Bypass Chapter 12 Groundwater and Surface Water Figure 12.1	1	Latest	27 May 2020		
5.7	<u>APP-</u> <u>444</u>	Volume 6 Sizewell Link Road Chapter 1 Introduction	1	Latest	27 May 2020		
6.7	<u>APP-</u> <u>445</u>	Volume 6 Sizewell Link Road Chapter 1 Introduction Figures 1.1 - 1.4	1	Superseded	27 May 2020 27 May 2020		
5.7	<u>APP-</u> 446	Volume 6 Sizewell Link Road Chapter 2 Description of Sizewell Link Road	'	by Volume 3 Chapter 3 Environment al Statement Addendum Description of Development Appendix 6.2.ALatest	27 May 2020		
		C.E.S. FOIL EITH, 1.000	1	Latest	27 May 2020		

Building better energy together



## NOT PROTECTIVELY MARKED

Document Title			Master Document List - Submissions						
APP			Document Title		Status		Changes to Plans (where applicable)		
APP.   Volume 6 Sizewell Link Road Chapter 2 Description of   Supering and by Volume 2   They Sizewell Link Road Chapter 3 Description of   Sizewell Link Road Chapter 3 Alternatives and   Latest   27 May 2020		APP-	Volume 6 Sizewell Link Road Chapter 2 Description of						
APP	.7 2A	448	Sizewell Link Road Appendix 2A	1	Latest	27 May 2020			
APP. Volume 6 Sizewell Link Road Chapter 2 Description of the Sizewell Link Road Chapter 2 Description of the Sizewell Link Road Chapter 3 Atternatives and Design Excellular Road Chapter 4 Noise and Vibration 1 Latest 27 May 2020  3.7 451 Vibration 5 APP. Volume 6 Sizewell Link Road Chapter 4 Noise and Vibration 1 Latest 27 May 2020  3.7 451 Vibration 6 APP. Volume 6 Sizewell Link Road Chapter 4 Noise and Vibration 1 Latest 27 May 2020  3.7 452 Vibration Figures 4.1 - 4.2 Vibration Figures 5.1 Vibration Figures 5.1 Vibration Figures 6.1 V					Superseded				
APP.   Volume 6 Sizewell Link Road Chapter 2 Description of   Figures 3.2   1.2.11   Litest   27 May 2020									
APP.   Volume 6 Sizewell Link Road Chapter 2 Description of the Sizewell Link Road Chapter 3 App.   Latest   27 May 2020					Environment				
APP									
APP.	-								
APPL   Volume 6 Sizewell Link Road Chapter 4 Noise and   Latest   27 May 2020	)./		-	1		27 May 2020			
APP	.7								
1				1	Latest	27 May 2020			
7.7 AA-8	5.7	<u>451</u>							
APP	7 4A-4B		Appendices 4A - 4B	1	Latest	27 May 2020			
APP.   APP.   APP.   APP.   AFF.		APP-	Volume 6 Sizewell Link Road Chapter 4 Noise and	1	Latest	27 May 2020			
APP	.7		Vibration Figures 4.1 - 4.2	1	Latest	27 May 2020			
APP.   Appendix SA Dust Nisk Assessment for Sizewell Link   Road   Appendix SA Dust Nisk Assessment for Sizewell Link   Road   Appendix SA Dust Nisk Assessment for Sizewell Link   Appendix SA Dust Nisk Sizewell Link   Appendix Sizewell Link	.7		Volume 6 Sizewell Link Road Chapter 5 Air Quality			·			
APP.   Volume 6 Sizewell Link Road Chapter 5 Air Quality				1	Latest	27 May 2020			
APP-	5.7 5A			1	Latest	27 May 2020			
APP-   Volume 6 Sizewell Link Road Chapter 6 Landscape and   1   Latest   27 May 2020	3.7			•					
APP-	<i>7.1</i>			1	Latest	27 May 2020			
Appendices 6A - 6B	6.7	<u>457</u>							
APP	\$ 7.6Δ_6B		Appendices 64 - 6B	1	Latest	27 May 2020			
APP-   Volume 6 Stzewell Link Road Chapter 6 Landscape and   Latest   27 May 2020		APP-	Volume 6 Sizewell Link Road Chapter 6 Landscape and	1	Latest	27 May 2020			
APP.	5.7			1	Latest	27 May 2020			
APP   Volume 6 Sizewell Link Road Chapter 7 Terrestrial   Latest   Annex 7A.4   Superseded   DY   Biodiversity   Net Gain   Report   Sizewell Link Road Chapter 7 Terrestrial   Ecology and Ornithology   Appendix 7A Ecological Baseline and Method   Statements   Volume 6 Sizewell Link Road Chapter 7 Terrestrial   Ecology and Ornithology Appendix 7A Ecological   Baseline and Method Statements   Appendix 7A Ecological   Baseline and Method Statements Annex 7A.1: Figures   7.1 - 7.18	6.7					-			
1				1	Latest	27 May 2020			
APP- Appendix 7A Ecological Baseline and Method Statements  Notume 6 Sizewell Link Road Chapter 7 Terrestrial Ecology and Ornithology Appendix 7A Ecological Baseline and Method Statements  APP- 462  APP- 463  APP- 463  APP- 464  APP- 465  APP- 465  APP- 466  APP- 466  APP- 467  APP- 468  APP- 466  APP- 467  APP- 468  APP- 468  APP- 468  APP- 468  APP- 467  APP- 468  APP- 46	5.7	<u>461</u>	Ecology and Ornithology	1	Latest -	27 May 2020			
APP- Appendix 7A Ecological Baseline and Method Statements  Volume 6 Sizewell Link Road Chapter 7 Terrestrial Ecology and Ornithology Appendix 7A Ecological Baseline and Method Statements Annex 7A.1: Figures 7.1 - 7.18  APP- Appendix 8A Tranquillity Assessment using the Natural Tranquillity Method  APP- 465  APP- 466  APP- 467  APP- 467  APP- 468  Appendices 9A-9D  Volume 6 Sizewell Link Road Chapter 9 Terrestrial Historic Environment Appendix 9D: Evaluation Fieldwork Report  APP- Volume 6 Sizewell Link Road Chapter 9 Terrestrial Historic Environment Appendix 9D: Evaluation Fieldwork Report  APP- Volume 6 Sizewell Link Road Chapter 9 Terrestrial Historic Environment Appendix 9D: Evaluation Fieldwork Report  APP- Volume 6 Sizewell Link Road Chapter 9 Terrestrial Historic Environment Appendix 9D: Evaluation Fieldwork Report  APP- Volume 6 Sizewell Link Road Chapter 9 Terrestrial Historic Environment Appendix 9D: Evaluation Fieldwork Report  APP- Volume 6 Sizewell Link Road Chapter 9 Terrestrial Historic Environment Appendix 9D: Evaluation Fieldwork Report  APP- Volume 6 Sizewell Link Road Chapter 9 Terrestrial Historic Environment Appendix 9D: Evaluation Fieldwork Report  APP- Volume 6 Sizewell Link Road Chapter 9 Terrestrial Historic Environment Appendix 9D: Evaluation Fieldwork Report  APP- Volume 6 Sizewell Link Road Chapter 9 Terrestrial Historic Environment Appendix 9D: Evaluation Fieldwork Report  APP- Volume 6 Sizewell Link Road Chapter 9 Terrestrial Historic Environment Appendix 9D: Evaluation Fieldwork Report  APP- Volume 6 Sizewell Link Road Chapter 9 Terrestrial Historic Environment Appendix 9D: Evaluation Fieldwork Report  APP- Volume 6 Sizewell Link Road Chapter 9 Terrestrial Historic Environment Appendix 9D: Evaluation Fieldwork Report  APP- Volume 6 Sizewell Link Road Chapter 9 Terrestrial Historic Environment Appendix 9D: Evaluation Fieldwork Report  APP- Volume 6 Sizewell Link Road Chapter 9 Terrestrial Historic Environment Appendix 9D: Evaluation Fieldwork Report  APP- Volume 6 Sizewell Link Roa					Annex 7A.4				
APP- Appendix 7A Ecological Baseline and Method Statements Volume 6 Sizewell Link Road Chapter 7 Terrestrial Ecology and Ornithology Appendix 7A Ecological Baseline and Method Statements Annex 7A.1: Figures 7.1 - 7.18 APP- Appendix 8A Tranquillity Road Chapter 8 Amenity and Recreation APP- Appendix 8A Tranquillity Assessment using the Natural Tranquillity Method APP- APP- APP- APP- APP- APP- APP- APP									
APP- Appendix 7A Ecological Baseline and Method Statements  Volume 6 Sizewell Link Road Chapter 7 Terrestrial Ecology and Ornithology Appendix 7A Ecological Baseline and Method Statements Annex 7A.1: Figures 7.1 - 7.18  APP- A63 APP- A64 APP- A64 APP- APP- A65 APP- A66 APP- APP- A66 APP- APP- APP- A									
APP- 462 Appendix 7A Ecological Baseline and Method Statements  Volume 6 Sizewell Link Road Chapter 7 Terrestrial Ecology and Ornithology Appendix 7A Ecological Baseline and Method Statements Annex 7A.1: Figures 7.1 - 7.18  APP- 463 Appendix 8A Tranquillity Assessment using the Natural Tranquillity Method  APP- 465 Appendix 8A Tranquillity Method  APP- 466 Recreation  APP- 467 Volume 6 Sizewell Link Road Chapter 8 Amenity and Recreation Figures 8.1 - 8.2  APP- 467 Appendix 8A Tranquillity Assessment using the Natural Tranquillity Method  APP- 467 Appendix 8A Tranquillity Method  APP- 468 Appendices 9A-9D  Volume 6 Sizewell Link Road Chapter 9 Terrestrial Historic Environment  APP- 468 Appendices 9A-9D  Volume 6 Sizewell Link Road Chapter 9 Terrestrial Historic Environment Appendix 9D: Evaluation Fieldwork Report  APP- Volume 6 Sizewell Link Road Chapter 9 Terrestrial Historic Environment Appendix 9D: Evaluation Fieldwork Report  APP- Volume 6 Sizewell Link Road Chapter 9 Terrestrial Historic Environment Appendix 9D: Evaluation Fieldwork Report  APP- Volume 6 Sizewell Link Road Chapter 9 Terrestrial Historic Environment Appendix 9D: Evaluation Fieldwork Report  APP- Volume 6 Sizewell Link Road Chapter 9 Terrestrial 1 Latest 27 May 2020  Latest 24 June 2021					Report –				
Statements		۸DD	Appendix 7A Ecological Resoling and Method						
Ecology and Ornithology Appendix 7A Ecological Baseline and Method Statements Annex 7A.1: Figures 7.1 - 7.18  APP- 463 7.1 - 7.18  Volume 6 Sizewell Link Road Chapter 8 Amenity and Recreation  APP- 464 APP- 465 APP- 466 APP- 467 APP- 468 APP- 469 APP- 469 APP- 469 APP- 460 APP- APP- 460 APP- APP- APP- APP- APP- APP- APP- APP	5.7 7A								
Baseline and Method Statements Annex 7A.1: Figures 7.1 - 7.18  Volume 6 Sizewell Link Road Chapter 8 Amenity and Recreation  APP- 464 APP- 465 APP- 465 APP- 465 APP- 465 APP- 466 APP- 466 APP- 466 APP- 466 APP- 466 APP- 466 APP- 467 APP- 467 APP- 467 APP- 468 APP- 468 APP- 469 APP-				1	Latest	27 May 2020			
APP- 464 Recreation  APP- 465 Appendix 8A Tranquillity Assessment using the Natural Tranquillity Method  APP- 466 Volume 6 Sizewell Link Road Chapter 8 Amenity and Recreation Figures 8.1 - 8.2  APP- 467 Volume 6 Sizewell Link Road Chapter 9 Terrestrial Historic Environment  APP- 468 Appendices 9A-9D  Volume 6 Sizewell Link Road Chapter 9 Terrestrial Historic Environment  APP- 468 Appendices 9A-9D  Volume 6 Sizewell Link Road Chapter 9 Terrestrial Historic Environment  APP- 468 Appendices 9A-9D  Volume 6 Sizewell Link Road Chapter 9 Terrestrial Historic Environment Appendix 9D:  Social Sizewell Link Road Chapter 9 Terrestrial Historic Environment Appendix 9D: Evaluation Fieldwork Report  APP- Volume 6 Sizewell Link Road Chapter 9 Terrestrial Historic Environment Appendix 9D: Evaluation Fieldwork Report  APP- Volume 6 Sizewell Link Road Chapter 9 Terrestrial I Latest 27 May 2020  Latest 24 June 2021			Baseline and Method Statements Annex 7A.1: Figures						
APP- 464 Recreation  APP- Appendix 8A Tranquillity Assessment using the Natural Tranquillity Method  APP- 465 Tranquillity Method  APP- 466 Recreation Figures 8.1 - 8.2  APP- 467 Volume 6 Sizewell Link Road Chapter 8 Amenity and Recreation Figures 8.1 - 8.2  APP- 468 Appendices 9A-9D  APP- 468 Appendices 9A-9D  Volume 6 Sizewell Link Road Chapter 9 Terrestrial Historic Environment  APP- 468 Appendices 9A-9D  Volume 6 Sizewell Link Road Chapter 9 Terrestrial Historic Environment Appendix 9D: Signature Sizewell Link Road Chapter 9 Terrestrial Historic Environment Appendix 9D: Fieldwork Report  APP- Volume 6 Sizewell Link Road Chapter 9 Terrestrial Historic Environment Appendix 9D: Fieldwork Report  Volume 6 Sizewell Link Road Chapter 9 Terrestrial Historic Environment Appendix 9D: Fieldwork Report  Volume 6 Sizewell Link Road Chapter 9 Terrestrial Historic Environment Appendix 9D: Fieldwork Report  Volume 6 Sizewell Link Road Chapter 9 Terrestrial Historic Environment Appendix 9D: Fieldwork Report  Volume 6 Sizewell Link Road Chapter 9 Terrestrial Latest  27 May 2020  27 May 2020  28 Latest  29 Latest  20 May 2020	5.7			1	Latest	27 May 2020			
APP- 465 Appendix 8A Tranquillity Assessment using the Natural Tranquillity Method  APP- 466 Appendix 8A Tranquillity Assessment using the Natural Tranquillity Method  Volume 6 Sizewell Link Road Chapter 8 Amenity and Recreation Figures 8.1 - 8.2  Volume 6 Sizewell Link Road Chapter 9 Terrestrial Historic Environment  1 Latest 27 May 2020  27 May 2020  Latest 27 May 2020  Latest 27 May 2020  Latest 27 May 2020  APP- 467 Appendix 9D Is Superseded by the below  Volume 6 Sizewell Link Road Chapter 9 Terrestrial Historic Environment Appendix 9D: Evaluation Fieldwork Report  APP- Volume 6 Sizewell Link Road Chapter 9 Terrestrial Latest 27 May 2020  Latest 27 May 2020  Latest 27 May 2020  Latest 27 May 2020  Latest 24 June 2021  Latest 27 May 2020	3.7		· · · · · · · · · · · · · · · · · · ·	'	Latoot				
APP- 6.7 9A-9D 468 Appendices 9A-9D Appe				1	Latest	27 May 2020			
Note of Sizewell Link Road Chapter 8 Amenity and Recreation Figures 8.1 - 8.2  APP- 467 Volume 6 Sizewell Link Road Chapter 9 Terrestrial Historic Environment  1 Latest 27 May 2020  1 Latest 27 May 2020  Appendix 9D is superseded by the below  Volume 6 Sizewell Link Road Chapter 9 Terrestrial Historic Environment Appendix 9D: Evaluation Fieldwork Report  APP- Volume 6 Sizewell Link Road Chapter 9 Terrestrial 1 Latest 27 May 2020	6.7 8A								
Volume 6 Sizewell Link Road Chapter 9 Terrestrial Historic Environment  1 Latest 27 May 2020  2 Latest 24 June 2021  2 Latest 24 June 2021  2 Latest 27 May 2020				1	Latest	27 May 2020			
APP- 467 Volume 6 Sizewell Link Road Chapter 9 Terrestrial Historic Environment  1 Latest	5.7	<u>466</u>	Recreation Figures 8.1 - 8.2	1	Latest	27 May 2020			
APP- Appendix 9D Superseded by the below  Volume 6 Sizewell Link Road Chapter 9 Terrestrial Historic Environment Appendix 9D: Evaluation Fieldwork Report  APP- Volume 6 Sizewell Link Road Chapter 9 Terrestrial Latest  2 Latest 24 June 2021 Latest 27 May 2020	7			'	Latost	27 Way 2020			
.7 9A-9D	.1	<del>101</del>	THISTORIC ENVIRONMENT	1		27 May 2020			
APP- 468 Appendices 9A-9D  Volume 6 Sizewell Link Road Chapter 9 Terrestrial Historic Environment Appendix 9D: Evaluation Fieldwork Report  APP- Volume 6 Sizewell Link Road Chapter 9 Terrestrial 1 Latest 27 May 2020									
Volume 6 Sizewell Link Road Chapter 9 Terrestrial Historic Environment Appendix 9D: Evaluation Fieldwork Report  APP- Volume 6 Sizewell Link Road Chapter 9 Terrestrial  1 Latest 24 June 2021  Latest 27 May 2020					superseded				
Historic Environment Appendix 9D: Evaluation Fieldwork Report  APP- Volume 6 Sizewell Link Road Chapter 9 Terrestrial  Latest 27 May 2020	.7 9A-9D	<u>468</u>		2		24 June 2024			
APP- Volume 6 Sizewell Link Road Chapter 9 Terrestrial 1 Latest 27 May 2020			Historic Environment Appendix 9D: Evaluation	=	Latost	AT OUTIC ZUZ I			
	.7 9D (A)	APP-		1	Latest	27 May 2020			
	.7	469	Historic Environment Figures 9.1A - 9.4B	<u> </u>					
APP- 470 Volume 6 Sizewell Link Road Chapter 10 Soils and Agriculture 1 Latest 27 May 2020			Volume 6 Sizewell Link Road Chapter 10 Soils and	1	Latest	27 May 2020			

Building better energy together



## NOT PROTECTIVELY MARKED

		Master Document List - Submissions	Made to	the Planning In	spectorate			
Document No.	PINS Ref.	Document Title	Versio	Status	Submission Date	Changes to Plans (where applicable)		
	APP-	Appendix 10A Sizewell link road Agricultural Land	<b>n</b> 1	Latest	27 May 2020			
5.710A	471 APP-	Classification Report  Volume 6 Sizewell Link Road Chapter 10 Soils and	1	Latest Superseded by Volume 2 Chapter 6 Environment al Statement Addendum Figures 6.9.1	27 May 2020			
5.7	472	Agriculture Figures 10.1 - 10.5	1	to 6.9.5 Latest	27 May 2020			
6.7 6.711A-	APP- 473 APP-	Volume 6 Sizewell Link Road Chapter 11 Geology and Land Quality	1	Latest	27 May 2020			
11C 3.711A-	474 APP-	Appendices 11A - 11C Part 1 of 2	1	Latest	27 May 2020			
1C	<u>475</u>	Appendices 11A - 11C Part 2 of 2	1	Latest	27 May 2020			
5.7	<u>APP-</u> <u>476</u>	Volume 6 Sizewell Link Road Chapter 12 Groundwater and Surface Water	·		·			
6.7	<u>APP-</u> <u>477</u>	Volume 6 Sizewell Link Road Chapter 12 Groundwater and Surface Water Figure 12.1	1	Latest	27 May 2020			
8.8	<u>APP-</u> 478	Volume 7 Yoxford Roundabout and Other Highway Improvements Chapter 1 Introduction	1	Latest	27 May 2020			
5.8	<u>APP-</u> 479	Volume 7 Yoxford Roundabout and Other Highway Improvements Chapter 1 Introduction Figures 1.1 - 1.13	1	Latest	27 May 2020			
6.8	<u>APP-</u> 480	Volume 7 Yoxford Roundabout and Other Highway Improvements Chapter 2 Description of Yoxford Roundabout and Other Highway Improvements	1	Latest	27 May 2020			
6.82A-2B	APP- 481	Appendices 2A - 2B	1	Latest	27 May 2020			
6.8	<u>APP-</u> 482	Volume 7 Yoxford Roundabout and Other Highway Improvements Chapter 2 Description of Yoxford Roundabout and Other Highway Improvements Figures 2.1 - 2.7	1	Latest – Figure 2.1 superseded	27 May 2020			
5.14(A)	REP 2-039	Volume 7 Yoxford Roundabout and Other Highway Improvements Chapter 2 Description of Yoxford Roundabout and Other Highway Improvements Figure 2.1 – 2.7	2	Latest	2 June 2021			
5.8	<u>APP-</u> 483	Volume 7 Yoxford Roundabout and Other Highway Improvements Chapter 3 Alternatives and Design Evolution	1	Latest	27 May 2020			
5.8	<u>APP-</u> 484	Volume 7 Yoxford Roundabout and Other Highway Improvements Chapter 4 Noise and Vibration	1	Latest	27 May 2020			
6.84A-4B	APP- 485	Appendices 4A - 4B	1	Latest	27 May 2020			
6.8	APP- 486	Volume 7 Yoxford Roundabout and Other Highway Improvements Chapter 4 Noise and Vibration Figures 4.1 - 4.2	1	Latest	27 May 2020			
5.8	<u>APP-</u> 487	Volume 7 Yoxford Roundabout and Other Highway Improvements Chapter 5 Air Quality	1	Latest	27 May 2020			
6.85A	<u>APP-</u> 488	Appendix 5A Dust Risk Assessment for Yoxford Roundabout	1	Latest	27 May 2020			
6.8	<u>APP-</u> 489	Volume 7 Yoxford Roundabout and Other Highway	1	Latest	27 May 2020			
	APP-	Volume 7 Yoxford Roundabout and Other Highway	1	Latest	27 May 2020			
6.8 6.86A-6B	490 APP- 491	Improvements Chapter 6 Landscape and Visual  Appendices 6A - 6B	1	Latest	27 May 2020			
3.8	<u>APP-</u> 492	Volume 7 Yoxford Roundabout and Other Highway Improvements Chapter 6 Landscape and Visual Figures 6.1 - 6.8	1	Latest	27 May 2020			
5.8	APP- 493	Volume 7 Yoxford Roundabout and Other Highway Improvements Chapter 6 Landscape and Visual Figures 6.9 - 6.12	1	Latest	27 May 2020			
6.8	<u>APP-</u> 494	Volume 7 Yoxford Roundabout and Other Highway Improvements Chapter 7 Terrestrial Ecology and Ornithology	1	Latest	27 May 2020			



## NOT PROTECTIVELY MARKED

		Master Document List - Submissions	Made to	the Planning Ir	spectorate	
Document	PINS		Versio		Submission	Changes to Plans (where applicable)
No.	Ref.	Document Title	n	Status	Date	applicable)
			1	Latest Annex	27 May 2020	
				7A.4 superseded		
				by		
				Biodiversity		
				Net Gain Report –		
				Yoxford		
				roundabout		
6.87A	<u>APP-</u> 495	Appendix 7A Ecological Papeline and Method Statement		(Doc Ref. 9.6)		
0.07A	495	Appendix 7A Ecological Baseline and Method Statement  Volume 7 Yoxford Roundabout and Other Highway	1	Latest	27 May 2020	
		Improvements Chapter 7 Terrestrial Ecology and				
6.0	<u>APP-</u>	Ornithology Appendix 7A Ecological Baseline and				
6.8	<u>496</u>	Method Statement Annex 7A1: Figures 7.1 - 7.5	1	Latest	27 May 2020	
0.0	APP-	Volume 7 Yoxford Roundabout and Other Highway	'	Latest	27 Way 2020	
6.8	<u>497</u>	Improvements Chapter 8 Amenity and Recreation  Volume 7 Yoxford Roundabout and Other Highway	1	Latest	27 May 2020	
	APP-	Improvements Chapter 8 Amenity and Recreation Figure	'	Latest	27 Way 2020	
6.8	498	8.1				
		Volume 7 Voyford Poundahout and Other Highway	1	Latest	27 May 2020	
	APP-	Volume 7 Yoxford Roundabout and Other Highway Improvements Chapter 9 Terrestrial Historic				
6.8	499	Environment				
0.004.05	APP-	A	1	Latest	27 May 2020	
6.89A-9D	<u>500</u>	Appendices 9A - 9D  Volume 7 Yoxford Roundabout and Other Highway	1	Latest	27 May 2020	
	APP-	Improvements Chapter 9 Terrestrial Historic	<b>'</b>	Latest	27 Way 2020	
6.8	<u>501</u>	Environment Figures 9.1 - 9.4				
			1	Latest	27 May 2020	
	APP-	Volume 7 Yoxford Roundabout and Other Highways				
6.8	<u>502</u>	Improvements Chapter 10 Soils and Agriculture				
	APP-		1	Latest	27 May 2020	
6.810A	<u>503</u>	Appendix 10A Agricultural Land Classification Report				
	APP-	Volume 7 Yoxford Roundabout and Other Highway Improvements Chapter 10 Soils and Agriculture Figures	1	Latest	27 May 2020	
6.8	504	10.1 - 10.5				
			1	Latest	27 May 2020	
	APP-	Volume 7 Yoxford Roundabout and Other Highway				
6.8	505	Improvements Chapter 11 Geology and Land Quality				
6.8 11A-	APP-		1	Latest	27 May 2020	
11C	<u>506</u>	Appendices 11A - 11C	1	Latest	27 May 2020	
		Volume 7 Yoxford Roundabout and Other Highway	<b>'</b>	Latest	27 Way 2020	
	APP-	Improvements Chapter 12 Groundwater and Surface				
6.8	<u>507</u>	Water	1	Latest	27 May 2020	
		Volume 7 Yoxford Roundabout and Other Highway	'	Latest	27 Way 2020	
0.0	APP-	Improvements Chapter 12 Groundwater and Surface				
6.8	<u>508</u>	Water Figure 12.1	1	Latest	27 May 2020	
0.0	APP-	Volume 8 Freight Management Facility Chapter 1		24.000	2. Way 2020	
6.9	<u>509</u>	Introduction	1	Latest	27 May 2020	
6.0	<u>APP-</u>	Volume 8 Freight Management Facility Chapter 1				
6.9	<u>510</u>	Introduction Figures 1.1 - 1.2	1	Latest	27 May 2020	
6.0	APP-	Volume 8 Freight Management Facility Chapter 2				
6.9	511 APP-	Description of the Freight Management Facility	1	Latest	27 May 2020	
6.9 2A	512	Appendix 2A Proposed Development Drawings			2. Way 2020	
		Volume 8 Freight Management Facility Chapter 2	1	Latest	27 May 2020	
6.9	<u>APP-</u> 513	Description of the Freight Management Facility Figures 2.1 - 2.6				
0.0			1	Latest	27 May 2020	
6.9	<u>APP-</u> 514	Volume 8 Freight Management Facility Chapter 3 Alternatives and Design Evolution				
0.0			1	Latest	27 May 2020	
6.9	<u>APP-</u> 515	Volume 8 Freight Management Facility Chapter 4 Noise and Vibration				
0.8			1	Latest	27 May 2020	
6.9	<u>APP-</u> 516	Volume 8 Freight Management Facility Chapter 4 Noise and Vibration Figure 4.1				
0.8			1	Latest	27 May 2020	
6.0	<u>APP-</u>	Volume 8 Freight Management Facility Chapter 5 Air				
6.9	<u>517</u>	Quality		<u> </u>	<u> </u>	

Building better energy together



## NOT PROTECTIVELY MARKED

		Master Document List - Submissions				Changes to Plans (where
Document No.	PINS Ref.	Document Title	Versio n	Status	Submission Date	applicable)
6.9 5A	<u>APP-</u> <u>518</u>	Appendix 5A Dust Risk Assessment for the Freight Management Facility	1	Latest	27 May 2020	
6.9	<u>APP-</u> 519	Volume 8 Freight Management Facility Chapter 5 Air Quality Figure 5.1	1	Latest	27 May 2020	
6.9	<u>APP-</u> <u>520</u>	Volume 8 Freight Management Facility Chapter 6 Landscape and Visual	1	Latest	27 May 2020	
6.9 6A-6B	<u>APP-</u> 521	Appendices 6A - 6B	1	Latest	27 May 2020	
6.9	APP- 522	Volume 8 Freight Management Facility Chapter 6 Landscape and Visual Figures 6.1 - 6.10	1	Latest	27 May 2020	
6.9	<u>APP-</u> <u>523</u>	Volume 8 Freight Management Facility Chapter 7 Terrestrial Ecology and Ornithology	1	Latest	27 May 2020	
6.9 7A	<u>APP-</u> <u>524</u>	Appendix 7A Ecological Baseline and Method Statements	1	Latest	27 May 2020	
3.9	<u>APP-</u> 525	Volume 8 Freight Management Facility Chapter 7 Terrestrial Ecology and Ornithology Appendix 7A Ecological Baseline and Method Statement Annex 7A.1: Figures 7.1 - 7.5	1	Latest	27 May 2020	
5.9	APP- 526	Volume 8 Freight Management Facility Chapter 8 Amenity and Recreation	1	Latest	27 May 2020	
6.9	APP- 527	Volume 8 Freight Management Facility Chapter 8 Amenity and Recreation Figure 8.1	1	Latest	27 May 2020	
6.9	APP- 528	Volume 8 Freight Management Facility Chapter 9 Terrestrial Historic Environment	1	Latest	27 May 2020	
6.9 9A-9C	<u>APP-</u> 529	Appendices 9A - 9C	1	Latest	27 May 2020	
6.9	<u>APP-</u> <u>530</u>	Volume 8 Freight Management Facility Chapter 9 Terrestrial Historic Environment Figures 9.1 - 9.3	1	Latest	27 May 2020	
6.9	<u>APP-</u> 531	Volume 8 Freight Management Facility Chapter 10 Soils and Agriculture	1	Latest	27 May 2020	
6.910A	<u>APP-</u> 532	Appendix 10A Agricultural Land Classification	1	Latest	27 May 2020	
6.9	APP- 533	Volume 8 Freight Management Facility Chapter 9 Terrestrial Historic Environment Figures 9.1 - 9.3	1	Latest	27 May 2020	
6.9	APP- 534	Volume 8 Freight Management Facility Chapter 11 Geology and Land Quality	1	Latest	27 May 2020	
6.911A- 11C	<u>APP-</u> 535	Appendices 11A - 11C	1	Latest	27 May 2020	
6.9	APP- 536	Volume 8 Freight Management Facility Chapter 12 Groundwater and Surface Water	1	Latest	27 May 2020	
5.9	APP- 537	Volume 8 Freight Management Facility Chapter 12 Groundwater and Surface Water Figure 12.1	1	Latest	27 May 2020	
6.10	APP- 538	Volume 9 Rail Chapter 1 Introduction	1	Latest	27 May 2020	
6.10 1A	APP- 539	Appendix 1A Sizewell Branch Track Condition Report	1	Latest	27 May 2020	
6.10	<u>APP-</u> 540	Volume 9 Rail Chapter 1 Introduction Figures 1.1 - 1.3	1	Latest	27 May 2020	
6.10	<u>APP-</u> 541	Volume 9 Rail Chapter 2 Description of Rail	1	Latest Superseded by Volume 3 Chapter 3 Environment al Statement Addendum Description of Development Appendix 9.2.A	27 May 2020	
	APP-		1	Latest	27 May 2020	
6.10 2A 6.10	<u>APP-</u> 543	Appendix 2A Rail Proposed Development Drawings  Volume 9 Rail Chapter 2 Description of Rail Figures 2.1  - 2.11	1	Latest	27 May 2020	
6.10	APP- 544	Volume 9 Rail Chapter 3 Alternatives and Design Evolution	1	Latest	27 May 2020	

Building better energy together



## NOT PROTECTIVELY MARKED

		Master Document List - Submissions	Made to the Planning Inspectorate  Changes to Plans (where				
Document	PINS		Versio		Submission	applicable)	
lo.	Ref. APP-	Document Title	<b>n</b> 1	Status Latest	27 May 2020		
.10	<u>545</u>	Volume 9 Rail Chapter 4 Noise and Vibration			,		
.10 4A-4B	<u>APP-</u> 546	Appendices 4A - 4B	1	Latest	27 May 2020		
40	APP-	Volume 9 Rail Chapter 4 Noise and Vibration Figures	1	Latest	27 May 2020		
.10	547 APP-	4.1 - 4.4	1	Latest	27 May 2020		
.10	548 APP-	Volume 9 Rail Chapter 5 Air Quality	1	Latest	27 May 2020		
.10 5A-5B	549	Appendices 5A - 5B	•		,		
.10	<u>APP-</u> 550	Volume 9 Rail Chapter 5 Air Quality Figures 5.1 - 5.2	1	Latest	27 May 2020		
	APP-		1	Latest	27 May 2020		
.10	551 APP-	Volume 9 Rail Chapter 6 Landscape and Visual	1	Latest	27 May 2020		
.10 6A-6B	<u>552</u>	Appendices 6A - 6B	4		·		
.10	<u>APP-</u> 553	Volume 9 Rail Chapter 6 Landscape and Visual Figures 6.1 - 6.11	1	Latest	27 May 2020		
	APP-	Volume 9 Rail Chapter 6 Landscape and Visual Figures	1	Latest	27 May 2020		
.10	<u>554</u>	6.12 - 6.17	1	Latest	27 May 2020		
.10	<u>APP-</u> 555	Volume 9 Rail Chapter 7 Terrestrial Ecology and Ornithology					
	APP-	Appendix 7A Ecological Baseline and Method	1	Latest	27 May 2020		
.10 7A	<u>556</u>	Statements	1	l ot-st	07 Mari 0000		
	APP-	Volume 9 Rail Chapter 7 Terrestrial Ecology and Ornithology Appendix 7A Ecological Baseline and	1	Latest	27 May 2020		
5.10	557 APP-	Method Statement Annex 7A:1 Figures 7.1 - 7.16	1	Latest	27 May 2020		
.10	<u>558</u>	Volume 9 Rail Chapter 8 Amenity and Recreation	1	Latest	,		
.10	<u>APP-</u> 559	Volume 9 Rail Chapter 8 Amenity and Recreation Figures 8.1 - 8.2	1	Latest	27 May 2020		
.10	APP-	Volume 9 Rail Chapter 9 Terrestrial Historic	1	Latest	27 May 2020		
.10	<u>560</u>	Environment					
.10 9A-9D	<u>APP-</u> 561	Appendices 9A - 9D	1	Latest	27 May 2020		
	APP-	Volume 9 Rail Chapter 9 Terrestrial Historic	1	Latest	27 May 2020		
.10	562 APP-	Environment Figures 9.1 - 9.4	1	Latest	27 May 2020		
.10	<u>563</u>	Volume 9 Rail Chapter 10 Soils and Agriculture	1	Latest	27 May 2020		
.10 10A	<u>APP-</u> 564	Appendix 10A Green Rail Route: Agricultural Land Classification	'	Latest	27 Way 2020		
.10 10A	APP-	Volume 9 Rail Chapter 10 Soils and Agriculture Figures	1	Latest	27 May 2020		
.10	<u>565</u>	10.1 - 10.5					
	APP-		1	Latest	27 May 2020		
.10 .10 11A-	566 APP-	Volume 9 Rail Chapter 11 Geology and Land Quality	1	Latest	27 May 2020		
1C	<u>567</u>	Appendices 11A - 11C Part 1 of 3	·				
.10 11A- 1C	<u>APP-</u> 568	Appendices 11A - 11C Part 2 of 3	1	Latest	27 May 2020		
.10 11A-	APP-		1	Latest	27 May 2020		
1C	<u>569</u>	Appendices 11A - 11C Part 3 of 3	1	Latest	27 May 2020		
.10	<u>APP-</u> 570	Volume 9 Rail Chapter 12 Groundwater and Surface Water					
	APP-	Volume 9 Rail Chapter 12 Groundwater and Surface	1	Latest	27 May 2020		
.10	<u>571</u>	Water Figure 12.1	4	1 -44	07.140000		
			1	Latest	27 May 2020		
.11	<u>APP-</u> 572	Volume 10 Project-wide, Cumulative and Transboundary Effects Chapter 1 Introduction and Methodology					
	APP-	·	1	Latest	27 May 2020		
.11 1A-1B	<u>573</u>	Appendices 1A - 1B  Volume 10 Project-wide, Cumulative and Transboundary	1	Latest	27 May 2020		
4.4	APP-	Effects Chapter 1 Introduction and Methodology Figures			a, 2020		
.11	<u>574</u>	1.1 - 1.2	1	Latest	27 May 2020		
	ADD	Volume 10 Project wide. Cumulative and Transhaur days			, _0_0		
.11	<u>APP-</u> <u>575</u>	Volume 10 Project-wide, Cumulative and Transboundary Effects Chapter 2 Inter-relationship effects					
		Appendix 2A Interrelationship effects on human and	1		27 May 2020		

Building **better energy** together



## NOT PROTECTIVELY MARKED

	Master Document List - Submissions Made to the Planning Inspectorate								
Document	PINS		Versio		Submission	Changes to Plans (where applicable)			
No.	Ref.	Document Title	n	Status	Date				
	AS-	Volume 10 Project-Wide, Cumulative and Transboundary Effects - Chapter 2 Inter-relationship	2						
6.11 2A-2B	<u>016</u>	Effects Appendices 2A - 2B		Latest	16 November	2020			
			1	Latest	27 May 2020				
6.11	<u>APP-</u> 577	Volume 10 Project-wide, Cumulative and Transboundary Effects Chapter 3 Assessment of Project-wide Effects							
0.11	<u> </u>	Effects Chapter 3 Assessment of Froject-wide Effects	1	Latest	27 May 2020				
	ADD	Volume 10 Project-wide, Cumulative and Transboundary							
6.11	<u>APP-</u> 578	Effects Chapter 4 Assessment of Cumulative Effects with Other Plans, Projects and Programmes							
J. 1 1	APP-	with other rights, riogests and riogrammes	1	Latest	27 May 2020				
6.11 4A-4C	<u>579</u>	Appendices 4A - 4C							
			1	Latest	27 May 2020				
	APP-	Volume 10 Project-wide, Cumulative and Transboundary							
3.11	<u>580</u>	Effects Chapter 5 Transboundary Effects	4		07.14				
	APP-	Appendix 5A: Long Form Transboundary Screening	1	Latest	27 May 2020				
6.11 5A	<u>581</u>	Matrix	1	1 -44	07.140000				
	APP-	Volume 10 Project-wide, Cumulative and Transboundary	1	Latest	27 May 2020				
6.11	582	Effects Chapter 5 Transboundary Effects Figure 5.1	4	Latint	40.1	0000			
6.12	<u>AS-</u> 020	Reports Referenced in the Environmental Statement	1	Latest	16 November	2020			
<del>-</del>			1	Latest	16 November	2020			
6.13	<u>AS-</u> 021	Additional Ecology Baseline Survey Reports (November 2020): Part 1 of 2							
0.10	AS-	Additional Ecology Baseline Survey Reports (November	1	Latest	16 November	2020			
6.13	022	2020): Part 2 of 2							
	AS-	·	1	Latest	08 December	2020			
6.13A	036	Additional Ecology Baseline Survey Reports Part 1 of 2							
	AS-		1	Latest	08 December	2020			
16.13A	037	Additional Ecology Baseline Survey Reports Part 2 of 2							
6.14	AS-	Environmental Statement Addendum: Non-Technical	1	Latest	12 January 20	21			
	<u>179</u>	Summary							
6.14	AS-	Volume 1 Environmental Statement Addendum Chapter	1	Latest	12 January 20	21			
	<u>180</u>	1 Introduction and Scope							
6.14	<u>AS-</u>	Volume 1 Environmental Statement Addendum Chapter	1	Latest	12 January 20	21			
	<u>181</u>	2 Main Development Site							
6.14	<u>AS-</u> 182	Volume 1 Environmental Statement Addendum Chapter 3 Northern Park and Ride	1	Latest	12 January 20	21			
6.14	<u>AS-</u>	Volume 1 Environmental Statement Addendum Chapter	1	Latest	12 January 20	21			
	<u>183</u>	4 Southern Park and Ride							
6.14	<u>AS-</u> 184	Volume 1 Environmental Statement Addendum Chapter	1	Latest	12 January 20	21			
		5 Two Village Bypass	ļ.,						
6.14	<u>AS-</u> 185	Volume 1 Environmental Statement Addendum Chapter 6 Sizewell Link Road	1	Latest	12 January 20	21			
			<u> </u>		10:				
6.14	<u>AS-</u> 186	Volume 1 Environmental Statement Addendum Chapter 7 Yoxford and Other Highway Improvements	1	Latest	12 January 20	21			
0.44		<b>,</b> ,		1	10.1	0.4			
6.14	<u>AS-</u> 187	Volume 1 Environmental Statement Addendum Chapter 8 Freight Management Facility	1	Latest	12 January 20	21			
0.44		,			10.1	0.4			
6.14	<u>AS-</u> 188	Volume 1 Environmental Statement Addendum Chapter 9 Rail	1	Latest	12 January 20	21			
2.4.4			1	1.044	40 1	.04			
6.14	<u>AS-</u> 189	Volume 1 Environmental Statement Addendum Chapter 10 Inter-relationships, Project-wide, Cumulative and	1	Latest	12 January 20	Z1			
		Transboundary Effects							
6.14	<u>AS-</u>	Volume 2 Environmental Statement Addendum Chapter	1	Latest	12 January 20	21			
	<u>194</u>	1 Introduction and Scope Figures							
6.14	AS-	Volume 2 Environmental Statement Addendum Chapter	1	Latest –	12 January 20	21			
	<u>190</u>	2 Main Development Site Figures Part 1 of 4		Figure 2.2.2 superseded					
6.14(A)	REP	Updated Main Development Site Environmental	2	Latest	2 June 2021				
` /	2-038	Statement and Environmental Statement Addendum							
2 1 /	10	Figures Volume 2 Environmental Statement Addendum Chanter	1	Lotoot	12 lanuari 00	21			
6.14	<u>AS-</u> 191	Volume 2 Environmental Statement Addendum Chapter 2 Main Development Site Figures Part 2 of 4	1	Latest	12 January 20	/ <b>Z</b> I			
J	<u>191</u>	2 Main Development Site Figures Part 2 of 4			January 20				



## NOT PROTECTIVELY MARKED

		Master Document List - Submissions	Made to	the Planning Ir	spectorate	
Document No.	PINS Ref.	Document Title	Versio n	Status	Submission Date	Changes to Plans (where applicable)
6.14	AS- 192	Volume 2 Environmental Statement Addendum Chapter 2 Main Development Site Figures Part 3 of 4	1	Latest	12 January 20	21
6.14	AS- 193	Volume 2 Environmental Statement Addendum Chapter 2 Main Development Site Figures Part 4 of 4	1	Latest _ Figure 2.18.1 superseded by Figure 17.3 in Responses to the ExA's First Written Questions Volume 2 Figures	12 January 20	
6.14	<u>AS-</u> <u>291</u>	Volume 2 Environmental Statement Addendum Chapter 2 Main Development Site Beach Landing Facility Visualisations	1	Latest	04 February 2	
6.14	<u>AS-</u> 195	Volume 2 Environmental Statement Addendum Chapter 3 Northern Park and Ride Figures	1	Latest	12 January 20	21
6.14	<u>AS-</u> 196	Volume 2 Environmental Statement Addendum Chapter 4 Southern Park and Ride Figures	1	Latest	12 January 20	21
6.14	<u>AS-</u> <u>197</u>	Volume 2 Environmental Statement Addendum Chapter 5 Two Village Bypass Figures	1	Latest	12 January 20	21
6.14	<u>AS-</u> 198	Volume 2 Environmental Statement Addendum Chapter 6 Sizewell Link Road Figures	1	Latest	12 January 20	21
6.14	<u>AS-</u> 199	Volume 2 Environmental Statement Addendum Chapter 7 Yoxford and Other Highway Improvements Figures	1	Latest	12 January 20	21
6.14	AS- 200	Volume 2 Environmental Statement Addendum Chapter 10 Inter-relationships, Project-wide, Cumulative and Transboundary Effects Figures	1	Latest	12 January 20	21
6.14	<u>AS-</u> 202	Volume 3 Chapter 2 Environmental Statement Addendum Description of Development Appendices 2.2.A – 2.2.D	1	Latest — Appendices 2.2.A and 2.2.B superseded by 6.14(A)  Appendix 2.2.C superseded by 6.3(A)	12 January 20	21
6.14(A)	REP 2-036	Volume 3 Chapter 2 Environmental Statement Addendum Description of Development Appendices 2.2.A – 2.2.B₽	2	Latest	02 June 2021	
6.14	<u>AS-</u> 203	Volume 3 Chapter 2 Environmental Statement Addendum Transport Appendices 2.5.A-E	1	Latest	12 January 20	21
6.14	<u>AS-</u> 204	Volume 3 Chapter 2 Environmental Statement Addendum Noise and Vibration Appendices 2.6.A-2.6.C	1	Latest	12 January 20	21
6.14	<u>AS-</u> 205	Volume 3 Chapter 2 Environmental Statement Addendum Air Quality Appendices 2.7.A	1	Latest	12 January 20	21
6.14	AS- 206	Volume 3 Chapter 2 Environmental Statement Addendum Landscape and Visual Appendices 2.8.A	1	Latest	12 January 20	21
6.14	AS- 208	Volume 3 Chapter 2 Environmental Statement Addendum Terrestrial Ecology and Ornithology Appendices 2.9.A-2.9.D Part 1 of 2	1	Latest	12 January 20	21
6.14	AS- 209	Volume 3 Chapter 2 Environmental Statement Addendum Terrestrial Ecology and Ornithology Appendices 2.9.A-2.9.D Part 2 of 2	1	Latest	12 January 20	21
6.14	<u>AS-</u> 207	Volume 3 Chapter 2 Environmental Statement Addendum Terrestrial Ecology and Ornithology	1	Latest	12 January 20	21
6.14	<u>AS-</u> 210	Appendices 2.9.A1 Confidential  Volume 3 Chapter 2 Chapter 2 Environmental Statement Addendum Terrestrial Historic Environment Appendices 2.11.A-2.11.B	1	Latest_ Appendix 2.11A is superseded by 6.14 2.11(A)	12 January 20	21
6.14 2.11A (A)	Ξ	Environmental Statement Addendum Volume 3: Environmental Statement Addendum Appendices Chapter 2 Main Development Site Appendixees 2.11.A: Overarching Archaeological Written Scheme of Investigation - Revision 2.0	2	<u>Latest</u>	24 June 2021	

Building better energy together



## NOT PROTECTIVELY MARKED

	T	Master Document List - Submissions	Made to	the Planning			
Document	PINS	December 701	Versio	01-1	Submission	Changes to Plans (where applicable)	
<b>No.</b> 6.14	Ref.	Document Title Volume 3 Chapter 2 Environmental Statement	<b>n</b>	Status Latest	Date 12 January 20	<u> </u> 21	
). 14	<u>211</u>	Addendum Geology and Land Quality Appendices 2.13.A Parts 1- 25	'	Latest	12 January 20	21	
5.14	<u>AS-</u> <u>212</u>	Volume 3 Chapter 2 Environmental Statement Addendum Geology and Land Quality Appendices 2.13.A Parts 2- 25	1	Latest	12 January 20	21	
5.14	<u>AS-</u> <u>213</u>	Volume 3 Chapter 2 Environmental Statement Addendum Geology and Land Quality Appendices	1	Latest	12 January 20	21	
5.14	<u>AS-</u> 214	2.13.A Parts 3- 25  Volume 3 Chapter 2 Environmental Statement Addendum Geology and Land Quality Appendices 2.13.A Parts 4- 25	1	Latest	12 January 20	21	
5.14	AS- 215	Volume 3 Chapter 2 Environmental Statement Addendum Geology and Land Quality Appendices 2.13.A Parts 5- 25	1	Latest	12 January 20	21	
5.14	<u>AS-</u> 216	Volume 3 Chapter 2 Environmental Statement Addendum Geology and Land Quality Appendices 2.13.A Parts 6- 25	1	Latest	12 January 20	21	
5.14	AS- 217	Volume 3 Chapter 2 Environmental Statement Addendum Geology and Land Quality Appendices 2.13.A Parts 7- 25	1	Latest	12 January 20	21	
5.14	AS- 218	Volume 3 Chapter 2 Environmental Statement Addendum Geology and Land Quality Appendices 2.13.A Parts 8- 25	1	Latest	12 January 20	21	
5.14	<u>AS-</u> 219	Volume 3 Chapter 2 Environmental Statement Addendum Geology and Land Quality Appendices 2.13.A Parts 9- 25	1	Latest	12 January 20	21	
6.14	<u>AS-</u> 220	Volume 3 Chapter 2 Environmental Statement Addendum Geology and Land Quality Appendices 2.13.A Parts 10- 25	1	Latest	12 January 20	21	
5.14	AS- 221	Volume 3 Chapter 2 Environmental Statement Addendum Geology and Land Quality Appendices 2.13.A Parts 11- 25	1	Latest	12 January 20	21	
5.14	AS- 222	Volume 3 Chapter 2 Environmental Statement Addendum Geology and Land Quality Appendices 2.13.A Parts 12- 25	1	Latest	12 January 20	21	
5.14	AS- 223	Volume 3 Chapter 2 Environmental Statement Addendum Geology and Land Quality Appendices 2.13.A Parts 13- 25	1	Latest	12 January 20	21	
5.14	<u>AS-</u> <u>224</u>	Volume 3 Chapter 2 Environmental Statement Addendum Geology and Land Quality Appendices 2.13.A Parts 14- 25	1	Latest	12 January 20	21	
5.14	<u>AS-</u> <u>225</u>	Volume 3 Chapter 2 Environmental Statement Addendum Geology and Land Quality Appendices 2.13.A Parts 15- 25	1	Latest	12 January 20	21	
5.14	<u>AS-</u> <u>226</u>	Volume 3 Chapter 2 Environmental Statement Addendum Geology and Land Quality Appendices 2.13.A Parts 16- 25	1	Latest	12 January 20	21	
5.14	<u>AS-</u> <u>227</u>	Volume 3 Chapter 2 Environmental Statement Addendum Geology and Land Quality Appendices 2.13.A Parts 17- 25	1	Latest	12 January 20	21	
5.14	AS- 228	Volume 3 Chapter 2 Environmental Statement Addendum Geology and Land Quality Appendices 2.13.A Parts 18- 25	1	Latest	12 January 20	21	
5.14	<u>AS-</u> 229	Volume 3 Chapter 2 Environmental Statement Addendum Geology and Land Quality Appendices 2.13.A Parts 19- 25	1	Latest	12 January 20	21	
5.14	AS- 230	Volume 3 Chapter 2 Environmental Statement Addendum Geology and Land Quality Appendices 2.13.A Parts 20- 25	1	Latest	12 January 20	21	
5.14	<u>AS-</u> <u>231</u>	Volume 3 Chapter 2 Environmental Statement Addendum Geology and Land Quality Appendices 2.13.A Parts 21- 25	1	Latest	12 January 20	21	
5.14	AS- 232	Volume 3 Chapter 2 Environmental Statement Addendum Geology and Land Quality Appendices 2.13.A Parts 22- 25	1	Latest	12 January 20	21	
.14	<u>AS-</u> 233	Volume 3 Chapter 2 Environmental Statement Addendum Geology and Land Quality Appendices 2.13.A Parts 23- 25	1	Latest	12 January 20	21	
5.14	AS- 234	Volume 3 Chapter 2 Environmental Statement Addendum Geology and Land Quality Appendices 2.13.A Parts 24- 25	1	Latest	12 January 20	21	
5.14	AS- 235	Volume 3 Chapter 2 Environmental Statement Addendum Geology and Land Quality Appendices 2.13.A Parts 25- 25	1	Latest	12 January 20	21	
5.14	<u>AS-</u> <u>236</u>	Volume 3 Chapter 2 Environmental Statement Addendum Groundwater and Surface Water Appendices 2.14.A	1	Latest	12 January 20	21	

Building better energy together



## NOT PROTECTIVELY MARKED

					Inspectorate Changes to Plans (where		
Document No.	PINS Ref.	Document Title	Versio n	Status	Submission Date	applicable)	
6.14	AS- 237	Volume 3 Chapter 2 Environmental Statement Addendum Coastal Geomorphology and Hydrodynamics Appendix 2.15.A	1	Latest	12 January 20	21	
6.14	<u>AS-</u> 238	Volume 3 Chapter 2 Environmental Statement Addendum Marine Ecology and Fisheries Appendix 2.17.A	1	Latest	12 January 20	21	
6.14	<u>AS-</u> 239	Volume 3 Chapter 2 Environmental Statement Addendum Appendix Marine Navigation 2.19.A	1	Latest	12 January 20	21	
6.14	<u>AS-</u> <u>240</u>	Volume 3 Chapter 3 Environmental Statement Addendum Description of Development Appendix 3.2.A	1	Latest	12 January 20	21	
6.14	<u>AS-</u> 241	Volume 3 Chapter 3 Environmental Statement Addendum Air Quality Appendix 3.3.A	1	Latest	12 January 20	21	
6.14	<u>AS-</u> <u>242</u>	Volume 3 Chapter 4 Environmental Statement Addendum Description of Development Appendix 4.2.A	1	Latest	12 January 20		
6.14	<u>AS-</u> <u>243</u>	Volume 3 Chapter 4 Environmental Statement Addendum Air Quality Appendix 4.4.A	1	Latest	12 January 20		
6.14	AS- 244	Volume 3 Chapter 5 Environmental Statement Addendum Description of Development Appendix 5.2.A	1	Superseded	12 January 20	21	
6.14(A)	PDB- 003	Volume 3 Chapter 5 Environmental Statement Addendum Description of Development Appendix 5.2.A	1	Latest	7 April 2021		
6.14	AS- 245	Volume 3 Chapter 5 Environmental Statement Addendum Noise Appendices 5.3.A-5.3.C	1	Latest	12 January 20		
6.14	AS- 246	Volume 3 Chapter 5 Environmental Statement Addendum Air Quality Appendices 5.4.A-5.4.B	1	Latest	12 January 20		
6.14	<u>AS-</u> <u>247</u>	Volume 3 Chapter 5 Environmental Statement Addendum Terrestrial Historic Environment Appendix 5.8.A	1	Latest	12 January 20	21	
6.14	<u>AS-</u> <u>248</u>	Volume 3 Chapter 6 Environmental Statement Addendum Descriptions of Development 6.2.A-B	1	Latest	12 January 20	21	
6.14	<u>AS-</u> <u>249</u>	Volume 3 Chapter 6 Environmental Statement Addendum Noise Appendices 6.3.A-6.3.C	1	Latest	12 January 20	21	
6.14	<u>AS-</u> <u>250</u>	Volume 3 Chapter 6 Environmental Statement Addendum Air Quality Appendices 6.4.A-6.4.B	1	Latest	12 January 20	21	
6.14	<u>AS-</u> <u>251</u>	Volume 3 Chapter 7 Environmental Statement Addendum Noise Appendices 7.3.A – 7.3.C	1	Latest	12 January 20		
6.14	<u>AS-</u> 252	Volume 3 Chapter 7 Environmental Statement Addendum Air Quality Appendices 7.4.A-7.4.B	1	Latest	12 January 20		
6.14	<u>AS-</u> 253	Volume 3 Chapter 7 Environmental Statement Addendum Terrestrial Historic Environment Appendix 7.5.A	1	Latest	12 January 20	21	
6.14	AS- 254	Volume 3 Chapter 8 Environmental Statement Addendum Air Quality Appendix 8.2.A	1	Latest	12 January 20	21	
6.14	<u>AS-</u> 255	Volume 3 Chapter 8 Environmental Statement Addendum Terrestrial Historic Environment Appendix 8.3.A	1	Latest	12 January 20	21	
6.14	<u>AS-</u> <u>256</u>	Volume 3 Chapter 9 Environmental Statement Addendum Description of Development Appendix 9.2.A	1	Latest	12 January 20	21	
6.14	<u>AS-</u> <u>257</u>	Volume 3 Chapter 9 Environmental Statement Addendum Noise Appendices 9.3.A-9.3.E Part 1 of 2	1	Latest	12 January 20	21	
6.14	AS- 258	Volume 3 Chapter 9 Environmental Statement Addendum Noise Appendices 9.3.A-9.3.E Part 2 of 2	1	Latest	12 January 20	21	
6.14	AS- 292	Volume 3 Chapter 9 Environmental Statement Addendum Air Quality Appendices 9.4.A-9.4.B	1	Latest	04 February 20	021	
5.14	<u>AS-</u> 259	Volume 3 Chapter 9 Environmental Statement Addendum Ecology Appendix 9.5.A	1	Latest	12 January 20	21	
6.14	<u>AS-</u> <u>260</u>	Volume 3 Chapter 9 Environmental Statement Addendum Terrestrial Historic Environment Appendix 9.6.A	1	Latest	12 January 20	21	
6.14	<u>AS-</u> 201	Volume 3 Chapter 10 Inter-relationships, Project-wide, Cumulative and Transboundary Effects Appendices A-F	1	Latest	12 January 20	21	
6.15	PDA- 006	Illustrative View of the Proposed Change to the SSSI Crossing Western Viewpoint	1	Latest	10 March 2021	1	

Building better energy together



## NOT PROTECTIVELY MARKED

		Master Document List - Submissions	Made to	the Planning In	spectorate	
Document	PINS		Versio		Submission	Changes to Plans (where applicable)
No.	Ref.	Document Title	<b>n</b> 1	Status Latest	Date 27 May 2020	
7.1	583 APP-	Grid Connection Statement	1	Latest	27 May 2020	
7.2	<u>584</u>	Regulation 6 Additional Information	<u> </u>			
Book 8: Oth	APP-	Main Development Site Design and Access Statement	1	Latest	27 May 2020	
8.1	<u>585</u>	Part 1 of 3			·	
8.1	<u>APP-</u> <u>586</u>	Main Development Site Design and Access Statement Part 2 of 3	1	Latest	27 May 2020	
8.1	<u>APP-</u> 587	Main Development Site Design and Access Statement Part 3 of 3	1	Latest – Appendix A superseded	27 May 2020	
8.1Ad	<u>AS-</u> 261	Main Development Site Design and Access Statement Addendum	1	Latest	12 January 20	21
8.1Ad2	REP 1-005	Main Development Site Design and Access Statement Second Addendum	1	Superseded	12 May 2021	
8.1Ad2 (A)	REP 2-040	Main Development Site Design and Access Statement Second Addendum	2	Latest	2 June 2021	
8.2	<u>APP-</u> 588	Outline Landscape and Ecological Management Plan (oLEMP)	1	Superseded	27 May 2020	
8.2(A)	REP 1-010	Outline Landscape and Ecological Management Plan (oLEMP)	2	Latest	12 May 2021	
8.3	<u>APP-</u> 589	Associated Development Design Principles	1	Superseded	27 May 2020	
8.3 (A)	REP 2-041	Associated Development Design Principles	2	Latest	2 June 2021	
8.3 A	AS- 263	Associated Development Design Principles  Associated Development Design Principles: Appendix A:  Two Village Bypass Outline Landscape and Ecology  Management Plan	1	Latest	12 January 20	21
8.3 A	<u>AS-</u> 262	Associated Development Design Principles: Appendix A: Two Village Bypass Outline Landscape and Ecology Management Plan Figures	1	Latest	12 January 20	21
8.3 B	<u>AS-</u> 264	Associated Development Design Principles: Appendix B: Sizewell Link Road Outline Landscape and Ecology Management Plan	1	Latest	12 January 20	21
8.3 B	<u>AS-</u> 265	Associated Development Design Principles: Appendix B: Sizewell Link Road Outline Landscape and Ecology Management Plan Figures	1	Latest	12 January 20	21
	APP-		1	Latest	27 May 2020	
8.4A	590 APP- 591	Planning Statement  Appendix 8.4A Site Selection Report	1	Latest	27 May 2020	
8.4B	<u>APP-</u> 592	Appendix 8.4B Northern Park and Ride Planning Statement	1	Latest	27 May 2020	
8.4C	<u>APP-</u> 593	Appendix 8.4C Southern Park and Ride Planning Statement	1	Latest	27 May 2020	
8.4D	<u>APP-</u> 594	Appendix 8.4D Freight Management Facility Planning Statement	1	Latest	27 May 2020	
8.4E	APP- 595	Appendix 8.4E Two Village Bypass Planning Statement	1	Latest	27 May 2020	
8.4F	APP- 596	Appendix 8.4F Sizewell Link Road Planning Statement	1	Latest	27 May 2020	
8.4G	<u>APP-</u> <u>597</u>	Appendix 8.4G Yoxford Roundabout and Other Highway Improvements Planning Statement	1	Latest	27 May 2020	
8.4H	APP- 598	Appendix 8.4H Rail Planning Statement	1	Latest	27 May 2020	
8.41	<u>APP-</u> <u>599</u>	Appendix 8.4I Implementation Plan	1	Superseded	27 May 2020	
8.4I(A)	REP 2-044	Appendix 8.4I Implementation Plan	2	Latest	2 June 2021	
8.4J	<u>APP-</u> 600	Appendix 8.4J Section 106 Heads of Terms	1	Latest	27 May 2020	
8.4JAd	AS- 012	Planning Statement Appendix 8.4J Addendum Update on Section 106 Agreement	1	Latest	16 November 2	2020
8.4K	<u>APP-</u> 601	Appendix 8.4K Site Water Supply Strategy	1	Latest	27 May 2020	
8.4(L)	<u>AS-</u> 038	Planning Statement Appendix 8.4L HPC Section 106 Agreement Part 1 of 2	1	Latest	08 December 2	2020

Building better energy together



## NOT PROTECTIVELY MARKED

		Master Document List - Submissions	Made to	the Planning Ir	spectorate	
Document No.	PINS Ref.	Document Title	Versio n	Status	Submission Date	Changes to Plans (where applicable)
	AS-	Planning Statement Appendix 8.4L HPC Section 106	1			
8.4(L)	039 REP	Agreement Part 2 of 2	1	Latest	08 December	2020
8.4Ad	2-043 APP-	Planning Statement Addendum	1	Latest	2 June 2021	
8.5	602	Transport Assessment		Superseded	27 May 2020	
8.5(A)	<u>AS-</u> 017	Transport Assessment	2	Superseded	16 November	2020
8.5 2A-7B	APP- 603	Appendices 2A - 7B	1	Superseded	27 May 2020	
	APP-		1	Superseded	27 May 2020	
8.5 8A-9A 8.5 9B -	604 APP-	Appendices 8A - 9A	1	Superseded	27 May 2020	
10A	605 APP-	Appendices 9B - 10A	1	Superseded	27 May 2020	
8.5	606	Transport Assessment Figures 1.1-12.1	·	•		
8.5(A)Ad	<u>AS-</u> 266	Transport Assessment Addendum	1	Superseded	12 January 20	21
8.5(A)Ad 7A-10A	AS- 268	Transport Assessment Addendum Appendices 7A-10A Part 1 of 5	1	Superseded	12 January 20	21
8.5(A)Ad	AS-	Transport Assessment Addendum Appendices 7A-10A	1	Superseded	12 January 20	21
7A-10A 8.5(A)Ad	<u>269</u> AS-	Part 2 of 5 Transport Assessment Addendum Appendices 7A-10A	1	Superseded	12 January 20	
7A-10A	270	Part 3 of 5	1		,	
8.5(A)Ad 7A-10A	<u>AS-</u> 271	Transport Assessment Addendum Appendices 7A-10A Part 4 of 5	1	Superseded	12 January 20	
8.5(A)Ad 7A-10A	<u>AS-</u> 272	Transport Assessment Addendum Appendices 7A-10A Part 5 of 5	1	Superseded	12 January 20	21
	AS-	Transport Assessment Addendum Figures	1	Superseded	12 January 20	21
8.5(A)Ad	267 REP	Transport Assessment (Consolidated)	3	Latest	2 June 2021	
8.5(B) 8.5(B)	2-045 REP	Transport Assessment Appendices 2A-10B	2	Latest	2 June 2021	
8.5(B)	2-046 REP	(Consolidated) Part 1 of 6  Transport Assessment Appendices 2A-10B	2	Latest	2 June 2021	
	2-047	(Consolidated) Part 2 of 6				
8.5(B)	REP 2-048	Transport Assessment Appendices 2A-10B (Consolidated) Part 3 of 6	2	Latest	2 June 2021	
8.5(B)	REP 2-049	Transport Assessment Appendices 2A-10B (Consolidated) Part 4 of 6	2	Latest	2 June 2021	
8.5(B)	REP	Transport Assessment Appendices 2A-10B	2	Latest	2 June 2021	
8.5(B)	2-050 REP	(Consolidated) Part 5 of 6 Transport Assessment Appendices 2A-10B	2	Latest	2 June 2021	
8.5(B)	2-051 REP	(Consolidated) Part 6 of 6  Transport Assessment Figures (Consolidated)	2	Latest	2 June 2021	
	2-052	Transport / toossoment / igures (consolidated)				
8.6	<u>APP-</u> 607	Traffic Incident Management Plan (TIMP)	1	Superseded	27 May 2020	
8.6(A)	REP 2-053	Traffic Incident Management Plan (TIMP)	2	Latest	2 June 2021	
	APP-		1	Superseded	27 May 2020	
8.7	608 REP	Construction Traffic Management Plan (CTMP)	2	Latest	2 June 2021	
8.7(A)	2-054 APP-	Construction Traffic Management Plan (CTMP)	1	Superseded	27 May 2020	
8.8	609	Construction Worker Travel Plan (CWTP)	·		2 June 2021	
8.8(A)	REP 2-055	Construction Worker Travel Plan (CWTP)	2	Latest		
8.9	<u>APP-</u> 610	Economic Statement	1	Latest	27 May 2020	
	APP- 611		1	Latest	27 May 2020	
8.9 A-B	APP-	Appendices A-B	1	Latest	27 May 2020	
8.9	612 APP-	Economic Statement Figures 5.1 - 5.4	1	Latest	27 May 2020	
8.10	613 APP-	Accommodation Strategy	1	Latest	27 May 2020	
8.10	614	Accommodation Strategy Figures 2.1 - 5.1	•			
8.11	<u>APP-</u> 615	Code of Construction Practice (CoCP)	1	Superseded	27 May 2020	
	AS- 273		2	Superseded	12 January 20	21
8.11(A)	REP	Code of Construction Practice (CoCP)	3	Latest	2 June 2021	
8.11(B) 8.11(A)A	2-056 AS-	Code of Construction Practice (CoCP)  Freshwater Fish and Aquatic Invertebrates Mitigation	2	Latest	12 January 20	21
\(' \)' \	<u>275</u>	Strategy				



## NOT PROTECTIVELY MARKED

	Master Document List - Submissions Made to the Planning Inspectorate Changes to Plans (who						
Document No.	PINS Ref.	Document Title	Versio n	Status	Submission Date	Changes to Plans (where applicable)	
	APP-		1	Superseded	27 May 2020		
3.12	616 AS-	Mitigation Route Map	1	Superseded	12 January 20		
3.12Ad	276 REP	Mitigation Route Map Addendum	2	Superseded	12 May 2021		
3.12(A)	1-006	Mitigation Route Map (Consolidated)		· ·	,		
3.12 (B)	REP 2-058	Mitigation Route Map	3	Latest	2 June 2021		
3.13	<u>APP-</u> 617	Sustainability Statement	1	Latest	27 May 2020		
3.13Ad	AS- 019	Sustainability Statement Addendum	1	Latest	16 November	2020	
	APP-	Sustainability Statement Appendix A Sustainability	1	Latest	27 May 2020	2020	
3.13A	618	Performance of Associated Development	1	Latest	27 May 2020		
3.13	<u>APP-</u> 619	Water Framework Directive Executive Summary			j		
	APP-	Water Framework Directive Compliance Assessment	1	Latest	27 May 2020		
8.14	<u>620</u>	Report Part 1 of 4	1	Latest	27 May 2020		
3.14	<u>APP-</u> 621	Water Framework Directive Compliance Assessment Report Part 2 of 4			,		
	APP-	Water Framework Directive Compliance Assessment	1	Latest	27 May 2020		
8.14	622	Report Part 3 of 4	1	Latest	27 May 2020		
8.14	<u>APP-</u> 623	Water Framework Directive Compliance Assessment Report Part 4 of 4			,		
8.14 1A	<u>APP-</u> 624	Appendix 1A	1	Latest	27 May 2020		
	APP- 625		1	Latest	27 May 2020		
8.14 1B	APP-	Appendix 1B	1	Latest	27 May 2020		
3.14 2A-2C	<u>626</u>	Appendices 2A-2C	1	Latest	27 May 2020		
3.14 3A	<u>APP-</u> 627	Appendix 3A Extended Water Body Summary Reports			,		
8.14 3B-3H	<u>APP-</u> 628	Appendices 3B-3H	1	Latest	27 May 2020		
8.14	APP- 629	Water Framework Directive Compliance Assessment Report Part 2 Figures 2.1 to 2.32 - Part 1 of 3	1	Latest	27 May 2020		
8.14	APP-	Water Framework Directive Compliance Assessment	1	Latest	27 May 2020		
8.14	630 APP-	Report Part 2 Figures 2.1 to 2.32 - Part 2 of 3  Water Framework Directive Compliance Assessment	1	Latest	27 May 2020		
8.14	631 APP-	Report Part 2 Figures 2.1 to 2.32 - Part 3 of 3  Water Framework Directive Compliance Assessment	1	Latest	27 May 2020		
	632	Report Part 3 Figures 3.1 to 3.22 - Part 1 of 2	•		,		
3.14	<u>APP-</u> <u>633</u>	Water Framework Directive Compliance Assessment Report Part 3 Figures 3.1 to 3.22 - Part 2 of 2	1	Latest	27 May 2020		
8.14Ad	<u>AS-</u> 279	Water Framework Directive Compliance Assessment Report Addendum	1	Latest	12 January 20	21	
3.14Ad	AS- 277	Water Framework Directive Compliance Assessment Report Addendum Figures	1	Latest	12 January 20	21	
	AS-	Appendix A: 2019 Water Framework Directive	1	Latest	12 January 20	21	
8.14Ad A	278 APP-	Classification Data	1	Latest	27 May 2020		
3.15	634 APP-	Combined Heat and Power Feasibility Study	1	Latest	27 May 2020		
3.16	635 APP-	Community Safety Management Plan	1		27 May 2020		
8.16 1.A.1	636	Appendix 1.A.1 HPC Worker Code of Conduct	ļ ·	Latest	,		
8.17	<u>AS-</u> 040	Draft Section 106 Agreement	1	Superseded	08 December	2020	
3.17(A)	PDB- 004	Draft Section 106 Agreement	2	Superseded	7 April 2021		
	REP		3	Superseded	12 May 2021		
3.17(B)	1-007 REP	Draft Section 106 Agreement	4	Superseded	2 June 2021		
3.17(C)	<u>2-060</u>	Draft Deed of Obligation	<u>5</u>	Latest	24 June 2021		
8.17(D)	PDB-	Draft Deed of Obligation	1	Superseded	7 April 2021		
8.17 A	006 REP	Draft Section 106 Agreement Appendix A - Plans	2	Superseded	12 May 2021		
3.17 A (A)	1-008 REP	Draft Section 106 Agreement Appendix A - Plans	3	Superseded	2 June 2021		
8.17 A (B)	2-059	Draft Deed of Obligation Appendix A - Plans		·			
3.17 A (C)		Draft Deed of Obligation Appendix A - Plans	<u>4</u>	Latest	24 June 2021		

Building better energy together



## NOT PROTECTIVELY MARKED

Master Document List - Submissions Made to the Planning Inspectorate  Changes to Plans (where						
ocument	PINS		Versio		Submission	applicable)
<b>).</b>	Ref.	Document Title  Draft Section 106 Agreement Appendix B First	<b>n</b> 1	Status Latest	Date 7 April 2021	
17 B	007	Relocated Facilities Section 106 Agreement	4			
17 C	PDB- 008	Draft_Section_106_Agreement_Appendix C_Second Relocated Facilities Section 106 Agreement	1	Latest	7 April 2021	
	AS-		1	Latest	12 January 20	21
18	280 AS-	Freight Management Strategy  Part 1: Proposed Changes to the DCO Application –	1	Latest	12 January 20	21
19	281	January 2021			•	
20	PDB- 009	Draft Section 106 Agreement Explanatory Memorandum	1	Superseded	7 April 2021	
	REP		2	Latest	12 May 2021	
20(A)	1-011 REP	Draft Section 106 Agreement Explanatory Memorandum	3	Superseded	2 June 2021	
20(B)	2-062	Draft Deed of Obligation Explanatory Memorandum		·		
20(C)		<u>Draft Deed of Obligation Explanatory Memorandum</u>	4	<u>Latest</u>	24 June 2021	
ocedural	Deadling PDB-	B Modelling of the Temporary and Permanent Beach	1	Ī		
B-1	<u>010</u>	Landing Facility at Sizewell C	'	Latest	7 April 2021	
)B-2	PDB- 011	Environmental Statement Signmenting Decument	1	Supercoded	7 April 2021	
JD-2	REP	Environmental Statement Signposting Document	2	Superseded	7 April 2021	
DB-2 (A)	2-025	Environmental Statement Signposting Document Written summaries of SZC Co.'s oral submissions at	1	Latest	2 June 2021	
DB-3	PDB- 012	Preliminary Meeting Part 1	<u>L'</u>	Latest	7 April 2021	
DB-4	PDB-	Written submissions on matters raised orally at	1			
JB-4	013 PDB-	Preliminary Meeting Part 1	1	Latest	7 April 2021	
OB-5	014	Draft itinerary for the Accompanied Site Visit		Latest	7 April 2021	
ook 9: Exa	REP	n Documents	1	Latest	12 May 2021	
1	<u>1-013</u>	Relevant Representations Report	'			
2	REP 1-014	Written Summaries of SZC Co.'s oral submissions at	1	Latest	12 May 2021	
2	1-014	Preliminary Meeting Part 2  SZC Co.'s responses to the Examining Authority's	1	Latest	12 May 2021	
3	REP 1-015	further questions on the relationship between dDCO and				
<u> </u>	REP	the ES	1	Latest	12 May 2021	
4	<u>1-016</u>	Terrestrial Ecology Monitoring and Mitigation Plan	1	Latact	40 May 2004	
5	<u>REP</u> 1-017	Biodiversity Net Gain Report – Sizewell Link Road	1	Latest	12 May 2021	
<u> </u>	REP		1	Latest	12 May 2021	
6	1-018 REP	Biodiversity Net Gain Report – Two Village Bypass	1	Latest	12 May 2021	
7	<u>1-019</u>	Biodiversity Net Gain Report – Yoxford Roundabout	4	1 -44	40 Mari 2004	
8	<u>REP</u> 1-020	Wet Woodland Strategy	1	Latest	12 May 2021	
	REP		1	Latest	12 May 2021	
9	1-021 REP	Summary consultation documents for targeted noise Statement of Commonality of the Statements of	1	Superseded	2 June 2021	
10	2-064	Common Ground				
10(A)	_	Statement of Commonality of the Statements of Common Ground	<u>2</u>	<u>Latest</u>	24 June 2021	
	REP	Initial Statement of Common Ground - Anglian Water	1	Superseded	2 June 2021	
10.1	<u>2-065</u>	Services Limited	4	1 -44	0. 1	
10.2	<u>REP</u> 2-066	Initial Statement of Common Ground - Essex and Suffolk Water	1	Latest	2 June 2021	
10.2	REP	Initial Statement of Common Ground - East Suffolk	1	Latest	2 June 2021	
10.0	2-067	Internal Drainage Board				
40.4	REP	Initial Statement of Common Ground - Environment	1	Latest	2 June 2021	
<u>10.4</u> 10.5	2-068	Agency Initial Statement of Common Ground - Highways	1	Latest	2 June 2021	
	REP 2-069	England				
10.6	REP	Initial Statement of Common Ground - Historic England	1	Latest	2 June 2021	
10.7	<u>2-070</u> REP		1	Latest	2 June 2021	
	2-071	Initial Statement of Common Ground - Natural England				
10.8	REP	Initial Statement of Common Ground - National Grid	1	Latest	2 June 2021	
10.9		Transmissions Plc Initial Statement of Common Ground - Cadent Gas	1	Superseded	2 June 2021	
	<u>REP</u> 2-073	Limited				
10.10	REP	Initial Statement of Common Ground - Network Rail	1	Latest	2 June 2021	
	2-074			Latest	2 June 2021	

Building better energy together



## NOT PROTECTIVELY MARKED

	Master Document List - Submissions Made to the Planning Inspectorate						
Document No.	PINS Ref.	Document Title	Versio n	Status	Submission Date	Changes to Plans (where applicable)	
9.10.12	REP 2-076	Initial Statement of Common Ground - East Suffolk Council and Suffolk County Council	1	Latest	2 June 2021		
9.10.12 A	_	Initial Statement of Common Ground - East Suffolk Council and Suffolk County Council - Appendix 11A	1	Latest	24 June 2021		
9.10.13	REP 2-077	Initial Statement of Common Ground - Suffolk Fire and Rescue	1	Latest	2 June 2021		
9.10.14	REP	Initial Statement of Common Ground - Office for Nuclear Regulation	1	Latest	2 June 2021		
9.10.15	2-078 REP	Initial Statement of Common Ground - Ipswich and East Suffolk Clinical Commissioning Group	1	Latest	2 June 2021		
9.10.16	2-079 REP	Initial Statement of Common Ground - East of England Ambulance Trust	1	Latest	2 June 2021		
9.10.17	2-080 REP	Initial Statement of Common Ground - Suffolk Constabulary	1	Latest	2 June 2021		
9.10.18	2-081 REP	Initial Statement of Common Ground - Marine	1	Latest	2 June 2021		
9.10.19	2-082 REP	Management Organisation Initial Statement of Common Ground - Magnox Limited	1	Latest	2 June 2021		
9.10.20	2-083 REP	and Nuclear Decommissioning Authority Initial Statement of Common Ground - Suffolk Coast	1	Latest	2 June 2021		
9.10.21	2-084 REP 2-085	and Heaths AONB Partnership Initial Statement of Common Ground - Pro Corda Trust / Leiston Abbey	1	Superseded	2 June 2021		
9.10.21 (A)	2-005	Initial Statement of Common Ground - Pro Corda Trust / Leiston Abbey	2	Latest	24 June 2021		
9.10.22	REP	Initial Statement of Common Ground - Public Health England	1	Latest	2 June 2021		
9.10.23	2-086 REP 2-087	Initial Statement of Common Ground - Together Against	1	Latest	2 June 2021		
9.10.24	REP 2-088	Initial Statement of Common Ground - Royal Society for the Protection of Birds and Suffolk Wildlife Trust	1	Latest	2 June 2021		
9.10.25	REP 2-089	Initial Statement of Common Ground - National Trust	1	Latest	2 June 2021		
9.10.26	REP 2-090	Initial Statement of Common Ground - National Farmers Union	1	Latest	2 June 2021		
9.10.27	REP 2-091	Initial Statement of Common Ground - Minsmere Levels Stakeholder Group	1	Latest	2 June 2021		
9.10.28	REP 2-092	Initial Statement of Common Ground - East Anglia One North and Two	1	Latest	2 June 2021		
9.10.29	REP 2-093	Initial Statement of Common Ground - Stop Sizewell C	1	Latest	2 June 2021		
9.10.30	REP 2-094	Initial Statement of Common Ground - EDF Nuclear Generation Limited	1	Latest	2 June 2021		
9.10.31	REP 2-095	Initial Statement of Common Ground - English Heritage Trust	1	Latest	2 June 2021		
9.10.32	REP 2-096	Initial Statement of Common Ground - B1122 Action Group	1	Latest	2 June 2021		
9.10.33	REP 2-097	Initial Statement of Common Ground - Suffolk Coast Destination Management Organisation	1	Latest	2 June 2021		
9.10.34	REP 2-098	Initial Statement of Common Ground - Suffolk Coastal Friends of the Earth	1	Latest	2 June 2021		
9.10.35	REP 2-099	Initial Statement of Common Ground - Department for Transport	1	Latest	2 June 2021		
9.11	REP 2-100	Responses to the ExA's First Written Questions – Volume 1 – SZC Co. Responses	1	Latest	2 June 2021		
9.11	REP 2-101	Responses to the ExA's First Written Questions – Volume 2 – Figures Part 1 of 7	1	Latest	2 June 2021		
9.11	REP 2-102	Responses to the ExA's First Written Questions – Volume 2 – Figures Part 2 of 7	1	Latest	2 June 2021		
9.11	2-103	U	1	Latest	2 June 2021		
9.11	REP 2-104 REP	Responses to the ExA's First Written Questions – Volume 2 – Figures Part 4 of 7 Responses to the ExA's First Written Questions –	1	Latest	2 June 2021 2 June 2021		
9.11	2-105 REP	Volume 2 – Figures Part 5 of 7  Responses to the ExA's First Written Questions –	1	Latest	2 June 2021		
9.11	2-106 REP	Volume 2 – Figures Part 6 of 7  Responses to the ExA's First Written Questions –	1	Latest	2 June 2021		
	2-107	Volume 2 – Figures Part 7 of 7					



## NOT PROTECTIVELY MARKED

Master Document List - Submissions Made to the Planning Inspect						Change to Black (
Document No.	PINS Ref.	Document Title	Versio n	Status	Submission Date	Changes to Plans (where applicable)
9.11	REP 2-108	Responses to the ExA's First Written Questions – Volume 3 – Appendices Part 1 of 7	1	Latest	2 June 2021	
9.11	REP 2-109	Responses to the ExA's First Written Questions – Volume 3 – Appendices Part 2 of 7	1	Latest	2 June 2021	
9.11	REP 2-110	Responses to the ExA's First Written Questions – Volume 3 – Appendices Part 3 of 7	1	Latest	2 June 2021	
9.11	REP 2-111	Responses to the ExA's First Written Questions – Volume 3 – Appendices Part 4 of 7	1	Latest	2 June 2021	
9.11	REP 2-112	Responses to the ExA's First Written Questions – Volume 3 – Appendices Part 5 of 7	1	Latest	2 June 2021	
9.11	REP 2-113	Responses to the ExA's First Written Questions – Volume 3 – Appendices Part 6 of 7	1	Latest	2 June 2021	
9.11	<u>REP</u> 2-114	Responses to the ExA's First Written Questions – Volume 3 – Appendices Part 7 of 7	1	Latest	2 June 2021	
9.12	<u>REP</u> 2-115	Preliminary design and maintenance requirements for the Sizewell C Soft Coastal Defence Feature	1	Superseded	2 June 2021	
		Preliminary design and maintenance requirements for the Sizewell C Soft Coastal Defence Feature	2	<u>Latest</u>	24 June 2021	
9.12 (A)	REP	Sizewell C Coastal Defences Design Report	1	Latest	2 June 2021	
9.13 9.14	2-116 REP	National Policy Statement Tracker	1	Superseded	2 June 2021	
9.14 (A)	<u>2-117</u>	National Policy Statement Tracker	2	<u>Latest</u>	24 June 2021	
9.15	<u>REP</u> 2-118	Minsmere Monitoring and Management Plan	1	Latest	2 June 2021	
9.16	REP 2-119	Marsh Harrier Habitat Report	1	Latest	2 June 2021	
9.17	REP 2-120	Bat Roost Surveys in Trees (Main Development Site)	1	Latest	2 June 2021	
9.17(A)	-	Bat Roost Surveys in Trees (Main Development Site)	2	Latest	24 June 2021	
9.18	<u>REP</u> 2-121	Bat Roost Surveys in Trees (Associated Development Sites)	1	Latest	2 June 2021	
9.18	REP 2-122	Bat Roost Surveys in Trees (Associated Development Sites) Appendices A and B	1	Latest	2 June 2021	
9.19	REP 2-123	Bird Survey Report – Northern Park and Ride	1	Latest	2 June 2021	
9.19(A)	_	Bird Survey Report - Northern Park and Ride	2	<u>Latest</u>	24 June 2021	
9.20	REP 2-124	Bird Survey Report – Southern Park and Ride	1	Latest	2 June 2021	
9.20(A)	_	Bird Survey Report – Southern Park and Ride	2	<u>Latest</u>	24 June 2021	
9.21	REP 2-125	Bird Survey Report – Two Village Bypass	1	Latest	2 June 2021	
9.21(A)	_	Bird Survey Report – Two Village Bypass	2	Latest	24 June 2021	
9.22	REP 2-126	Bird Survey Report – Sizewell Link Road	1	Latest	2 June 2021	
9.22(A)	_	Bird Survey Report - Sizewell Link Road	2	<u>Latest</u>	24 June 2021	
9.23	REP 2-127	Bird Survey Report – Green Rail Route	1	Latest	2 June 2021	
9.23(A)	_	Bird Survey Report - Green Rail Route	2	<u>Latest</u>	24 June 2021	
9.24	REP 2-128	Bird Survey Report – Freight Management Facility	1	Latest	2 June 2021	
9.24(A)	-	Bird Survey Report - Freight Management Facility	2	<u>Latest</u>	24 June 2021	
9.25	<u>REP</u> 2-129	Written Summaries of Oral Submissions made at Open Floor Hearings 18-21 May 2021	1	Latest	2 June 2021	
9.26	REP 2-130	Written Summaries in Response to Oral Submissions made at Open Floor Hearings 18-21 May 2021	1	Latest	2 June 2021	
9.27	REP 2-131	Second Notification of Proposed Project Changes	1	Latest	2 June 2021	
0.28	-	Comments on Written Representations	1	Latest	24 June 2021	
9.28 A-B	_	Appendices to Comments on Written Representations – Appendices A-B	1	<u>Latest</u>	24 June 2021	
9.29	=	Comments on Councils' Local Impact Report	1	<u>Latest</u>	24 June 2021	
9.29 15A-B	=	Appendices to Comments on Councils' Local Impact Report Appendices 15A-B	1	<u>Latest</u>	24 June 2021	
9.30	=	Comments on Reposnes Reponses to ExA's First Written Questions (ExQ1)	1	<u>Latest</u>	24 June 2021	
9.30 6A- 26A	=	Comments on Reponses to ExA's First Written Questions (ExQ1) Appendices	1	Latest	24 June 2021	

Building better energy together



## NOT PROTECTIVELY MARKED

	Master Document List - Submissions Made to the Planning Inspectorate							
Document No.	PINS Ref.	Document Title	Versio	Status	Submission Date	Changes to Plans (where applicable)		
	Ξ	Storm Erosion Modelling of the Sizewell C Soft Coastal	1	Latest	24 June 2021			
<u>9.31</u>		Defence Feature using XBeach-2D and XBeach-G						
9.32	Ξ	Second Relevant Representations Report	1	<u>Latest</u>	24 June 2021			
	=	Comments on responses to EIA Publicity, including	1	Latest	24 June 2021			
9.33		copies of responses (HSF redacted)						
9.34	=	Fen Meadow Plan Report 1 - Baseline Report	1	Latest	24 June 2021			
<del></del> 9.35	=	Marsh Harrier Compensatory Habitat Report	1	Latest	24 June 2021			
<u></u>	-	Written Summaries of Oral Statements at the	1	Latest	24 June 2021			
9.36	_	Accompanied Site Inspections (June 2021)	_					
	=	Written Summaries of Oral Statements at the Hinkley	1	Latest	24 June 2021			
9.37	_	Point C Accompanied Site Inspection (June 2021)	_					
9.38	-	Technical Note on Indicative Lighting Modelling	1	Latest	24 June 2021			
Correspond	lonco	Technical Note of Maleutive Eighting Moderning						
Jorrespond	lence	Additional Submission accepted at the discretion of the	1	Latest	06 October			
	AS-	Examining Authority - Notification of Proposed Changes		Latoot	00 00.000.			
	004	- Cover Letter						
		Additional Submission accepted at the discretion of the	1	Latest	16 November 2	2020		
	<u>AS-</u>	Examining Authority - Notification of Proposed Project						
	005	Changes Report  Additional submission in response to the ExA's	1	Latest	16 November 2	2020		
	AS-	Procedural Decision dated 23 October 2020 [PD-005]	'	Latest	To November 2	2020		
	006	accepted at the discretion of the ExA - Cover Letter						
		Additional submission in response to the ExA's	1	Latest	8 December 20	020		
	AS-	Procedural Decision dated 24 November 2020 [PD-008]						
	031	accepted at the discretion of the ExA – Cover Letter	4	1 -44	0. 1	4		
	AS-	Additional submission in response to the ExA's Procedural Decision dated 22 December 2020 [PD-009]	1	Latest	8 January 202	1		
	049	accepted at the discretion of the ExA - Cover Letter						
		Additional Submission in relation to the Applicant's	1	Latest	12 January 20	21		
	AS-	request for changes to the application and Additional						
	<u>105</u>	Information – Cover Letter			0.1.5.1			
	AS-	Additional submission in response to the ExA's Procedural Decision dated 22 January 2020 [PD-010]	1	Latest	04 February 20	J21		
	282	accepted at the discretion of the ExA - Cover Letter						
	202	Procedural Deadline A submission - response to the	1	Latest	10 March 2021			
	PDA-	ExA's Procedural Decision dated 25 February 2021 [PD-						
•	001	012] accepted at the discretion of the ExA - Cover Letter						
	DDD	Procedural Deadline B submission - response to the	1	Latest	7 April 2021			
	PDB- 001	ExA's Procedural Decision dated 25 February 2021 [PD-012] accepted at the discretion of the ExA - Cover Letter						
•	REP	1 0 12] accepted at the discretion of the EXA - Cover Letter	1	Latest	12 May 2021			
	1-001	Deadline 1 submission – Cover letter			12 1114 2021			
	REP		1	Latest	2 June 2021			
	<u>2-001</u>	Deadline 2 submission – Cover letter						
	_	Deadline 3 submission – Cover letter	1	<u>Latest</u>	24 June 2021			